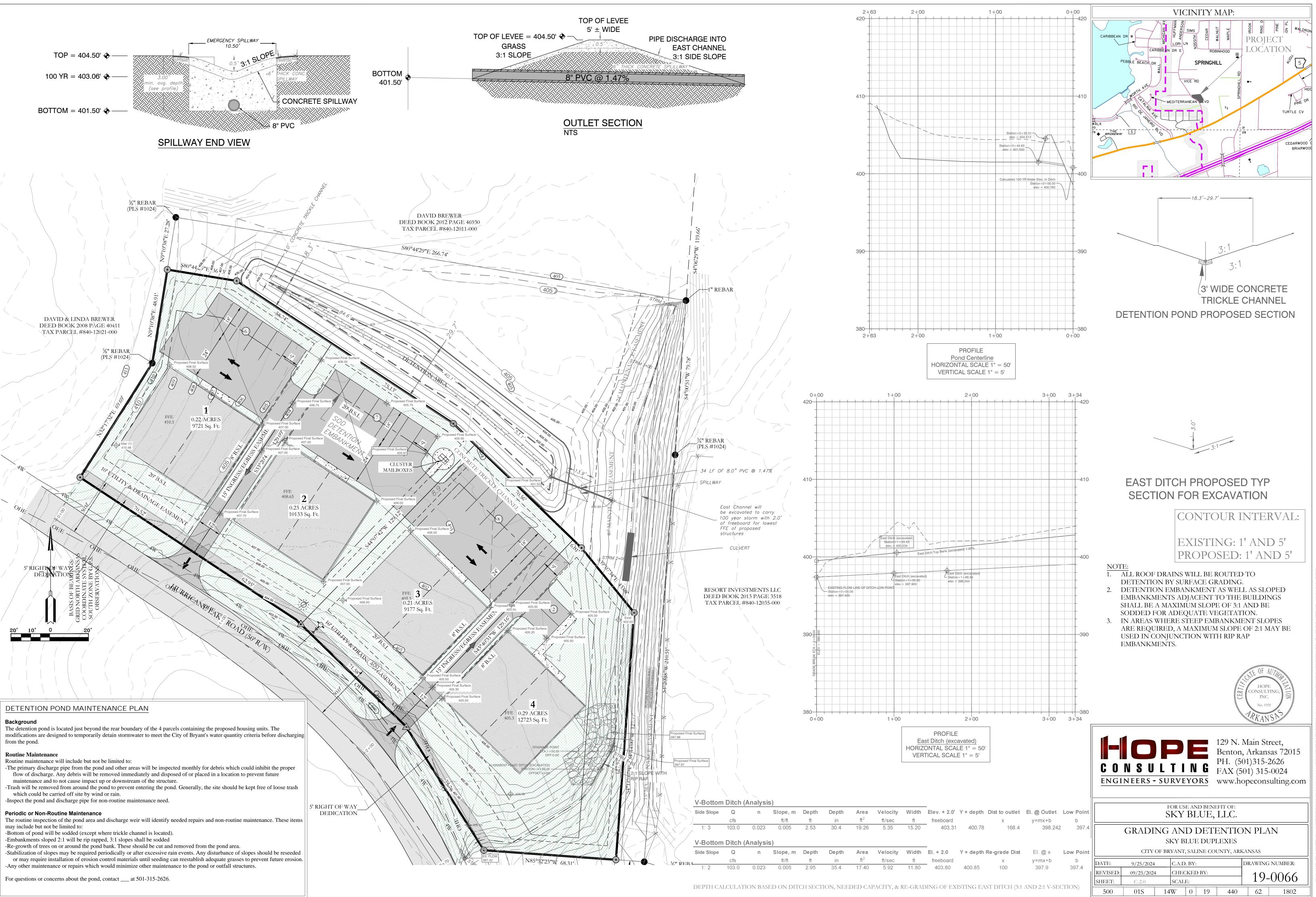
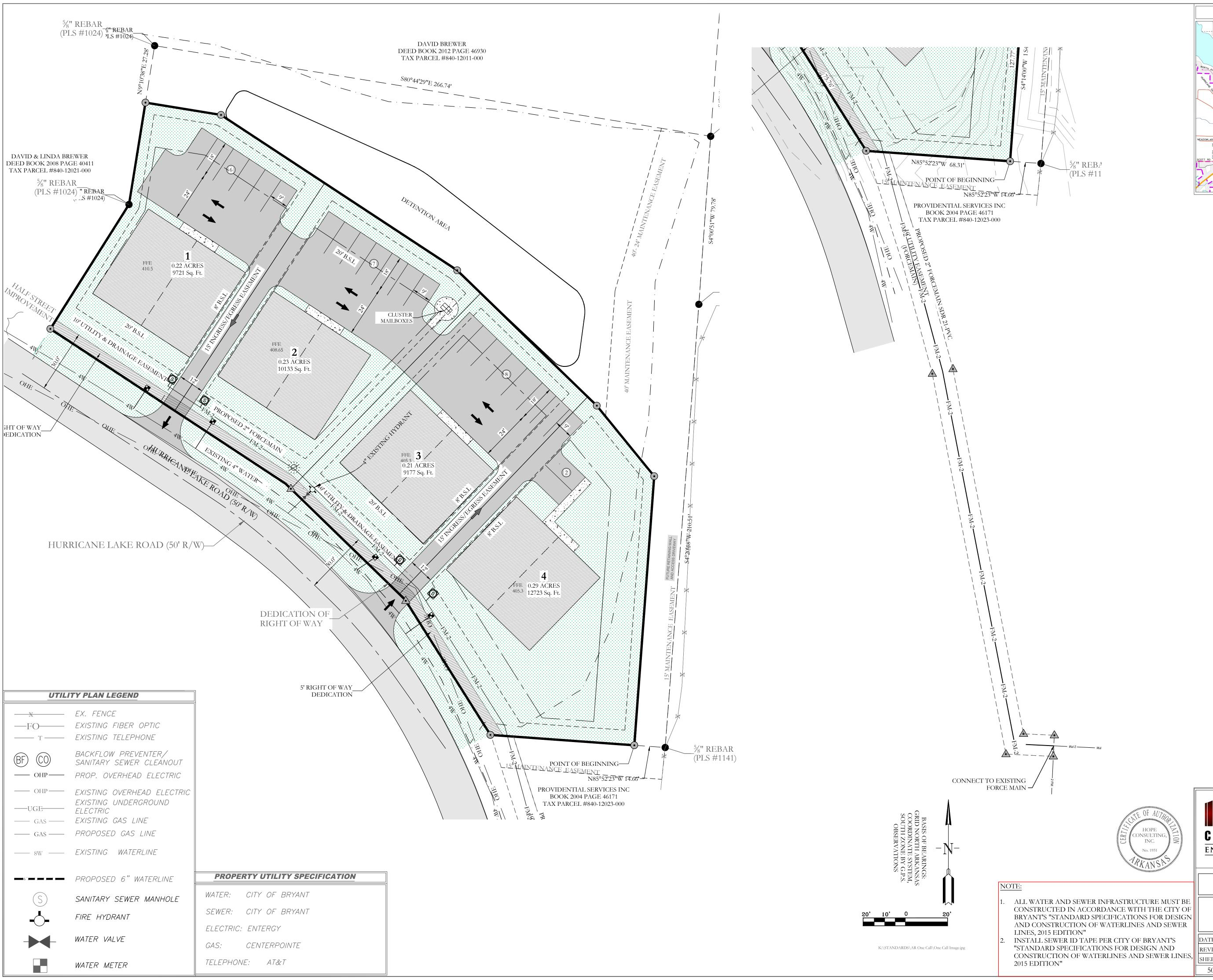
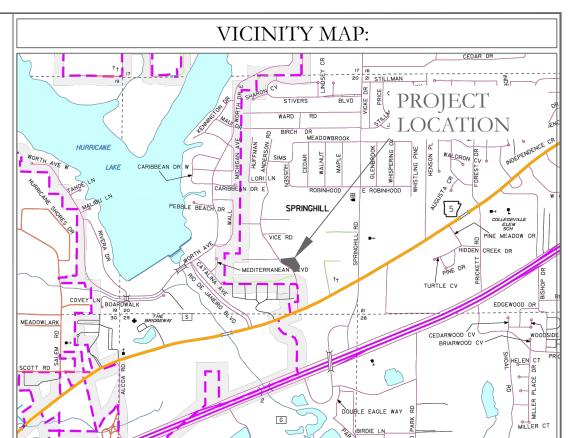


| | CERTIFICATIONS: | | | | |
|---|--|--|--|--|--|
| | OWNER: DEVELOPER: Name: SKY BLUE, LLC Address: 3621 INDEPEDENCE DRIVE Address: 3621 INDEPEDENCE DRIVE | | | | |
| | BRYANT, AR 72022 BRYANT, AR 72022 CERTIFICATE OF OWNER: We, the undersigned, owners of the real estate shown and described herein do hereby certify that we hav caused to be laid off, platted and subdivided, and to hereby lay off, plat and subdivide said real estate in accordance with the plat. | | | | |
| | Date of Execution Name: Source of Tile: D.R. BOOK 2015 PAGE 7766 | | | | |
| ILL BE ATTACHED TO THE BUILDING ON THE REAR SIDE. ICE WILL BE INSTALLED. | CERTIFICATE OF PROPERTY OWNERSHIP: I,, hereby certify that the deed records in the office of Circuit Clerk and Ex-Officio recorder of Saline County, Arkansas, reflect that is the record title owner of real property more particularly described herein on plat. | | | | |
| | Dated: Certified Title Insurance Agent or Abstractor | | | | |
| DESCRIPTION: SOUTHWEST QUARTER OF THE SOUTHEAST QUARTER (SW ¼ ION 20, TOWNSHIP 01 SOUTH, RANGE 14 WEST, SALINE ANSAS; MORE PARTICULARLY DESCRIBED AS COMMENCING HEAST CORNER OF SAID SW ¼ SE ¼ OF SECTION 20; THENCE DISTANCE OF 119.66 FEET ; THENCE S04°00'51"W, A DISTANCE THENCE S04°20'48"W, A DISTANCE OF 210.51 FEET; THENCE DISTANCE OF 14.66 FEET TO THE POINT OF BEGINNING; | CERTIFICATE OF PRELIMINARY SURVEYING ACCURACY: I, William Corbitt R. Shoffner, hereby certify that this proposed prelminary plat correctly represents a survey completed by me or under my supervision on, 20; that the boundary lines show hereon correspond with the description in the deeds cited in the above Source of Title; and that all monuments which were found or placed on the property are correctly described and located. | | | | |
| 52'23"W, A DISTANCE OF 68.31 FEET TO A POINT ON THE EAST Y LINE OF HURRICANE LAKE ROAD; THENCE ALONG SAID F WAY LINE OF HURRICANE LAKE ROAD THE FOLLOWING | Date of Execution William Corbitt R. Shoffner Registered Professional Land Surveyor No. 1664 Arkansas | | | | |
| DISTANCE OF 75.76 FEET; THENCE DISTANCE OF 78.70 FEET; THENCE DISTANCE OF 133.47 FEET; THENCE LEAVING SAID RIGHT 7'32"E, A DISTANCE OF 64.69 FEET; THENCE N09°10'38"E, A 48.91 FEET; THENCE S80°44'29"E, A DISTANCE OF 36.23 FEET; 9'13"E, A DISTANCE OF 133.87 FEET; THENCE S45°52'18"E, A 92.11 FEET; THENCE S39°07'34"E, A DISTANCE OF 43.08 FEET; 4'00"W A DISTANCE OF 127.77TO THE POINT OF BEGINNING. 41,754 SQUARE FEET, OR 0.96 ACRES, MORE OR LESS. | CERTIFICATE OF PRELIMINARY ENGINEERING ACCURACY: I, Kazi Islam, hereby certify that this plat correctly represents a plan made by me, and that the engineering requirements of the City of Bryant Subdivision Rules and Regulations have been complied with. | | | | |
| | Date of Execution Kazi Islam Registered Professional Engineer, No. 20876 Arkansas | | | | |
| | CERTIFICATE OF PRELIMINARY PLAT APPROVAL: Pursuant to the City of Bryant Subdivision Rules and Regulations, and all of the conditions of approval having been completed, this document is hereby accepted. This certificate is hereby executed under the authority of said rules and regulations. | | | | |
| | Date of Execution NAME, CHAIRMAN BRYANT PLANNING COMMISSION | | | | |
| D DESCRIPTION: SOUTHWEST QUARTER OF THE SOUTHEAST QUARTER (SW ¼ ION 20, TOWNSHIP 01 SOUTH, RANGE 14 WEST, SALINE ANSAS; MORE PARTICULARLY DESCRIBED AS COMMENCING HEAST CORNER OF SAID SW ¼ SE ¼ OF SECTION 20; THENCE DISTANCE OF 119.66 FEET ; THENCE S04°00'51"W, A DISTANCE THENCE S04°20'48"W, A DISTANCE OF 210.51 FEET; THENCE DISTANCE OF 14.66 FEET TO THE <u>POINT OF BEGINNING</u> ; 52'23"W, A DISTANCE OF 68.31 FEET TO A POINT ON THE EAST Y LINE OF HURRICANE LAKE ROAD; THENCE ALONG SAID F WAY LINE OF HURRICANE LAKE ROAD THE FOLLOWING DISTANCE OF 75.76 FEET; THENCE DISTANCE OF 78.70 FEET; THENCE DISTANCE OF 78.70 FEET; THENCE DISTANCE OF 133.47 FEET; THENCE LEAVING SAID RIGHT | By affixing my seal and signature, I Kazi Islam PE No, 20876, hereby certify that this drawing correctly depicts a survey compiled under my supervision. | | | | |
| 7'32"E, A DISTANCE OF 64.69 FEET; THENCE N09°10'38"E, A 48.91 FEET; THENCE S80°44'29"E, A DISTANCE OF 36.23 FEET; 9'13"E, A DISTANCE OF 133.87 FEET; THENCE S45°52'18"E, A 92.11 FEET; THENCE S39°07'34"E, A DISTANCE OF 43.08 FEET; 4'00"W A DISTANCE OF 127.77TO THE POINT OF BEGINNING. | search. No portion of the property described hereon lies within the 100 year floodplain, according to the Federal Insurance Rate Map, panel # <u>05125C0360E</u> , Dated: <u>06/05/2020</u> . | | | | |
| 41,754 SQUARE FEET, OR 0.96 ACRES, MORE OR LESS. BE UTILIZED AS DRAINAGE AND UTILITY EASEMENTS BY THE PROPERTY OWNERS ASSOCIATION. HALL BE CONSTRUCTED IN THE DRAINAGE EASEMENT DITCHES ARE CONSTRUCTED. | PROPERTY SPECIFICATIONS: OWNER: SKY BLUE, LLC 3261 INDEPEDENCE DRIVE AVERAGE LOT SIZE: 0.19 ACRES (38,437 SQ. FT.) MINIMUM LOT SIZE: (7,200SQ. FT) NUMBER OF LOTS: 4 SOURCE OF WATER: WATER USERS SUBDIVIDER 3621 INDEPEDENCE DRIVE BRYANT, AR 72022 SOURCE OF WATER: WATER USERS SOURCE OF SEWER: CITY OF BRYANT SOURCE OF SEWER: CITY OF BRYANT SOURCE OF SEWER: SOURCE OF SEWER: BRYANT, AR 72022 BUILDING SETBACKS: FRONT-20' OR AS SHOWN REAR-20' OR AS SHOWN NAME OF SUBDIVISION: SKY BLUE DUPLEXES INSTRUMENT # 2015-7766 UTILITY & DRAINAGE EASEMENTS: ZONING: R-X SIDE - 5' OR AS SHOWN | | | | |
| VICINITY MAP | | | | | |
| SPRINGHIL PROJECT LOCATION | Image: Non-Structure 129 N. Main Street, Benton, Arkansas 72015 Benton, Arkansas 72015 K:\STANDARDS\Hope Logo\HOPE-dwg.png PH. (501)315-2626 FAX (501) 315-0024 www.hopeconsulting.com | | | | |
| | FOR USE AND BENEFIT OF: SKY BLUE, LLC | | | | |
| | PRELIMINARY PLAT SKY BLUE DUPLEXES A SUBDIVISION IN THE CITY OF BRYANT, SALINE COUNTY, ARKANSAS DATE: 09/16/2024 C.A.D. BY: B.JOHNSON DRAWING NUMBER: | | | | |
| | DATE: 09/16/2024 C.A.D. BY: B.JOHNSON DRAWING NUMBER: REVISED: CHECKED BY: 19-0066 SHEET: C-1.0 SCALE: 1"=20' 500 01S 14W 0 20 230 62 1807 | | | | |









| FOR USE AND BENEFIT OF: SKY BLUE, LLC. | | | | | | | | |
|---|--------------|----|-----------------|------|-------|----|------|--|
| UTILITY PLAN sky blue duplexes | | | | | | | | |
| CITY OF BRYANT, SALINE COUNTY, ARKANSAS | | | | | | | | |
| 'Е: 06/26/2024 С.А.D. ВҮ: | | | DRAWING NUMBER: | | | | | |
| ISED: 09/25/2024 CHECKED BY: | | | 10 | 0066 | | | | |
| EET: | C-3.0 SCALE: | | | 19- | -0066 | | | |
| 500 | 01S | 14 | W 0 | 27 | 430 | 62 | 1807 | |