

## **Bryant Planning Commission Meeting**

Boswell Municipal Complex - City Hall Court Room

210 SW 3rd Street

YouTube: https://www.youtube.com/c/bryantarkansas

Date: April 10, 2023 - Time: 6:00 PM

## **Call to Order**

## **Approval of Minutes**

1. Bryant Planning Commission Meeting Minutes 3/13/2023 • 2023-03-13 Planning Commission Meeting Minutes..pdf

## Announcements

## **Director's Report**

## **DRC Report**

## 2. Butler Center - 1109 N Reynolds

GarNat Engineering - Requesting the Following:

1. Approval of Variance on Side setback and Rear Setback - NO RECOMMENDATION, CONTINGENT UPON REZONING AND SITE PLAN APPROVALS

2. Approval for Rezoning from R-E to C-2 - NO RECOMMENDATION

3. Site Plan Approval - RECOMMENDED APPROVAL, CONTINGENT UPON VARIANCE AND REZONING APPROVAL

## 3. Elite Volleyballl Academy - Henry Ave and Christy Ln

GarNat Engineering - Requesting the Following: 1. Approval of Variance on Rear Setback from 75' to 25' - NO RECOMMENDATION, CONTINGENT UPON REZONING AND SITE PLAN APPROVALS

2. Approval for Rezoning from R-2 to C-2 - NO RECOMMENDATION

3. Site Plan Approval - RECOMMENDED APPROVAL, CONTINGENT UPON VARIANCE AND REZONING APPROVAL

## 4. 3113 Whispering Oak - Conditional Use Permit

Kelley Tucker - Requesting Approval for CUP for a duplex - RECOMMENDED APPROVAL

## 5. Pikewood Subdivision Lots 89r & 90r - Conditional Use Permits

GarNat Engineering - Requesting Approval for Two Conditional Use Permits for Duplexes - RECOMMENDED APPROVAL

## 6. 25300 I-30 N - Conditional Use Permit

Hope Consulting - Requesting Approval for Conditional Use Permit for Self-Storage Facility - NO RECOMMENDATION

## 7. Home 2 Outparcel - Replat - The Sullivan Place Subdivision Lots 4 & 1

Charlie Best - Requesting Approval for Replat - RECOMMENDED APPROVAL

### 8. Springhill Grocery - 2725 Springhill Road - Commercial Plat

Ali Hamza - Requesting Plat Approval - RECOMMENDED APPROVAL

### 9. Wendy's - 2206 N Reynolds - Sign Permit

- Action Signs Requesting Sign Permit Approval STAFF APPROVED
- <u>0677-APP-01.pdf</u>

## 10. Alliance Technical Group - 219 Brown Ln - Sign Permit

Aero Signs - Requesting Sign Permit Approval - STAFF APPROVED

• <u>0678-PLN-01.pdf</u>

## 11. Elysian Event - 2102 Brandon Rd - Sign Permit

Arkansas Sign and Neon - Requesting Sign Permit Approval - STAFF APPROVED

• <u>0696-APP-01.pdf</u>

### 12. Auto Glass Now - 1814 N Reynolds Road - Sign Permit

Action Signs - Requesting Sign Permit Approval - STAFF APPROVED

• <u>0697-APP-01.pdf</u>

## 13. 507 Boone Road - New Office Addition

Jeremy McMillian - Requesting Approval for New Addition to Office Building - APPROVED, Contingent upon Stormwater In-lieuof fee being paid

• <u>0698-APP-01.pdf</u>

### 14. Bryant Schools - Business Office Additions - 603 School Drive

Terry Harper - Requesting Approval for Addition to Business Office Building - APPROVED, CONTINGENT UPON STORMWATER IN-LIEU-OF FEE BEING PAID AND FIXING OF CROSSWALK RAMPS AT BOSWELL RD INTERSECTION.

Bryant Schools - Business Office New Addition.pdf

## **Public Hearing**

### 15. Butler Center - 1109 N Reynolds - Rezone from R-E to C-2

GarNat Engineering - Requesting Approval for Rezoning from R-E to C-2

- <u>0686-GRR-01.pdf</u>
- <u>0686-SignPicture.pdf</u>
- <u>0686-PNO-01.pdf</u>
- <u>0686-LTR-01.pdf</u>
- <u>0686-SRV-01.pdf</u>
- <u>0686-AFF-01.pdf</u>

## 16. Elite Volleyballl Academy - Henry Ave and Christy Ln - Rezone from R-2 to C-2

GarNat Engineering - Requesting Approval for Rezoning from R-2 to C-2

- 0694-GRR-02.pdf
- <u>0694-GRR-01.pdf</u>
- <u>0694-LST-01.PDF</u>
- <u>0694-SignPicture.pdf</u>
- <u>0694-LTR-01.pdf</u>
- <u>0694-PLT-01.pdf</u>

## 17. 3113 Whispering Oak - Conditional Use Permit

Kelley Tucker - Requesting Approval for CUP for a duplex

• <u>0672-NOT-01.pdf</u>

• <u>0672-APP-01.pdf</u>

### 18. Pikewood Subdivision Lots 89r & 90r - Conditional Use Permits

GarNat Engineering - Requesting Approval for Two Conditional Use Permits for Duplexes

- <u>0663-PUB-01.pdf</u>
- <u>0663-AFD-01.pdf</u>
- <u>0663-PLT-01.pdf</u>
- <u>0663-NOT-01.pdf</u>
- <u>0663-LTR-01.pdf</u>

## 19. 25300 I-30 N - Conditional Use Permit

Hope Consulting - Requesting Approval for Condtional Use Permit for Self-Storage Facility

- <u>0687-PLN-02.pdf</u>
- <u>0687-APP-02.pdf</u>
- <u>0687-APP-01.pdf</u>

## **Old Business**

## **New Business**

## 20. Home 2 Outparcel - Replat - The Sullivan Place Subdivision Lots 4 & 1

Charlie Best - Requesting Approval for Replat

• <u>0699-RPLT-01.pdf</u>

## 21. Butler Center - 1109 N Reynolds Road - Site Plan

GarNat Engineering - Requesting Site Plan Approval

- <u>0685-ELV-01.pdf</u>
- <u>0685-PLN-03.pdf</u>
- <u>0685-SWB-01.pdf</u>
- <u>0685-MTP-01.pdf</u>
- <u>0685-SWP-01.pdf</u>
- <u>0685-SMP-01.pdf</u>
- <u>0685-LTR-02.pdf</u>
- <u>0685-LTR-01.pdf</u>
- <u>0685-AFF-01.pdf</u>

## 22. Elite Volleyball Academy - Henry Ave and Christy Ln - Site Plan

GarNat Engineering - Requesting Site Plan Approval

- <u>0693-LND-02.pdf</u>
- <u>0693-LND-01.pdf</u>
- 0693-PLN-03.pdf
- <u>0693-SMP-01.pdf</u>
- <u>0693-SWP-01.pdf</u>
- <u>0693-PLT-01.pdf</u>
- <u>0693-LTR-01.pdf</u>

## 23. Springhill Grocery - 2725 Springhill Road - Commercial Plat

Ali Hamza - Requesting Plat Approval

• <u>0631-PLT-02.pdf</u>

## Adjournments



## Bryant Planning Commission Meeting Minutes

Monday, March 13th, 2023 Boswell Municipal Complex – City Hall Courtroom 6:00 PM

## Agenda

## **CALL TO ORDER**

- Chairman Rick Johnson calls the meeting to order.
- Commissioners Present: Johnson, Penfield, Statton, Hooten, Edwards, Arey, Burgess, Erwin
- Commissioners Absent: None

## ANNOUNCEMENTS

Birch Street Replat removed from the agenda by applicant, Pikewood subdivision CUP Pulled from agenda due to not meeting public hearing requirements.

## **DIRECTOR'S REPORT**

No Report

## **APPROVAL OF MINUTES**

## 1. Planning Commission Meeting Minutes 02/13/2023

Motion to Approve Minutes made by Commissioner Statton, Seconded by Commissioner Penfield. Voice Vote, 8 Yays, 0 nays. None Absent.

Vice-chairman Burgess read the DRC Report.

## **DRC REPORT**

## 2. Shady Pine Plaza - 2228 Shady Pine Ln

Richardson Engineering - Requesting Approval for Variance on rear and side setbacks, and Recommendation for Approval of Site Plan. - NO RECOMMENDATION ON VARIANCES, RECOMMENDED APPROVAL OF SITE PLAN

## 3. Pikewood Subdivision - Lots 89R & 90R - CUP For Duplexes

GarNat Engineering - Requesting Approval for Conditional Use Permits to Build Duplexes - RECOMMENDED APPROVAL

## 4. Birch Street Replat - Lots 10-14 of Sherwood Forest Subdivision

Hope Consulting - Requesting Approval for Replat - RECOMMENDED APPROVAL, Contingent upon Easement being added to plat

## 5. Creekside Addition Phase 1 - Lots 83, 84, & Tract C Replat

GarNat Engineering - Requesting Approval for Replat - RECOMMENDED APPROVAL

## 6. Marketplace East Subdivision Ph. 1 - Preliminary Plat

GarNat Engineering - Requesting Preliminary Plat Approval and Approval on Modification from Master Transportation Plan. - RECOMMENDED APPROVAL, Contingent upon remaining items being met.

## 7. Diamond Estates Subdivision - Modification from Subdivision Code

GarNat Engineering - Requesting Approval For Modification from Subdivision Code on Sidewalk Requirement for Portion of Street. - NO RECOMMENDATION

## 8. Indian Springs Baptist Church - 23581 I-30 - Sign Permit

Ace Sign Company - Requesting Sign Permit Approval - APPROVED

## 9. Wendy's - 2206 N Reynolds - Remodel

LiveCo Construction - Requesting Approval for Remodel - APPROVED, Contingent upon Dumpster Enclosure being built.

## 10. Athletico - 3231 Main Street Ste. 3 - Sign Permit

Pinnacle Signs - Requesting Sign Permit Approval - STAFF APPROVED

## 11. Bryant Schools Admin Building 1511 N Reynolds Road - Parking Lot Addition

Minton Engineering - Requesting Site Plan Approval - APPROVED, Contingent upon remaining items being addressed

## 12. Scooter's Coffee - 1816 N Reynolds Road - Sign Permit

Shawn LaMontia - Requesting Approval of Signage - APPROVED

## 13. Aria Oil C-Store - Hwy 5 And Lowery Ln

Hope Consulting - Requesting Site Plan Approval - APPROVED, Contingent upon remaining items being met.

## 14. Summerwood Sports Gym - 4800 Dallas Dr - Sign Permit

Arkansas Sign And Neon - Requesting Sign Permit Approval - STAFF APPROVED

## 15. Hibbett Sports - 7319 Alcoa Road - Sign Permit

Lumatech - Requesting Sign Permit Approval - STAFF APPROVED

## **PUBLIC HEARING**

## 16. Pikewood Subdivision - Lots 89R & 90R - CUP for Duplexes

GarNat Engineering - Requesting Approval for Conditional Use Permits to Build Duplexes Item pulled from agenda for not meeting Public Hearing requirements.

## **NEW BUSINESS**

17. Shady Pine Plaza - 2228 Shady Pine Ln

Richardson Engineering - Requesting Site Plan Approval

*After brief discussion on the item, Chairman Johnson Called for a roll call vote to approve. 8 yays, 0 nays, None absent.* 

18. Birch Street Replat - Lots 10-14 of Sherwood Forest Subdivision

Hope Consulting - Requesting Approval for Replat

*Item pulled from agenda by request of applicant.* 

19. Creekside Addition Phase 1 - Lots 83, 84, Tract C - Replat

GarNat Engineering - Requesting Approval for Replat

*After brief discussion on the item, Chairman Johnson Called for a roll call vote to approve. 8 yays, 0 nays, None Absent.* 

## 20. Marketplace East Subdivision Phase 1 - Preliminary Plat

GarNat Engineering - Requesting Preliminary Plat Approval and Approval on Modification from Master Transportation Plan

*After brief discussion on the item, Chairman Johnson Called for a roll call vote to approve. 7 yays, 0 nays, None Absent. Commissioner Penfield Abstained from the Vote.* 

## 21. Diamond Estates Subdivision - Modification from Subdivision Code

GarNat Engineering - Requesting Approval For Modification from Subdivision Code on Sidewalk Requirement for Portion of Street and cul-de-sac length After brief discussion on the item, Chairman Johnson Called for a roll call vote to approve the Modification on the sidewalk. 8 yays, 0 nays, None Absent. He then called for a vote on the modification for length of cul-de-sac. 7 yays, 1 nay, None Absent. Both requests pass.

*Commissioner Penfield made a motion to add the Diamond Estates Subdivison Preliminary Plat to the Agenda. Seconded by Commissioner Arey. Voice Vote, 8 yays, 0 Nays.* 

**22. Diamond Estates Subdivision** - Preliminary Plat GarNat Engineering - Requesting Preliminary Plat Approval

*After a brief discussion, Chairman Johnson Called for a roll call vote to approve. 8 yays, 0 nays, None Absent.* 

ADJOURNMENT

Motion to Adjourn made by Commissioner Burgess, Seconded by Commissioner Penfield. Voice Vote, 8 Yays, 0 nays. None Absent.

Chairman, Rick Johnson	Date
Secretary, Tracy Picanco	Date



**City of Bryant, Arkansas** Community Development 210 SW 3<sup>rd</sup> Street Bryant, AR 72022 501-943-0943

## SIGN PERMIT APPLICATION

Applicants are advised to read the Sign Ordinance prior to completing and signing this form. The Sign Ordinance is available at <a href="http://www.cityofbryant.com">www.cityofbryant.com</a> under the Planning and Community Development tab.

Date: 2.17.2023

Sign Co. or Sign Owner

Name Action Signs

Address 2700 John Harden Dr

City, State, Zip Jacksonville, AR 72076

Phone 501.457.7391

Email Address tim@actionsignandneon.com

Note: Electrical Permits may be Required, Please contact the Community Development Office for more information.

## **Property Owner**

Name Wendy's

Address 2206 N Reynolds Road

City, State, Zip <u>Bryant, AR 72022</u>

Phone 501.229.9361

Email Address nsimpson@livecoteam.com

## **GENERAL INFORMATION**

Name of Business Wendy's

Address/Location of sign 2206 N Reynolds Road Bryant, AR 72022

Zoning Classification\_\_\_\_\_

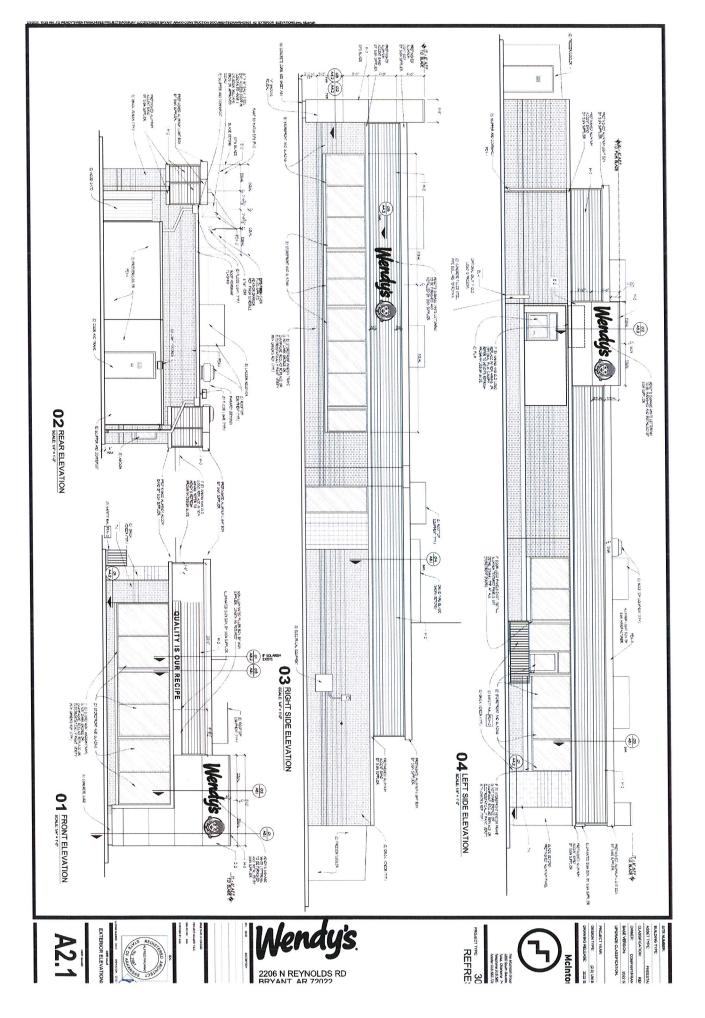
**Please use following page to provide details on the signs requesting approval.** Along with information provided on this application, a **Site Plan showing placement of sign(s) and any existing sign(s) on the property is <u>required</u> to be submitted. <b>Renderings of the sign(s) showing the correct dimensions is also** <u>required</u> to be submitted with the application. A thirty-five dollar (\$35) per sign payment will be collected at the time of permit issuance. According to the Sign Ordinance a fee for and sign variance or special sign permit request shall be one hundred dollars (\$100). Additional documentation may be required by Sign Administrator.

## **READ CAREFULLY BEFORE SIGNING**

I \_\_\_\_\_\_\_\_, do hereby certify that all information contained within this application is true and correct. I fully understand that the terms of the Sign Ordinance supersede the Sign Administrator's approval and that all signs must fully comply with all terms of the Sign Ordinance regardless of approval. I further certify that the proposed sign is authorized by the owner of the property and that I am authorized by the property owner to make this application. I understand that no sign may be placed in public right of way. I understand that I must comply with all Building and Electrical Codes and that it is my responsibility to obtain all necessary permits.

# Use table below to enter information regarding each sign for approval. Please use each letter to reference each sign rendering.

SIGN	<b>Type</b> (Façade, Pole, Monument, other)	Dimensions (Height, Length, Width)	Sqft (Measured in whole as rectangle)		of Sign om lot surface)	Column for Admin Certifying Approval
				Top of Sign	Bottom of Sign	
A	Wall Sign (Left)	3'x11'	33'	16'	13	
В	Wall Sign (Right)	3'x11'	33'	13.5'	10.5'	
C	Wall Sign (Front)	3'x11'	33'	17'	14'	
E	Wall Sign (Front)	9"x12'	9'	11'	10'	
F	Pole Sign Faces	16'x19'	304'			
G	Readerboard Pole Faces	5'x9'	45'			



Folder Name L:\Service and Install\PICTURES\WENDYS - BRYANT\2.17.23

File Name

2206 N reynolds rd bryant AR 72022 quote 2.2.23.fs



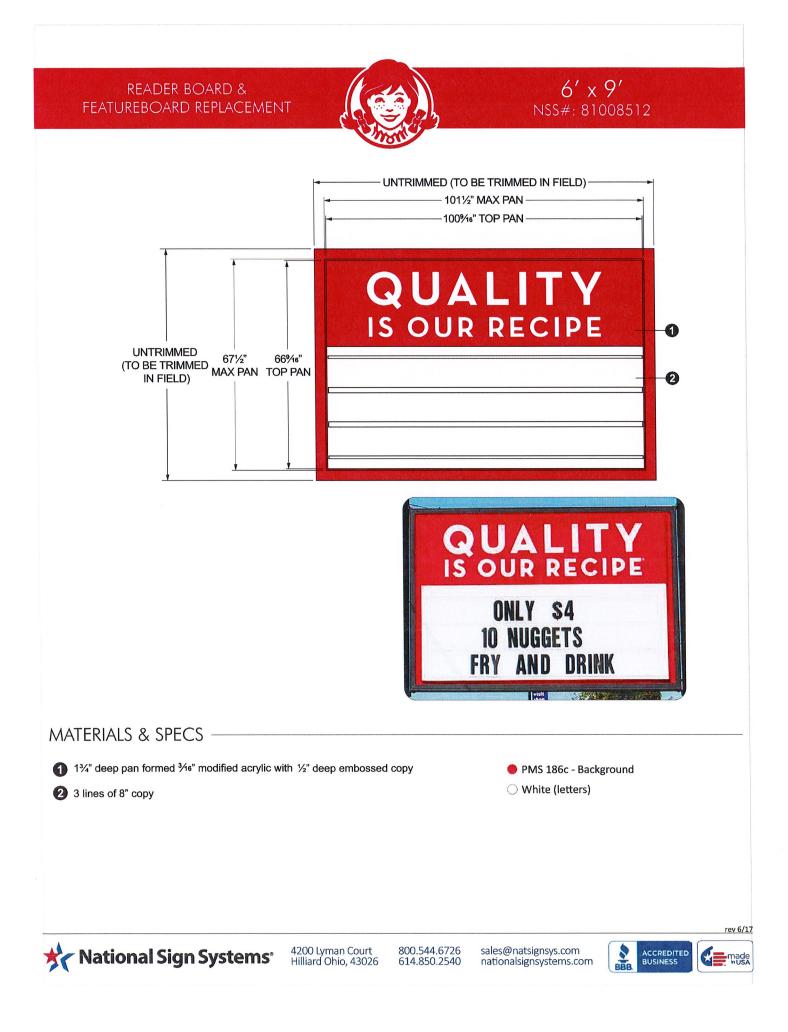
Description

ARTWORK IS PROPERTY OF ACTION SIGN & NEON AND SHALL NOT BE DUPLICATED OR COPIED IN ANY MANNER. Ph 501-457-7391 ARTWORK APPROVAL MUST BE MADE IN WRITING. P. O. Box 188 Jacksonville, AR 72076 Ph/Text 501-712-0012 Fax 501-457-7393 THIS CAN BE DONE BY A SIMPLE EMAIL, TEXT, OR FAX SIGNS WITH DIRECTION 2700 John Harden Dr. WITH THE APPROVED ARTWORK ATTACHED. Jacksonville, AR 72076 **PRODUCTION WILL NOT START OTHERWISE.** Name Customer Design Time Pricing Design time is at a rate of \$60 per hour, in 15 Design Time minute increments. Your first 15 minutes is FREE. Email Date 2/17/2023 Minutes

COLORS SHOWN ARE FOR REFERENCE ONLY. COLORS MAY VARY.

Designer

**Job Number** 







City of Bryant, Arkansas Community Development 210 SW 3<sup>rd</sup> Street Bryant, AR 72022 501-943-0943

Cleonard C coy of bryant. com

Note: Electrical Permits may be

Required, Please contact the Community Development Office

## SIGN PERMIT APPLICATION

Applicants are advised to read the Sign Ordinance prior to completing and signing this form. The Sign Ordinance is available at <u>www.cityofbryant.com</u> under the Planning and Community Development tab.

Date: 2/15/23

5

E

G


	for more information.
ign Co. or Sign Owner	Property Owner
Name A-evo Signs LLC	Name PECAN TREE CO.
address 3308 PIKE AVE	Address Z19 Brown LANE
ity, State, Zip NLR, AR 72118	City State Zin Brught, AR 12022
hans 501-246-4952	Phone 501 607.3188/ 501.041. 1011
mail Address Sales@arro-signs.co	mEmail Addres. Judy C. Medela enterprises . biz
ENERAL INFORMATION	was Gran

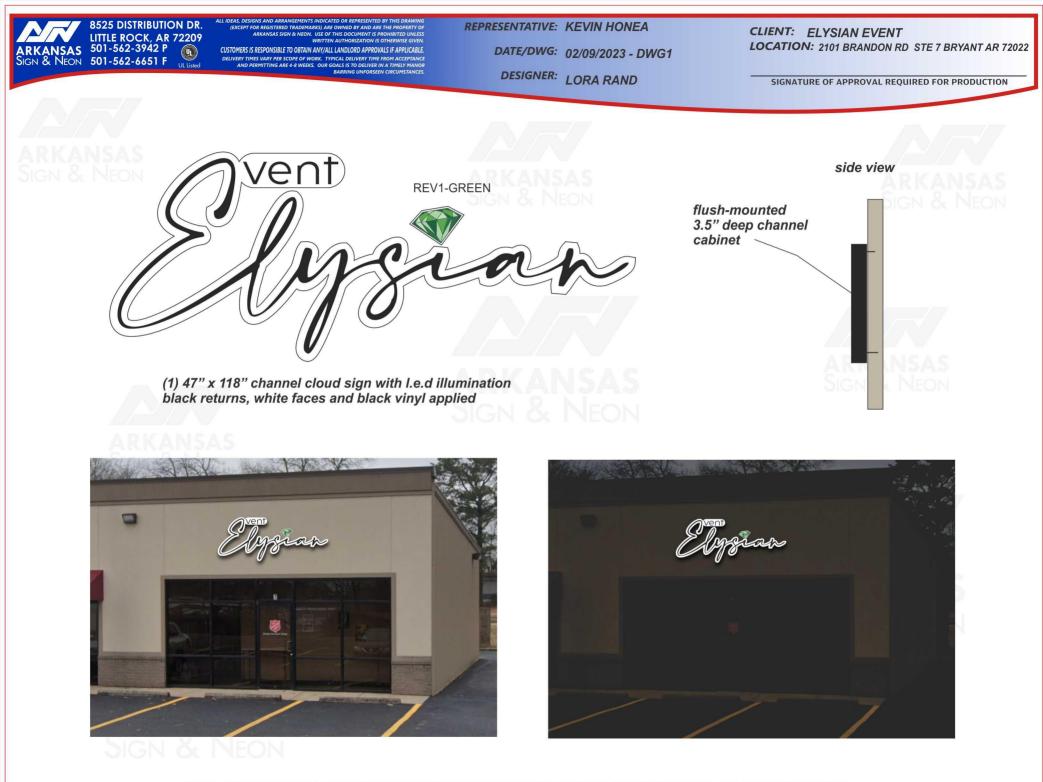
GENERAL IN CONTRACTOR	4	T		C		
Name of Business	Alliani	LE LECH	NICAL	Group		-
Name of Business	219	Brown	LANE	Bryant,	AR	72022
Address/Location of sign		010001		1		
				A		

Zoning Classification

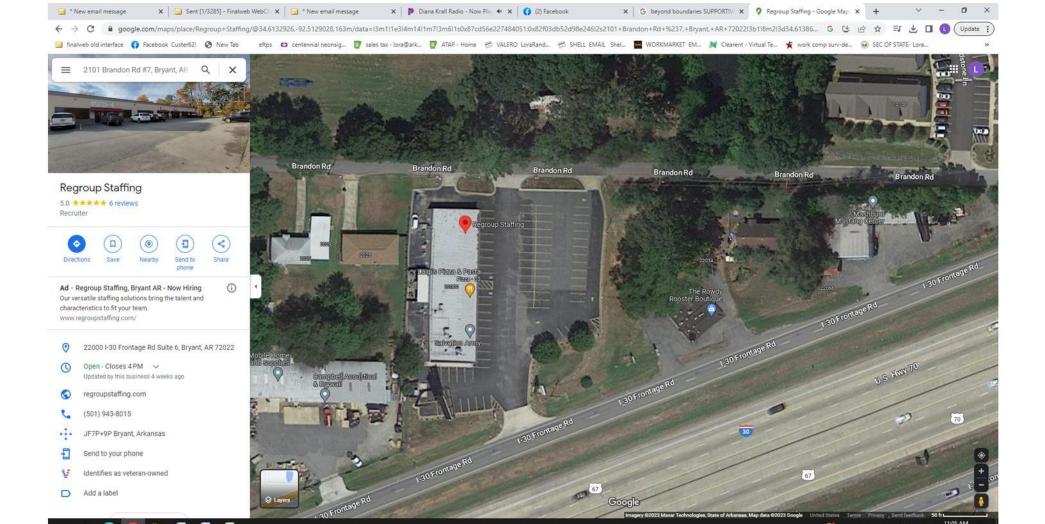
Please use following page to provide details on the signs requesting approval. Along with information provided on this application, a Site Plan showing placement of sign(s) and any existing sign(s) on the property is required to be submitted. Renderings of the sign(s) showing the correct dimensions is also required to be submitted with the application. A thirty-five dollar (\$35) per sign payment will be collected at the time of permit issuance. According to the Sign Ordinance a fee for and sign variance or special sign permit request shall be one hundred dollars (\$100). Additional documentation may be required by Sign Administrator.

READ CAREFULLY BEFORE SIGNING





NOTE: ANY NEEDED WALL REPAIRS ARE NOT ASN RESPONSIBILITY. ANY VIEWS SHOWING REPAIRS ARE FOR VIEWING ONLY.



Google

State of Arkansas Man data \$2023 Google

P 💽 👩 🚍 🕼 😰 🕾 H

🥑 37°F Sunny ∧ @ 🐔 🕼 🖓 11:05 AM 3/14/2023 垦



**City of Bryant, Arkansas** Community Development 210 SW 3<sup>rd</sup> Street Bryant, AR 72022 501-943-0943

## **SIGN PERMIT APPLICATION**

Applicants are advised to read the Sign Ordinance prior to completing and signing this form. The Sign Ordinance is available at <u>www.cityofbryant.com</u> under the Planning and Community Development tab.

Date: 3.8.23

Sign Co. or Sign Owner

Note: Electrical Permits may be Required, Please contact the Community Development Office for more information.

## Property Owner

Name Action Signs

Address 2700 John Harden DR

City, State, Zip\_Jacksonville, AR 72076

Phone 501.457.7391

Email Address\_tim@actionsignandneon.com

Name Auto Glass Now

Address <u>1810 North Reynolds Rd</u>

City, State, Zip Bryant, AR 72022

Phone 610.334.0018

Email Address hannah.martin@egansign.com

## **GENERAL INFORMATION**

Name of Business Auto Glass Now

Address/Location of sign 1810 North Reynolds Rd Bryant, AR 72022

Zoning Classification\_\_\_\_\_

**Please use following page to provide details on the signs requesting approval.** Along with information provided on this application, a **Site Plan showing placement of sign(s) and any existing sign(s) on the property is <u>required</u> to be submitted. <b>Renderings of the sign(s) showing the correct dimensions is also** <u>required</u> to be submitted with the application. A thirty-five dollar (\$35) per sign payment will be collected at the time of permit issuance. According to the Sign Ordinance a fee for and sign variance or special sign permit request shall be one hundred dollars (\$100). Additional documentation may be required by Sign Administrator.

## **READ CAREFULLY BEFORE SIGNING**

I \_\_\_\_\_\_\_\_, do hereby certify that all information contained within this application is true and correct. I fully understand that the terms of the Sign Ordinance supersede the Sign Administrator's approval and that all signs must fully comply with all terms of the Sign Ordinance regardless of approval. I further certify that the proposed sign is authorized by the owner of the property and that I am authorized by the property owner to make this application. I understand that no sign may be placed in public right of way. I understand that I must comply with all Building and Electrical Codes and that it is my responsibility to obtain all necessary permits.

# Use table below to enter information regarding each sign for approval. Please use each letter to reference each sign rendering.

SIGN	<b>Type</b> (Façade, Pole, Monument, other)	Dimensions (Height, Length, Width)	Sqft (Measured in whole as rectangle)	•	t of Sign om lot surface)	Column for Admin Certifying Approval
				Top of Sign	Bottom of Sign	
A	Lit Channel Letters	32"x200"	45 SQ FT	129.75"	97.75"	
В	Road Sign Pylon Face Replacements	48"x72"	24 SQ FT	16'	12'	
С	Awning	3'x30'	90 SQ FT	10'	81"	
E	Door Vinyl	30"x34"	7 SQ FT	72"	38"	
F						
G						





PRE-PE	RMIT SIGN INFO	Prop	erty ID:	AGN
.) Project Name:	Auto Glass Now	Date C	completed:	1/26/23
.) Street Address:	1810 North Reynolds Road			
.) City, State Zip:	Bryant, AR 72022			
.) Municipal Contact:	Colton Leonard			
) Contact Phone:	501-943-0301	Email:	cleonard@city	ofbryant.com
.) Address, City, ST Zip:	210 SW 3rd St., Bryant, AR 72022			
.) Jurisdiction:	City/Town of: Bryant	Fax:	None	
) Zone/Category/Class:	C-2 Highway Commercial			
) Overlay/MSP:	No overlay			
) Permit app fee:	\$35 minimum			
) Permit Process time:	1-3 wks			Yes/No
Permit required if only	efacing?			No
) Property Owner approv	al needed?			Yes
) Temp./coming-soon Ba	nners allowed?			Yes
) Temporary freestandin				Yes
) Permit required for Ter	np Signs? Time allowed: No permit required if less than	7 days		No
) Can app. be mailed or	must it be submitted in person? Yes. Mailed or emailed	ed		
Note:				
				ATTACHED SIG
ID & Secondary): a Bldg sides/rear: Transferrable? Does Each elevation h		elevation has own calc		
ID & Secondary): a Bldg sides/rear: F Transferrable? N Does Each elevation h # allowed: <u>1 per fa</u> Max.Overall Height: F	ggregate surface footage. er formula if corner lot, facing frontage o ave own calc, or is it based on Main Elevation? gade per frontage on corner lot Illumination			
ID & Secondary): a Bldg sides/rear: <u>F</u> Transferrable? <u>N</u> Does Each elevation h # allowed: <u>1 per fa</u> Max.Overall Height: <u>F</u> Calculation Method: <u>E</u>	ggregate surface footage.  er formula if corner lot, facing frontage o ave own calc, or is it based on Main Elevation? Each gade per frontage on corner lot Oofline ox Entire letter set/Cabinet, including Backer Panel	elevation has own calc		
ID & Secondary): a Bldg sides/rear: F Transferrable? M Does Each elevation h # allowed: 1 per fa Max.Overall Height: F Calculation Method: E	ggregate surface footage.  er formula if corner lot, facing frontage o ave own calc, or is it based on Main Elevation? Each gade per frontage on corner lot Illuminatio oofline ox Entire letter set/Cabinet, including Backer Panel hannel Ltrs allowed? Yes	elevation has own calc		
ID & Secondary): a Bldg sides/rear: F Transferrable? M Does Each elevation h # allowed: 1 per fa Max.Overall Height: F Calculation Method: E Exposed raceway for C Special Wall sign code	ggregate surface footage.  er formula if corner lot, facing frontage o ave own calc, or is it based on Main Elevation? Each gade per frontage on corner lot Illuminatio oofline ox Entire letter set/Cabinet, including Backer Panel hannel Ltrs allowed? Yes	elevation has own calc		
ID & Secondary):       a         Bldg sides/rear:       F         Transferrable?       M         Does Each elevation h       # allowed:       1 per fa         Max.Overall Height:       F         Calculation Method:       E         Exposed raceway for C       Special Wall sign code	ggregate surface footage. er formula if corner lot, facing frontage o ave own calc, or is it based on Main Elevation? Each ave own calc, or is it based on Main Elevation? Each cade per frontage on corner lot Illuminatio coofline cox Entire letter set/Cabinet, including Backer Panel hannel Ltrs allowed? Yes None stipulated.	elevation has own calc	if facing street	FREESTANDING SIG
ID & Secondary): a Bldg sides/rear: F Transferrable? M Does Each elevation h allowed: <u>1 per fa</u> Max.Overall Height: F Calculation Method: <u>6</u> Calculation Method: <u>6</u> Exposed raceway for C Special Wall sign code Special Wall sign code Storefront Bldg colors: Formula(Max- Main ID & Secondary):	ggregate surface footage. er formula if corner lot, facing frontage o ave own calc, or is it based on Main Elevation? Each ade per frontage on corner lot filluminatic oofline ox Entire letter set/Cabinet, including Backer Panel hannel Ltrs allowed? Yes None stipulated. None stipulated. D0sf aggregate for all signs. No single sign may use mor	elevation has own calc n: Int/Ext per Note 1 e than 50% of the total r	if facing street	FREESTANDING SIG
ID & Secondary): a Bldg sides/rear: F Transferrable? M Does Each elevation h allowed: <u>1 per fa</u> Max.Overall Height: <u>F</u> Calculation Method: <u>E</u> Exposed raceway for C Special Wall sign code Special Wall sign code Storefront Bldg colors: Formula(Max- Main ID & Secondary): # allowed: <u>1</u>	ggregate surface footage. er formula if corner lot, facing frontage o ave own calc, or is it based on Main Elevation? Each ade per frontage on corner lot Illuminatic oofline ox Entire letter set/Cabinet, including Backer Panel hannel Ltrs allowed? Yes None stipulated. D0sf aggregate for all signs. No single sign may use mor Illuminatic	elevation has own calc n: Int/Ext per Note 1 e than 50% of the total r	if facing street	FREESTANDING SIGI
ID & Secondary): a Bldg sides/rear: F Transferrable? M Does Each elevation h allowed: <u>1 per fa</u> Max.Overall Height: <u>F</u> Calculation Method: <u>E</u> Calculation Method: <u>E</u> Exposed raceway for C Special Wall sign code Special Wall sign code Storefront Bldg colors: Formula(Max- Main ID & Secondary): # allowed: <u>1</u>	ggregate surface footage.         er formula if corner lot, facing frontage         o         ave own calc, or is it based on Main Elevation?         gade per frontage on corner lot         ullumination         oofline         ox Entire letter set/Cabinet, including Backer Panel         hannel Ltrs allowed?       Yes         s:       None stipulated.         00sf aggregate for all signs. No single sign may use mor         ullumination         ullumination <td>elevation has own calc n: Int/Ext per Note 1 e than 50% of the total r n: Int/Ext per Note 1 gn Clearance: 10'</td> <td>if facing street</td> <td>FREESTANDING SIG</td>	elevation has own calc n: Int/Ext per Note 1 e than 50% of the total r n: Int/Ext per Note 1 gn Clearance: 10'	if facing street	FREESTANDING SIG
ID & Secondary): a Bldg sides/rear: F Transferrable? M Does Each elevation h allowed: <u>1 per fa</u> Max.Overall Height: <u>F</u> Calculation Method: <u>E</u> Calculation Method: <u>E</u> Exposed raceway for C Special Wall sign code Special Wall sign code Storefront Bldg colors: Formula(Max- Main ID & Secondary): # allowed: <u>1</u>	ggregate surface footage. er formula if corner lot, facing frontage o ave own calc, or is it based on Main Elevation? Each ade per frontage on corner lot Illuminatic oofline ox Entire letter set/Cabinet, including Backer Panel hannel Ltrs allowed? Yes None stipulated. D0sf aggregate for all signs. No single sign may use mor Illuminatic	elevation has own calc n: Int/Ext per Note 1 e than 50% of the total r n: Int/Ext per Note 1 gn Clearance: 10'	if facing street	FREESTANDING SIG face footage.
ID & Secondary): a Bldg sides/rear: F Transferrable? M Does Each elevation h # allowed: 1 per fa Max.Overall Height: F Calculation Method: E Calculation Method: E Exposed raceway for C Special Wall sign code Special Wall si special Wall sign code Special Wall sign code Speci	ggregate surface footage.         er formula if corner lot, facing frontage         o         ave own calc, or is it based on Main Elevation?         gade per frontage on corner lot         ost Entire letter set/Cabinet, including Backer Panel         hannel Ltrs allowed?         Yes         S:         None stipulated.         00sf aggregate for all signs. No single sign may use mor         Illuminatic         uight of bldg, whichever is less         of curb/edge of roadway surface/st ROW, whichever gree	elevation has own calc n: Int/Ext per Note 1 e than 50% of the total r n: Int/Ext per Note 1 gn Clearance: 10' ater. Calc. Method:	if facing street	FREESTANDING SIG face footage. est sign face DIRECTIONAL SIG
ID & Secondary): a Bldg sides/rear: F Transferrable? M Does Each elevation h # allowed: 1 per fa Max.Overall Height: F Calculation Method: E Calculation Method: E Special Wall sign code Special Wall sign code (Special Wall sign c	ggregate surface footage.         er formula if corner lot, facing frontage         o         ave own calc, or is it based on Main Elevation?         gade per frontage on corner lot         ost Entire letter set/Cabinet, including Backer Panel         hannel Ltrs allowed?         Yes         S:         None stipulated.         00sf aggregate for all signs. No single sign may use mor         Illuminatic         uight of bldg, whichever is less         of curb/edge of roadway surface/st ROW, whichever gree	elevation has own calc n: Int/Ext per Note 1 e than 50% of the total r n: Int/Ext per Note 1 gn Clearance: 10' ater. Calc. Method: Illumination: May requ	if facing street	FREESTANDING SIG face footage. est sign face DIRECTIONAL SIG
ID & Secondary): a Bldg sides/rear: F Transferrable? M Does Each elevation h Hallowed: <u>1 per fa</u> Max.Overall Height: F Calculation Method: <u>6</u> Calculation Method: <u>6</u> Calculation Method: <u>6</u> Calculation Method: <u>6</u> Special Wall sign code Special Wall	ggregate surface footage.         er formula if corner lot, facing frontage         o         ave own calc, or is it based on Main Elevation?         gade per frontage on corner lot         ost Entire letter set/Cabinet, including Backer Panel         hannel Ltrs allowed?         Yes         S:         None stipulated.         00sf aggregate for all signs. No single sign may use mor         Illuminatic         uight of bldg, whichever is less         of curb/edge of roadway surface/st ROW, whichever gree	elevation has own calc n: Int/Ext per Note 1 e than 50% of the total r n: Int/Ext per Note 1 gn Clearance: 10' ater. Calc. Method:	if facing street	FREESTANDING SIG face footage. est sign face DIRECTIONAL SIG
ID & Secondary): a Bldg sides/rear: F Transferrable? M Does Each elevation h ) # allowed: <u>1 per fa</u> Max.Overall Height: F Calculation Method: <u>6</u> Calculation Method: <u>6</u> Calculation Method: <u>6</u> Calculation Method: <u>6</u> Exposed raceway for C ) Special Wall sign code ) Storefront Bldg colors: J Storefront Bldg colors: D Storefront Bldg colors: <u>1</u> Height Max: <u>25' or h</u> ) Set-back: <u>10' back</u> Max. SqFt: <u>6sf</u>	ggregate surface footage.         er formula if corner lot, facing frontage         o         ave own calc, or is it based on Main Elevation?         gade per frontage on corner lot         ullumination         oofline         ox Entire letter set/Cabinet, including Backer Panel         hannel Ltrs allowed?       Yes         s:       None stipulated.         00sf aggregate for all signs. No single sign may use mor	elevation has own calc n: Int/Ext per Note 1 e than 50% of the total r n: Int/Ext per Note 1 gn Clearance: 10' ater. Calc. Method: Illumination: May requ Max. Height: Not regu	if facing street	FREESTANDING SIG face footage. est sign face DIRECTIONAL SIG nit for review.
ID & Secondary): a Bldg sides/rear: Transferrable? Does Each elevation h ) # allowed: <u>1 per fa</u> ) Max.Overall Height: <u>F</u> ) Calculation Method: <u>E</u> ) Calculation Method: <u>E</u> ) Calculation Method: <u>E</u> ) Exposed raceway for C ) Special Wall sign code ) Special Wall sign	ggregate surface footage. er formula if corner lot, facing frontage o ave own calc, or is it based on Main Elevation? Each gade per frontage on corner lot Illuminatio oofline ox Entire letter set/Cabinet, including Backer Panel hannel Ltrs allowed? Yes s: None stipulated. D0sf aggregate for all signs. No single sign may use mor llluminatio sight of bldg, whichever is less Grade-to-si of curb/edge of roadway surface/st ROW, whichever gree stated	elevation has own calc n: Int/Ext per Note 1 e than 50% of the total r n: Int/Ext per Note 1 gn Clearance: 10' ater. Calc. Method: Illumination: May requ Max. Height: Not regu Custom Logo: Not restr	if facing street	FREESTANDING SIGN face footage. est sign face DIRECTIONAL SIGN
ID & Secondary): a ID & Secondary): a ID & Secondary): a ITransferrable? I Does Each elevation h ID & Secondary i Calculation Method: I Calculation Method: I Calculation Method: I Calculation Method: I Special Wall sign code ID & Secondary): Hallowed: 1 Height Max: 25' or h Set-back: 10' back Height Max: 25' or h Set-back: 10' back Max. SqFt: 6sf Not reg Max. SqFt: 6sf Not reg	ggregate surface footage.         er formula if corner lot, facing frontage         o         ave own calc, or is it based on Main Elevation?         gade per frontage on corner lot         oos         ox Entire letter set/Cabinet, including Backer Panel         hannel Ltrs allowed?       Yes         s:       None stipulated.         00sf aggregate for all signs. No single sign may use mor         light of bldg, whichever is less       Grade-to-si         of curb/edge of roadway surface/st ROW, whichever green         stated       Item de' or less	elevation has own calc n: Int/Ext per Note 1 e than 50% of the total r n: Int/Ext per Note 1 gn Clearance: 10' ater. Calc. Method: Illumination: May requ Max. Height: Not regu	if facing street	FREESTANDING SIGN face footage. est sign face DIRECTIONAL SIGN nit for review.
ID & Secondary): a ID & Secondary): a ID & Secondary): a ITransferrable? I Does Each elevation h ID & Secondary i Calculation Method: I Calculation Method: I Calculation Method: I Calculation Method: I Special Wall sign code ID & Secondary): Hallowed: 1 Height Max: 25' or h Set-back: 10' back Height Max: 25' or h Set-back: 10' back Max. SqFt: 6sf Not reg Max. SqFt: 6sf Not reg	ggregate surface footage.         er formula if corner lot, facing frontage         o         ave own calc, or is it based on Main Elevation?         gade per frontage on corner lot         oos         ox Entire letter set/Cabinet, including Backer Panel         hannel Ltrs allowed?       Yes         s:       None stipulated.         00sf aggregate for all signs. No single sign may use mor         light of bldg, whichever is less       Grade-to-si         of curb/edge of roadway surface/st ROW, whichever green         stated       Item de' or less	elevation has own calc n: Int/Ext per Note 1 e than 50% of the total r n: Int/Ext per Note 1 gn Clearance: 10' ater. Calc. Method: Illumination: May requ Max. Height: Not regu Custom Logo: Not restr	if facing street	FREESTANDING SIGN face footage. est sign face DIRECTIONAL SIGN nit for review.

PRE-PERMIT SIGN INFO - Additional Notes Property ID:				
1. Variance Meeting:	2nd Mondays	App. Deadline: 30 days		
2. Processing Time:	2-3 months	Est. Fees: \$100		
3. Attorney or expeditor re	quired? Yes 🗸 No Waiting Period after app	roval & how Long? 15 days		
4. Documents Required: #	≠ sets:1	Sign Details 🛛 🗸 Engineering Seal	71	
5. Probability of approval?	Unlikely	Building Elevations 🗹 Owner Auth. Ltr.	Ī	
Note:	✓	Site Plan 🗸 Legal Description	].	

### Note 1: Illumination

- 1) Unless otherwise prohibited by this Ordinance, all signs may be illuminated. No illuminated sign shall be permitted which faces the front, side or rear lot lines of any residential lot regardless of zoning district and is located within fifty (50) feet thereof.
- 2) Every part of the light source of any illuminated sign shall be concealed from view from vehicular traffic in the public right-of-way or adjacent property. The light shall not travel from the light source directly to vehicular traffic in the public right-of-way or adjacent property, but instead sha be visible only from a reflecting or diffusing surface.
- 3) This provision shall not apply to neon tube lighting or electronic message centers operating in accordance with this ordinance.
- Backlit Illuminated Awnings Unless expressly provided otherwise in this ordinance, awning sign 4) may be illuminated, including without limitation by backlighting.
- Electronic message centers shall be illuminated in accordance with Section 2.05 of this Ordinance 5)

Note 2: Additional Questions- Per contact, no special color regs for painting bldg/canopies.

## Site & Sign Location Plan CC -



AGN
VARIANCE
UL Number
Property ID#
Addl Prof Seals
NOTES
NOTES
r
all
s
e.







## Remove existing signage. Fill holes with clear, paintable caulk.

White

Black

SW 6958 "Dynamic Blue"

(1

2

5

(7

8

9

 $\times$ 

"A" IX

Illuminated Channel Letters (Linear)	X	X1	Υ	Total Square Feet:
AGN-FML-15	22.8	15	142.8	22.6
AGN-FML-18	27.4	18	171.3	32.6
AGN-FML-21	32	21	200	44.4
AGN-FML-24	36.5	24	228.4	57.9
AGN-FML-27	41	27	257	73.2
AGN-FML-30	45.6	30	285.6	90.4
AGN-FML-33	50.2	33	314.1	109.5
AGN-FML-36	54.7	36	342.7	130.2
AGN-FML-39	59.3	39	371.2	152.9
AGN-FML-42	63.8	42	399.8	177.1

## **CROSS SECTION OF UL LISTED CHANNEL LETTERS W/ LEDS**

- (1) 1" PLASTIC TRIM CAP PAINTED BLACK
- (2) 3/16 POLYCARBONATE FACE
- (3) .040 ALUMINUM RETURN (.063 BACK) PAINTED BLACK
- (4) 1/4" DRAIN HOLES (Min. 2 per letter)
- (5) LED ILLUMINATION
- (6) LED POWER SUPPLY
- (7) FACADE
- (8) LOW VOLTAGE CLASS 2 POWER LINE
- (9) MOUNTING HARDWARE (3/8"x5" Bolts)

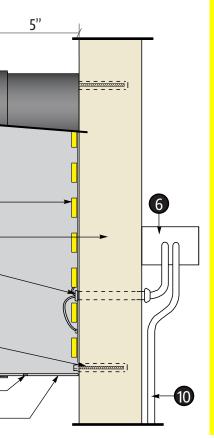
(10) EXISTING 120 VOLT SERVICE This sign is intended to be installed in accordance with the requirements of Article 600 of the National Electrical Code and/or other applicable local codes. This includes proper grounding and bonding of the sign.

Illuminated Channel Letters Scale: NTS











Black



## Sign Management Made Simple



Repaint existing sign cabinet and pole black.

- White
- PMS 3538 C

Black





Door Vinyl

Scale: 1 <sup>1</sup>/2" = 1'-0"

# Sign Management Made Simple

30" (glass)

 $\varphi$  to be applied in 1

center of glass area



Remove existing graphics.

White

E

PMS 3538 C





Sunbrella Azure #6069-0000

## Sunbrella 4608-0000 Black













SW 6002 "Essential Gray"

Black

SW 6958 "Dynamic Blue"



**City of Bryant, Arkansas** Community Development 210 SW 3<sup>rd</sup> Street Bryant, AR 72022 501-943-0488, Comdev@cityofbryant.com

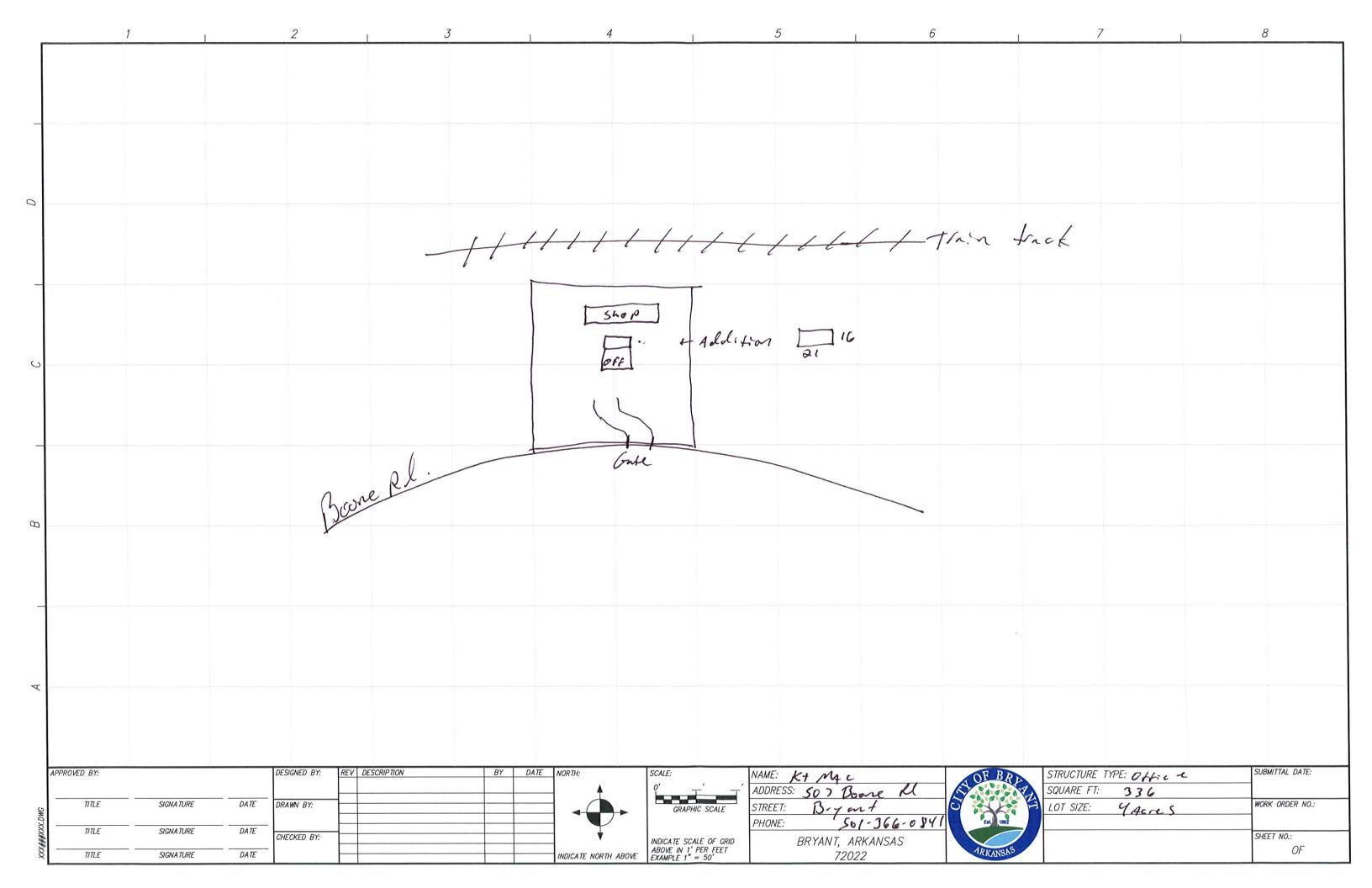
# **General – Permit Application**

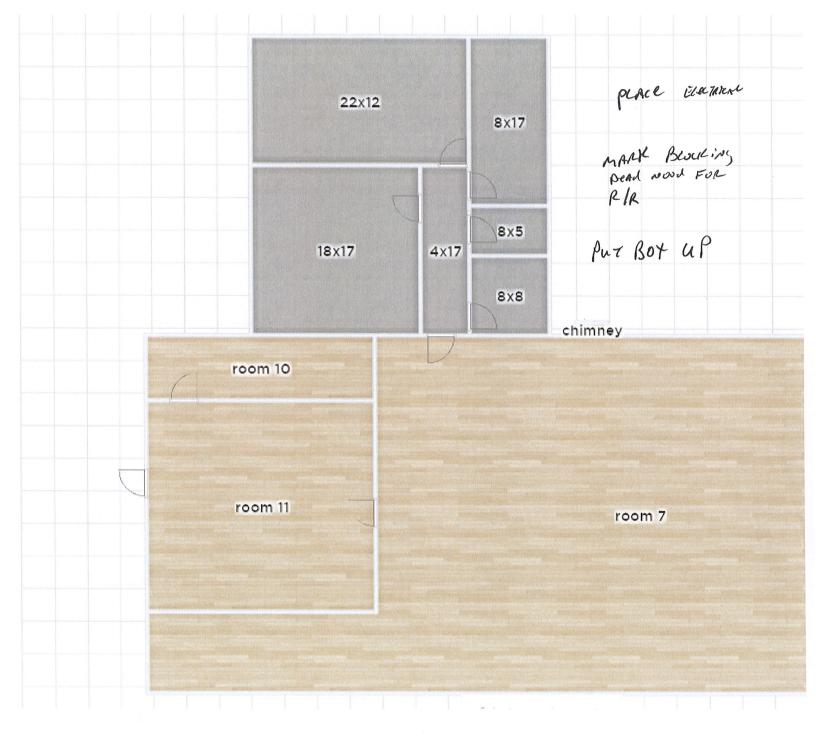
Please complete both pages of this application and submit to the City of Bryant Permitting office, located at the address above.
Completed applications can also be scanned and emailed to <u>Comdev@cityofbryant.com</u> .

Date: 3-20.23

Permit Type:

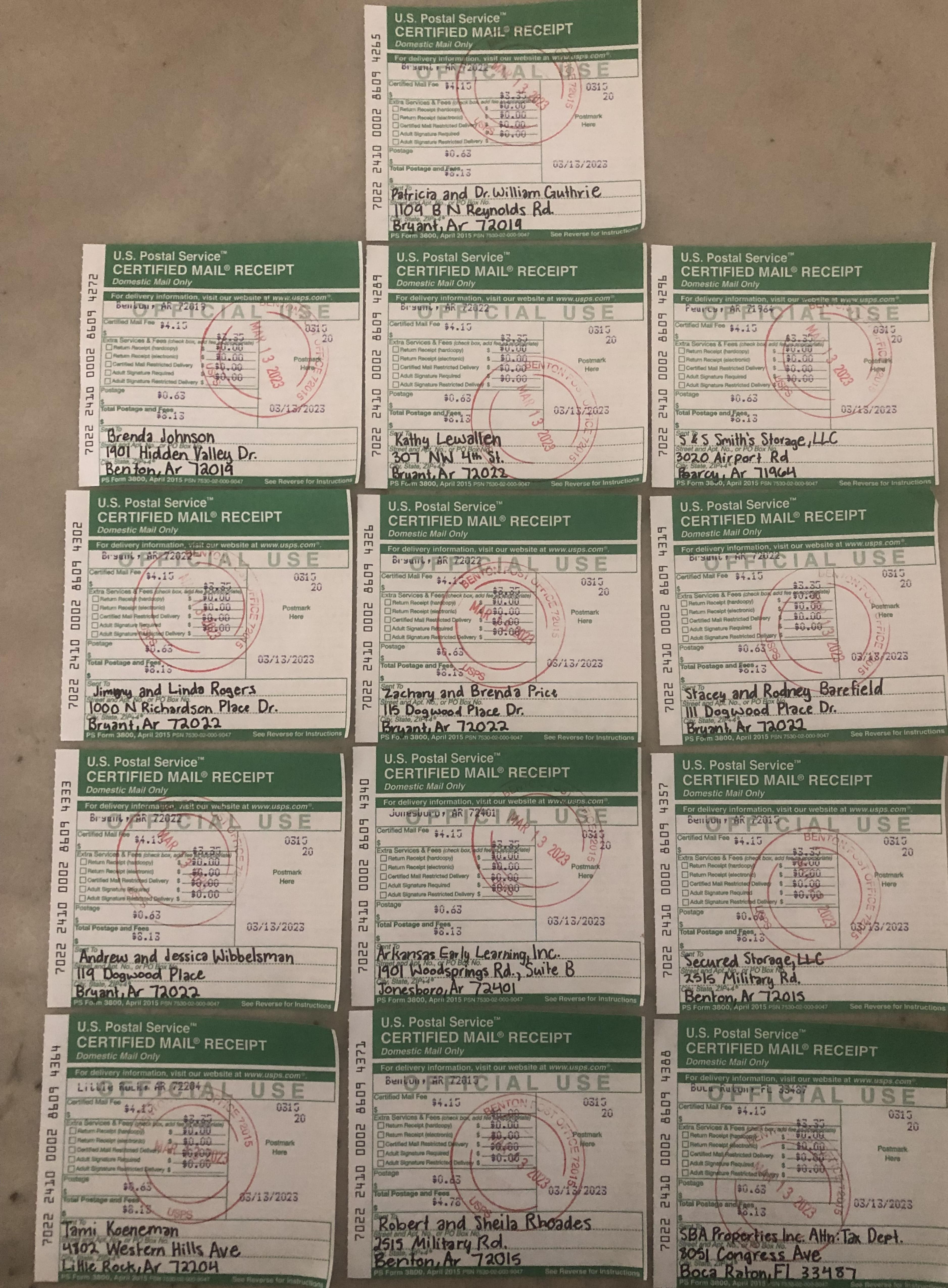
<b>@</b> Electrical Permit	Remodel Permit/Addition	Burn Permit
Plumbing Permit	Demolition Permit	Site Clearance Permit
Mechanical Permit	Accessory Building Permit	Mobile Home Permit
Other if not listed above <u>Juan</u>	to Add An Addition on	to my Existing Office
Contractor Information:		
Contractor/Owner <u>Kt MAC</u>	Enterprises LLC	
	7 Boone Rl	
City, State, Zip code	Biymt AK 72022	, 
Mailing Address (If different from Above)		
City, State, Zip code		
Email Address Kt-MAC @	KIMAC Enterprises, Co	
	7_ Cell Phone 501. 366.0841	
Project Information:		
Project Address/Location $50.7$	Commercial or Residential?	I AR Work
Project Cost 914,500	Commercial or Residential?	Comm
Square footage (If Applicable)3		
If new addition, will foam insulation be u	ised? No Yes If "Yes", provide t	technical evaluation report on foam
insulation type, and a copy of installer's o	certification. (Attach to application when sul	omitted)
Additional Project Information Inst	all Sub Floor Structure	to South Side of allice
21'×16 Create N	en walls I hoot t	p match Cristy Structure
Brick New Add. Han	to match, paint Brief	to match Cristy Streture
		. 1





2 1/2 monsths







## **RE-ZONING PETITION**

The property located at 1109-A North Reynolds Road in Bryant is being considered for rezoning from R-E to C-2. The property is more particularly described as follows:

PART OF THE NORTH HALF OF THE SOUTHWEST QUARTER (N1/2 SW1/4) OF SECTION 27, TOWNSHIP 1 SOUTH, RANGE 14 WEST, SALINE COUNTY, ARKANSAS, MORE PARTICULARLY DESCRIBED AS FOLLOWS: **BEGINNING** AT A COMPUTED POINT IN THE CENTERLINE OF HIGHWAY #183 (NORTH REYNOLDS ROAD), WHICH IS 480 WEST AND 225 FEET SOUTH OF THE NORTHEAST CORNER OF THE SAID N1/2 SW1/4; THENCE S14°37'49"E - 207.85 FEET ALONG SAID CENTERLINE OF HIGHWAY #183 TO A COMPUTED POINT; THENCE LEAVING SAID CENTERLINE OF HIGHWAY #183, N88°10'53"W - 399.64 FEET TO A FOUND 5/8" REBAR; THENCE N1°41'58"E - 198.93 FEET TO A FOUND BENT 1/2" REBAR; THENCE S88°15'00"E -341.20 FEET TO THE **POINT OF BEGINNING**, CONTAINING 1.69 ACRES, MORE OR LESS. SUBJECT TO A RIGHT OF WAY FOR (HIGHWAY #183) REYNOLDS ROAD AND UTILITY EASEMENT ALONG EAST LINE. ALSO SUBJECT TO A 10 FOOT EASEMENT FOR A DRIVEWAY.

A petition has been filed with the City of Bryant Planning Commission to re-zone the property. As part of this process a public hearing will be held April 10<sup>th</sup>, 2023 at 6:00 p.m. in the Bryant City Office Complex, 210 Southwest 3<sup>rd</sup> Street, Bryant, Arkansas 72022.

Public comments will be accepted at that time regarding this re-zoning. Since you own property within 300 feet of the tract in consideration, you have been sent this notice via certified mail as required by city ordinance.

Should you have any questions regarding this matter you may contact the City of Bryant at 501-943-0301 and ask for Truett Smith or by contacting me at the information listed below.

Vernon Williams, P.E. GarNat Engineering, LLC 501-408-4650 garnatengineering@gmail.com 3825 Mt Carmel Rd. Bryant, AR 72022

## **GarNat Engineering, LLC**

GNF

P.O. Box 116 Benton, AR 72018

March 8, 2023

Mr. Truett Smith Bryant Planning Coordinator/Planning Commission Secretary 210 SW 3<sup>rd</sup> Street Bryant, AR 72022

Re: Rezone Application – 1109-A North Reynolds Road Parcel Number 840-14297-000

Dear Mr. Smith:

Please allow this letter and following list of enclosures to serve as my application for rezone of the referenced property located at 1109-A North Reynolds Road. We are seeking a rezone from R-E to C-2 to build chiropractic center on the property. It is my desire that this matter be included on the agenda for your April 2023 City of Bryant Planning Commission Meeting.

## List of Enclosures

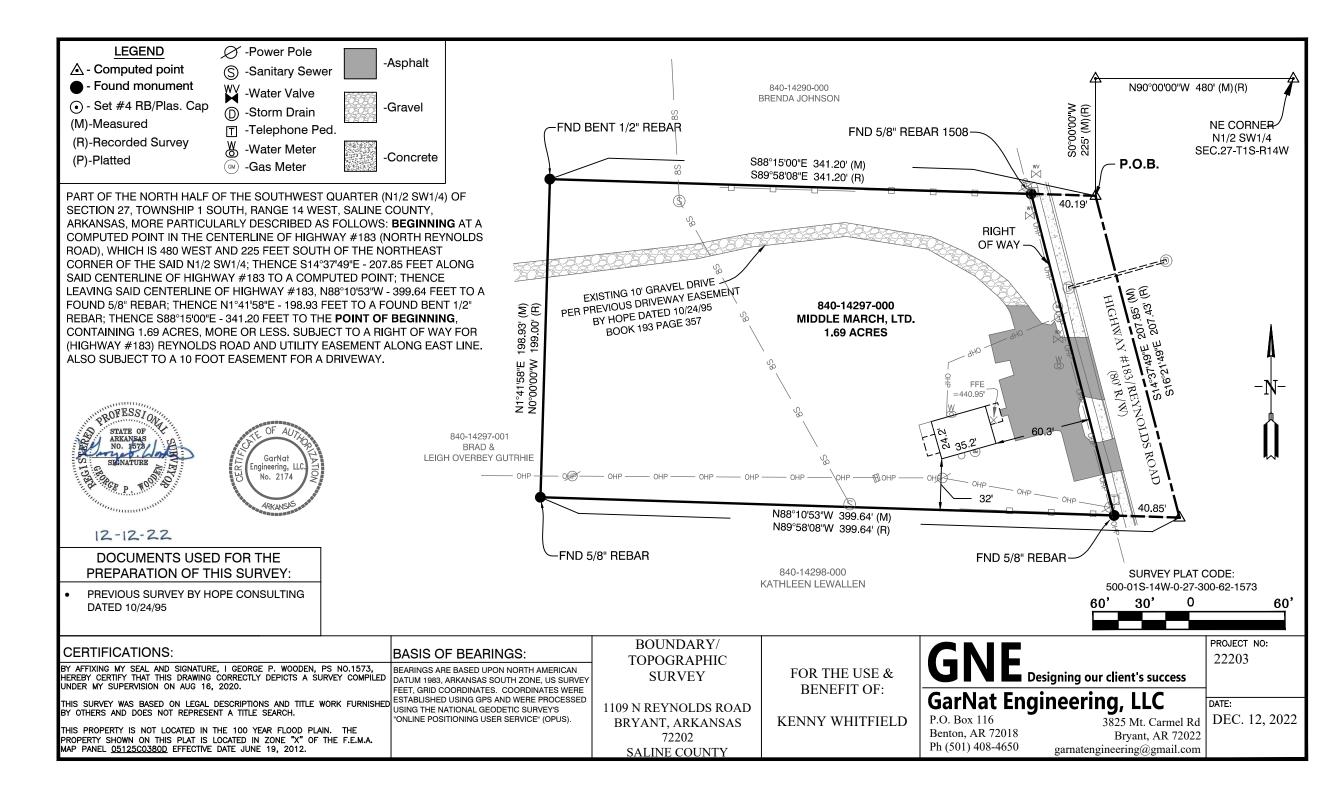
- Affidavit
- Rezone Application
- Rezone Public Notice
- Property Survey

If you have questions or need any additional information, please do not hesitate to contact me.

Sincerely, GarNat Engineering, LLC

Vernon

Vernon J. Williams, P.E., President



#### AFFIDAVIT

I, <u>Michael Butler, Butler Wealth Capital, LLC</u> certify by my signature below that I hereby authorize <u>Vernon Williams of GarNat Engineering, LLC</u> to act as Butler Wealth Capital, LLC's agent regarding the <u>Planning Commission Approval of the proposed development at 1109 N Reynolds Road</u>.

Michael Butler Butler Wealth Capital, LLC

03 07 2023 Date

Subscribed and sworn to me a Notary Public on this 7<sup>TH</sup> day of MARCH, 2023.

**Notary Public** 

My Commission Expires:

02-05-2031

p	
	GEORGE P. WOODEN
	Notary Public-Arkansas
	Saline County
	My Commission Expires 02-05-2031
	Commission # 12714343
-	And the second se



0315

/20

Here

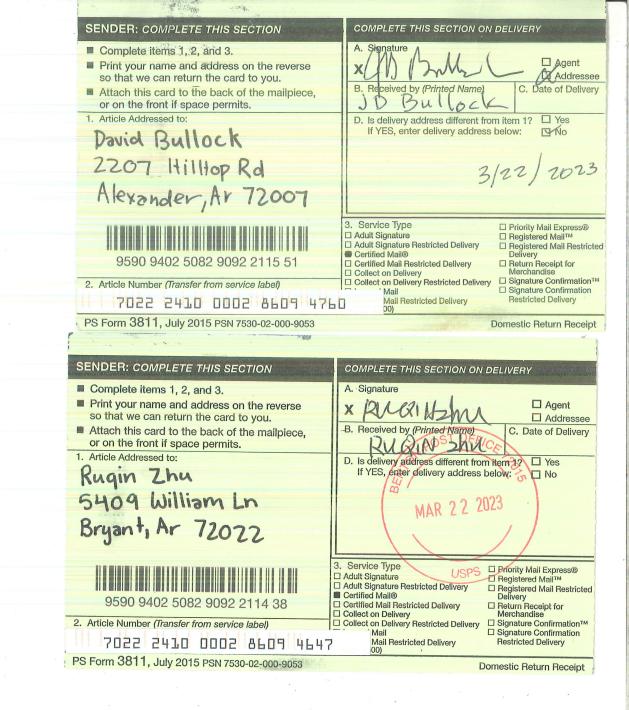




SENDER: COMPLETE THIS SECTION COMPLETE THIS SECTION ON DELIVERY A. Complete items 1, 2, and 3, □ Agent Print your name and address on the reverse X Addressee so that we can return the card to you. d Name) C. Date of Delivery Attach this card to the back of the mailpiece, OFI or on the front if space permits. 1. Article Addressed to: Is delivery address different from item 1? 
Yes D. ES, enter delivery address below: 1 No Nicholas and Tequila Quarles 1998 Henry Ave MAR 2 5 2023 Bryant, Ar 72022 3. Service Type Priority Mail Express® USPS □ Registered Mail™ Adult Signature Restricted Delivery Registered Mail Restricted Delivery
 Return Receipt for Certified Mail® 9590 9402 5082 9092 2114 76 Collect on Delivery
Collect on Delivery
Restricted Delivery Merchandise □ Signature Confirmation™ 2. Article Number (Transfer from service label) Signature Confirmation Mail Restricted Delivery Mail **Restricted Delivery** 7022 2410 0002 8609 4685 PS Form 3811, July 2015 PSN 7530-02-000-9053 **Domestic Return Receipt SENDER: COMPLETE THIS SECTION** COMPLETE THIS SECTION ON DELIVERY A. Signature Complete items 1, 2, and 3. Print your name and address on the reverse Agent □ Addressee so that we can return the card to you. B. Received by (Printed Name) C. Date of Delivery Attach this card to the back of the mailpiece, or on the front if space permits. 1. Article Addressed to: D. Is delivery address different from item 1? □ Yes If YES, enter delivery address below: T No LCL Properties, LLC 3525 Highway 5N Suite 100 Bryant, Ar 72019 3. Service Type Priority Mail Express® Adult Signature Registered Mail<sup>TM</sup> Adult Signature Restricted Delivery
 Certified Mail® Registered Mail Restricted Delivery Return Receipt for Merchandise 9590 9402 5082 9092 2115 82 Certified Mall Restricted Delivery □ Collect on Delivery □ Collect on Delivery Restricted Delivery □ Signature Confirmation™ 2. Article Number (Transfer from service label) Signature Confirmation Mail **Restricted Delivery** Mail Restricted Delivery 7022 2410 0002 8609 4791 PS Form 3811, July 2015 PSN 7530-02-000-9053 Domestic Return Receipt **SENDER:** COMPLETE THIS SECTION COMPLETE THIS SECTION ON DELIVERY Complete items 1, 2, and 3. A. Signature Print your name and address on the reverse Agent X □ Addressee so that we can return the card to you. B. Received by (Printed Name) C. Date of Delivery Attach this card to the back of the mailpiece, FORIZER or on the front if space permits. 60 1. Article Addressed to: D. Is delivery address different from item 1? Yes Rodney Fortner If YES, enter delivery address below: D No MAR 2 1 2023 5401 William Ln Bryant, Ar 72022 3. Service Type Priority Mail Exp 53® Adult Signature C Registerer Registered Mail Restricted
 Delivery Adult Signature Restricted Delivery
 Certified Mail® Return Receipt for Merchandise 9590 9402 5082 9092 2114 52 Certified Mail Restricted Delivery Collect on Delivery
Collect on Delivery Restricted D : /ery □ Signature Confirmation™ 2. Article Number (Transfer from service label) □ Signature Confirmation Mail **Restricted Delivery** Mail Restricted Delivery 7022 2410 0002 8609 4661 PS Form 3811, July 2015 PSN 7530-02-000-9053 **Domestic Return Receipt** 

SENDER: COMPLETE THIS SECTION COMPLETE THIS SECTION ON DELIVERY A. Signature Complete items 1, 2, and 3. Agent Print your name and address on the reverse X ☐ Addressee so that we can return the card to you. B. Received by (Printed Name) C. Date of Delivery Attach this card to the back of the mailpiece, or on the front if space permits. 1. Article Addressed to: D. Is delivery address different from item 1? T Yes Stephen and Sheryl Brack If YES, enter delivery address below: T No 209 Deere Run Dr. Cave Springs, Ar 72718 3. Service Type Priority Mail Express® Adult Signature Registered Mail<sup>TM</sup>
 Registered Mail Restricted Adult Signature Restricted Delivery Delivery Return Receipt for Certified Mail® 9590 9402 5082 9092 2115 06 Certified Mail Restricted Delivery Collect on Delivery Merchandise Signature Confirmation Collect on Delivery Restricted Delivery 2. Article Number (Transfer from service label) Signature Confirmation Restricted Delivery Mail 7022 2410 0002 8609 4715 Mail Restricted Delivery 00) PS Form 3811, July 2015 PSN 7530-02-000-9053 **Domestic Return Receipt** SENDER: COMPLETE THIS SECTION COMPLETE THIS SECTION ON DELIVERY Complete items 1, 2, and 3. A. Signatur Print your name and address on the reverse □ Agent X so that we can return the card to you. Addressee Attach this card to the back of the mailpiece, B. Received by (Printed Name) C. Date of Delivery or on the front if space permits. 2012 Phb 0 20 1. Article Addressed to: D. Is delivery address different from item 1? 1 Yes If YES, enter delivery address below: AF Partners, LLC 1 No 1511 N. Reynolds Rd Bryant, Ar 72022 3. Service Type Priority Mail Express® Adult Signature □ Registered Mail™ Adult Signature Restricted Delivery
 Certified Mail® Registered Mail Restricted ☐ Registered Mail Restricte
 Delivery
 ☐ Return Receipt for
 Merchandise
 ☐ Signature Confirmation™ 9590 9402 5082 9092 2115 37 Certified Mail Restricted Delivery Collect on Delivery
 Collect on Delivery
 Collect on Delivery 2. Article Number (Transfer from service label) Signature Confirmation Mail 7022 2410 0002 8609 4746 Mail Restricted Delivery **Restricted Delivery** PS Form 3811, July 2015 PSN 7530-02-000-9053 **Domestic Return Receipt SENDER:** COMPLETE THIS SECTION COMPLETE THIS SECTION ON DELIVERY A. Signature Complete items 1, 2, and 3. Agent Print your name and address on the reverse Х lt Addressee so that we can return the card to you. B. Received by (Printed Name) C. Date of Delivery Attach this card to the back of the mailpiece. athy Hens or on the front if space permits. 1. Article Addressed to: D. Is delivery address different from item 1? Yes If YES, enter delivery address below: D No Cathy Hensley 5405 William Ln Bryant, Ar 72022 Service Type Priority Mail Express® Adult Signature □ Registered Mail™ Adult Signature Restricted Delivery Registered Mail Restricted Delivery
 Return Receipt for Merchandise Certified Mail® 9590 9402 5082 9092 2114 45 Certified Mail Restricted Delivery
 Collect on Delivery □ Signature Confirmation™ Collect on Delivery Restricted Delivery 2. Article Number (Transfer from service label) Signature Confirmation Mail **Restricted Delivery** Mail Restricted Delivery 7022 2410 0002 8609 4654 PS Form 3811, July 2015 PSN 7530-02-000-9053 **Domestic Return Receipt** 

SENDER: COMPLETE THIS SECTION COMPLETE THIS SECTION ON DELIVERY Complete items 1, 2, and 3. A. Signature Print your name and address on the reverse Agent X Addressee so that we can return the card to you. B. Received by (Printed Name) C. Date of Delivery Attach this card to the back of the mailpiece. or on the front if space permits. 1. Article Addressed to: D. Is delivery address different from item 1? 1 Yes If YES, enter delivery address below: □ No City of Bryant 210 SW 3rd St Bryant, Ar 72022 Service Type Priority Mail Express®
 Registered Mail<sup>™</sup> Adult Signature Registered Mail Methods
 Registered Mail Restricted Delivery
 Return Receipt for Merchandise □ Adult Signature Restricted Delivery Certified Mail® 9590 9402 5082 9092 2115 99 Certified Mail Restricted Delivery Collect on Delivery Collect on Delivery Restricted Delivery □ Signature Confirmation™ 2. Article Number (Transfer from service label) □ Signature Confirmation Insured Mail 7022 2410 0002 8609 4807 Mail Restricted Delivery **Restricted Delivery** 00) PS Form 3811, July 2015 PSN 7530-02-000-9053 **Domestic Return Receipt SENDER:** COMPLETE THIS SECTION COMPLETE THIS SECTION ON DELIVERY A. Signature Complete items 1, 2, and 3. □ Agent Print your name and address on the reverse Addressee so that we can return the card to you. B. Received by (Printed Name) C. Date of Delivery Attach this card to the back of the mailpiece, or on the front if space permits. 10/amaWhitle 1. Article Addressed to: D. Is delivery address different from item 1? □ Yes If YES, enter delivery address below: D No James and Melaina Whitley 1983 Henry Ave Bryant, Ar 72022 3. Service Type Priority Mail Express® Adult Signature
 Adult Signature Restricted Delivery
 Certified Mail® □ Registered Mail™ Registered Mail Restricted Delivery 9590 9402 5082 9092 2114 90 Return Receipt for Merchandise Certified Mail Restricted Delivery Collect on Delivery
 Collect on Delivery Restricted Delivery □ Signature Confirmation™ □ Signature Confirmation 2. Article Number (Transfer from service label) Mail Mail Restricted Delivery **Restricted Delivery** 7022 2410 0002 8609 4708 00 PS Form 3811, July 2015 PSN 7530-02-000-9053 Domestic Return Receipt A Share Party SENDER: COMPLETE THIS SECTION COMPLETE THIS SECTION ON DELIVERY A. Signature Complete items 1, 2, and 3. □ Agent Print your name and address on the reverse X ☐ Addressee so that we can return the card to you. 30 B. Received by (Punted Name) C. Date of Delivery Attach this card to the back of the mailpiece, or on the front if space permits. DAN 15KACK 1. Article Addressed to: D. Is delivery address different from item 1? The Yes Joseph and Joan Brack 1995 Henry AVE Bryant, Ar 72022 If YES, enter delivery address below: S No 3. Service Type □ Priority Mail Express® Adult Signature Registered Mail □ Registered Mail ™
 □ Registered Mail Restricted Delivery
 □ Return Receipt for Merchandise
 □ Signature Confirmation™ Adult Signature Restricted Delivery Certified Mail® 9590 9402 5082 9092 2115 13 Collect on Delivery 2. Article Number (Transfer from service label) Collect on Delivery Restricted Delivery Signature Confirmation Mail **Restricted Delivery** 7022 2410 0002 8609 4722 Mail Restricted Delivery 00) PS Form 3811, July 2015 PSN 7530-02-000-9053 Domestic Re





3825 Mt Carmel Rd. Bryant, AR 72022

#### **GarNat Engineering, LLC**

GNF

P.O. Box 116 Benton, AR 72018

March 10, 2023

Mr. Truett Smith Bryant Planning Coordinator/Planning Commission Secretary 210 SW 3<sup>rd</sup> Street Bryant, AR 72022

Re: Rezone Application – A New Elite Volleyball Academy Gym Parcel Number 840-11661-034

Dear Mr. Smith:

Please allow this letter and following list of enclosures to serve as my application for rezone of the referenced property located near intersection of Bryant Pkwy & Henry Ave. We are seeking a rezone from R-2 to C-2 to build a volleyball academy. It is my desire that this matter be included on the agenda for your April 2023 City of Bryant Planning Commission Meeting.

#### List of Enclosures

- Affidavit
- Rezone Application
- Rezone Public Notice
- Property Survey

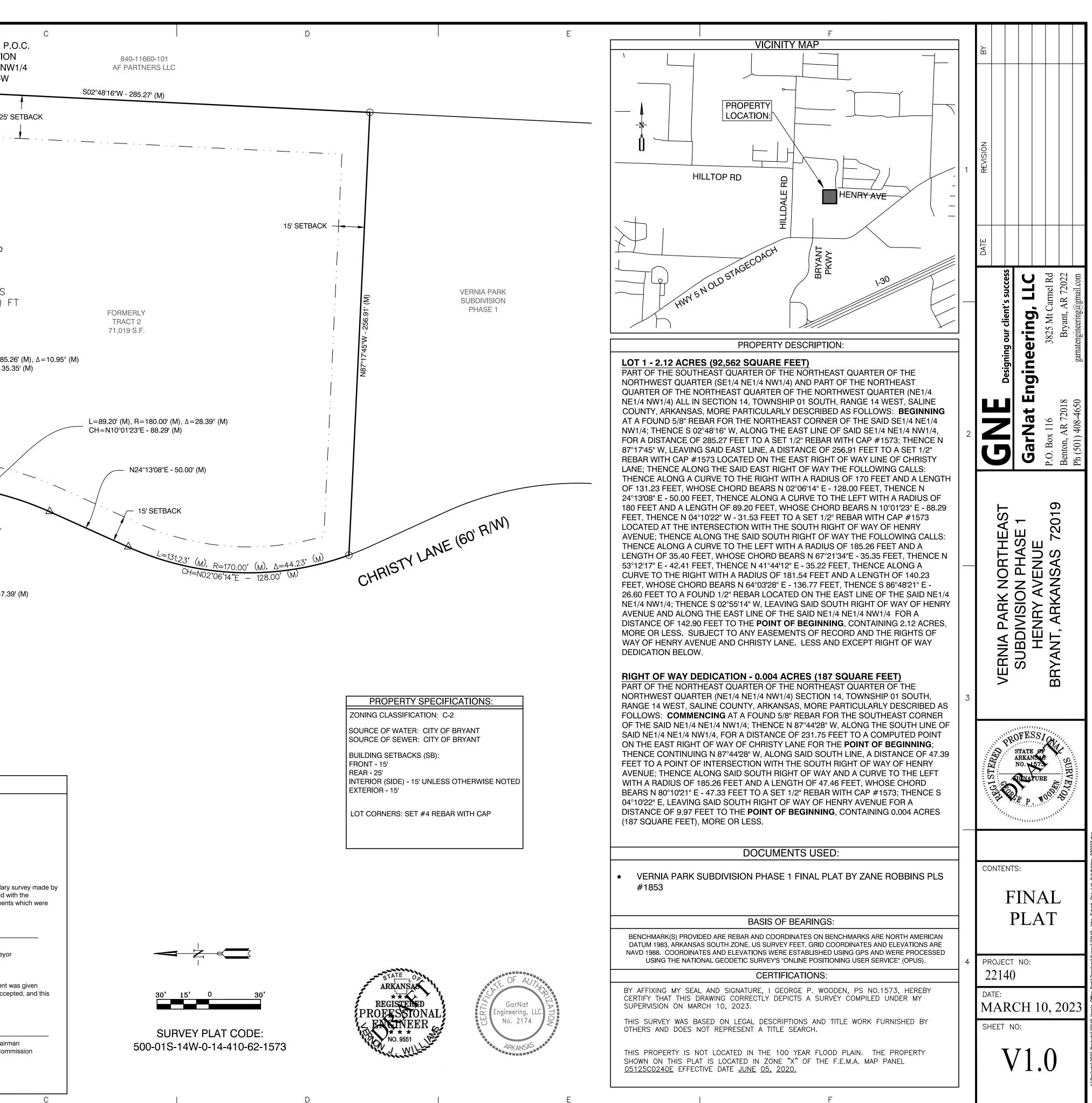
If you have questions or need any additional information, please do not hesitate to contact me.

Sincerely, GarNat Engineering, LLC

Vennon y.

Vernon J. Williams, P.E., President

	D	
' WHITL	840-05520-020 EY JAMES MATTHEW &	P.O.B. LOT DESCRIPTION, RIGHT OF WAY DESCRIPTION
FND 1/2" RBR S02°55'14"W - 1		NE CORNER SE1/4 NE1/4 N SECTION 14, T-01-S, R-14-V
	 · · · · · · ·  · -	
L = 140.22 (M) B = 181	$54'(M) = 44.26^{\circ}(M)$	
CH=N64°03'28"E - 136		
- \\ / · \		
	FORMERLY TRACT 1	
	21,729 S.F. $\hat{\underline{S}}$	LINE TO BE ABANDONED
Py /	23   23	LOT 1
E	V87°44'5	2.12 ACRES 92,562.25 SQ
		L=35.40' (M), R=18
N41°44'12"E - 35.22' (M)		CH=N67°21'34"E - 3
		N04°10'22"W - 31.53' (M)
N53°12'17"E - 42.41' (M)		
L=47.46' (M), R=185.26' (M), $\Delta$ =14.68° (M)		
CH=N80 1021°E - 47.33° (M)		 N04°10'22"W - 9.97' (M)
		RIGHT OF WAY
		DEDICATION 0.004 ACRES
	¥	186.91 SQ FT
		N87°44'28"W - 47
VERNIA I	PARK NORTH	EAST
SUBDI	VISION PHAS	SE 1
F	INAL PLAT	
PLAT CERTIFIC	CATES:	
DEVELOPER: Name: EVA Beal Estate 11 C	CERTIFICATE OF RECORDING:	
Address: P.O. Box 241273		
LING HOUN, AN 12223		
shown and described herein do hereby certify that to hereby lay off, plat and subdivide said real estate	CERTIFICATE OF SURVEYING ACCU	
Signed:	me or under my supervision; that the be description in the deeds cited in the ab	oundary lines shown hereon correspond ove Source of Title; and that all monume
Tanja Eckart EVA Real Estate, LLC		Signed:
·	Duit.	George P. Wooden Registered Land Survey
	CERTIFICATE OF FINAL PLAT APPR	
<u>CY:</u> at correctly represents a survey and a plan made		ission. All of the document is hereby ac
ments shown hereon actually exist and their / shown; and that all requirements of the City of /e been fully complied with.	Date	Signed:
Signed:	Vale	Rick Johnson, Cha Bryant Planning Co
Vernon J. Williams Registered Professional Engineer No. 9551, Arkansas		
1	В	
	PLD 1/2" PBR SQ2"55'14"W - 1  PLD 1/2" PBR  PLD 1/2" PBR  SQ2"55'14"W - 1  PLD 1/2" PBR  L=140,23' (M), R=181 CH=N64'03'28'E - 136  CH=N64'03'28'E - 136  PL=N64'03'28'E - 136  N53'12'17'E - 42.41' (M)  L=47.46' (M), R=185 26' (M), Δ=14.68' (M) CH=N80'10'21''E - 47.33' (M)  PLAT CERTIFIC  PL	



#### NOTICE OF PUBLIC HEARING

A public hearing will be held on Monday 4/10/2023 at 6:00 P.M. at the Bryant City Complex, 210 Southwest 3 Street. City of Bryant. Saline County, for the purpose of public comment on a conditional use request at the site of 3113 Whispering Oak Bryant, AR 72022 A legal description of the property can be obtained by contacting the Bryant Department of Community Development.

Rick Johnson

Chairman Board of Zoning Adjustment City of Bryant



**City of Bryant, Arkansas** Community Development 210 SW 3<sup>rd</sup> Street Bryant, AR 72022 501-943-0943

## **Conditional Use Permit** Application

to completing and signing this form. The Zoning Code is available at <u>www.cityofbryant.com</u> under the Applicants are advised to read the Conditional Use Permit section of Bryant Zoning Code prior Planning and Community Development tab.

Date: 12 10 2022

Applicant or Designee:

Project Location:

Email Address: KellyHuckerSoegmail Address 9020 Chicot Road Phone (501)912-7964 Name Kelly Tucker

Property Address 3113 Whispering Oak Street Bryant, AP 72022 Parcel Number 840-08686-000

Zoning Classification

Address 9020 Chicot Rood, Little Rock, AP72209 Email Address Kellytucker50@gmail.com Property Owner (If different from Applicant): Name Kelly Tucker Phone (501)912-7964

Additional Information:

Legal Description (Attach description if necessary)

whe City of BRY with O Estates Sherwow Lot 12, Block 3,

Description of Conditional Use Request (Attach any necessary drawings or images) Duplex

Proposed/Current Use of Property VaCaN+ lot

# **Application Checklist**

# **Requirements for Submission**

- Letter stating request of Conditional Use and reasoning for request
- Completed Conditional Use Permit Application
- □ Submit Conditional Use Permit Application Fee (\$125)
- Submit Copy of completed Public Notice
- Publication: Public Notice shall be published at least one (1) time fifteen (15) days prior to the public hearing at which the variance will be heard. Once published please provide a proof of publication to the Community Development office.
- the fifteen (15) consecutive days leading up to Public hearing. One (1) sign is required Posting of Property: The city shall provide a sign to post on the property involved for every two hundred (200) feet of street frontage. for
- Submit eight (8) Copies of the Development Plan (Site Plan) showing:
- Location, size, and use of buildings/signs/land or improvements 6
- Location, size, and arrangement of driveways and parking. Ingress/Egress .
- Existing topography and proposed grading
- Proposed and existing lighting
- Proposed landscaping and screening
  - Use of adjacent properties
- Scale, North Arrow, Vicinity Map
- Additional information that may be requested by the administrative official due to unique conditions of the site. .

application will then go before the Development and Review Committee (DRC) for a recommendation to the Planning Commission. A public hearing will be held at this meeting for comments on the Conditional Use. After the public hearing, the Planning Commission will make a decision on the use. information is provided. The applicant will be notified if additional information is required. The Once the application is received, the material will be reviewed to make sure all the required

# Note: that this is not an exhaustive guideline regarding the Conditional Use Permit Process. Additional information is available in the Bryant Zoning Ordinance.

READ CAREFULLY BEFORE SIGNING

1 *Kells Tucker* , do hereby certify that all information contained within this application is true and correct. I further certify that the owner of the property authorizes this proposed application. I understand that I must comply with all City Codes and that it is my responsibility to obtain all necessary permits required.

Kelly Tucker 9020 Chicot Road Little Rock, AR 72209 To: Bryant Development and Review Committee

We are requesting a Conditional Use Permit at the Property located at 3113 Whispering Oak Drive in Bryant Arkansas. We are going to build a 3 bedroom 2 bath duplex at that location. If you need any other information, please call me at 501-912-7964.

Sincerely,

K.

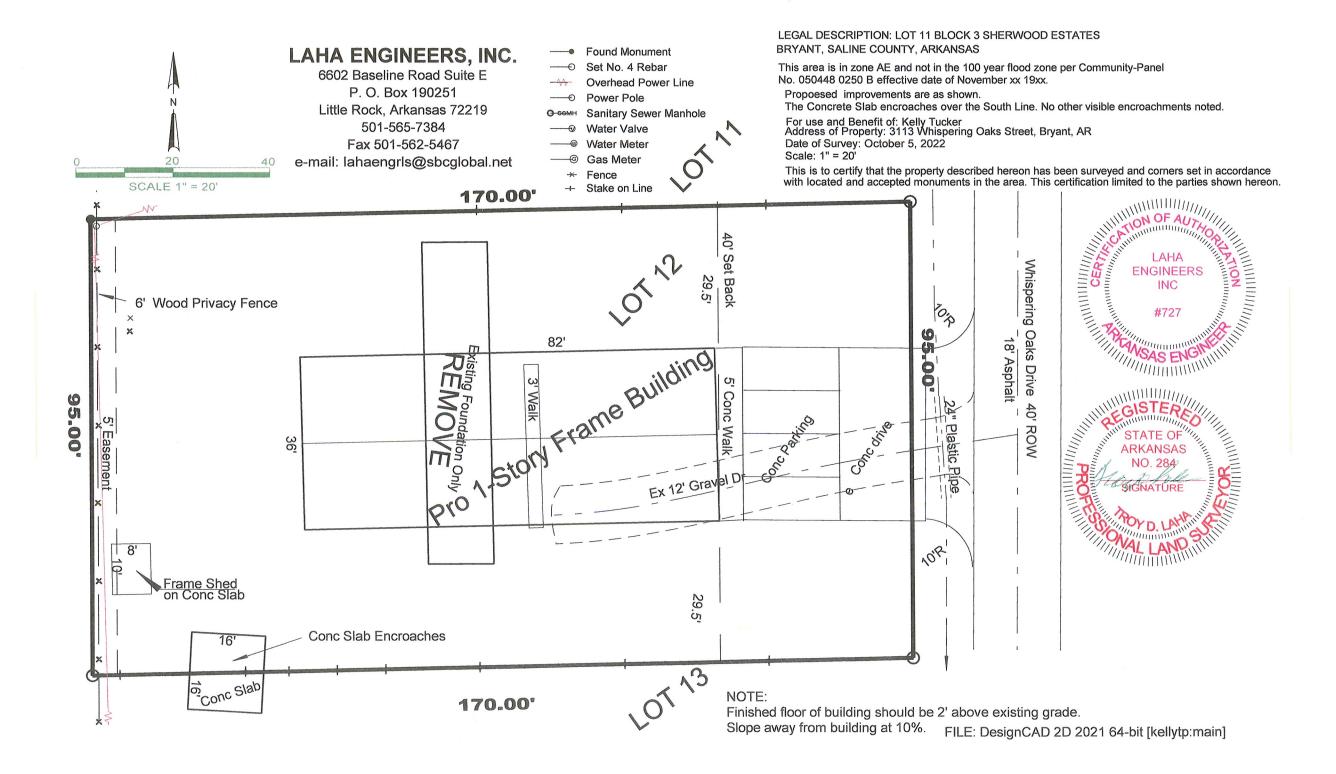
Kelly Tucker

Kellytucker50@gmail.com

## NOLICE OF PUBLIC HEARING

Community Development. tained by contacting the Bryant Department of A legal description of the property can be obsite of 3113 Whispering Oak Bryant, AR 72022. comment on a conditional use request at the ant. Saline County, for the purpose of public Complex, 210 Southwest 3 Street. City of Bry-Ville Ar 6:00 P.M. at the Bryant City A public hearing will be held on Monday,

Rick Johnson City of Bryant City of Bryant Aneximan Board of Zoning Adjustment



## Order Receipt

#### **Saline Courier**

321 N. Market St. Benton, AR 72015

Phone: 501-315-8228

URL: https://www.bentoncourier.com/

GarNat Engineering LLC (28) PO Box 116 Benton, AR 72018

101

Acct #:	0111877	'8		
Phone:	(501)408			
Date:	03/15/20	23		
Ad #:	0015861	2		
Salesperson:	SCL	Ad Taker:	SC5	
	Phone: Date: Ad #:	Phone:         (501)408           Date:         03/15/20	Phone:         (501)408-4650           Date:         03/15/2023           Ad #:         00158612	Phone:       (501)408-4650         Date:       03/15/2023         Ad #:       00158612

1

Class:

Ad Notes:

#### Sort Line: NOTICE OF PUBLIC HEARING A pu

Description	Amount
AVDT LEGAL AFFIDAVIT	4.50
28 Saline Courier 2023-03-18	39.00

Ad Text:	Payment Reference:	
NOTICE OF PUBLIC HEARING		
A public hearing will be held on Monday, April 10, 2023 at 6:00 P.M. at the Bryant City Office Complex, 210 Southwest 3rd Street, City of Bryant, Saline County, for the purpose of public comment on a conditional use request at 520 and 522 Valley View Drive. A legal description of this property can be obtained by contacting the Bryant Department of Community Development.	Total: Tax:	43.50 0.00
Rick Johnson Chairman Board of Zoning Adjustment	Net: Prepaid:	43.50 0.00
City of Bryant	Total Due	43.50

#### AFFIDAVIT

I, <u>Bobby G. Wright</u>, <u>Trustee of the Bobby G. Wright and Mary L. Wright Trust, dated April 9</u>, <u>1999</u> certify by my signature below that I hereby authorize <u>Vernon Williams of GarNat</u> <u>Engineering, LLC</u> to act as the Bobby G. Wright and Mary L. Wright Trust's agent regarding the <u>Conditional Use Application for Lots 89R and 90R of Pikewood Subdivision to Saline County</u>, <u>Arkansas</u>.

Bobby G. Wright

<u>2/8/</u> Date

Trustee Bobby G. Wright and Mary L. Wright Trust

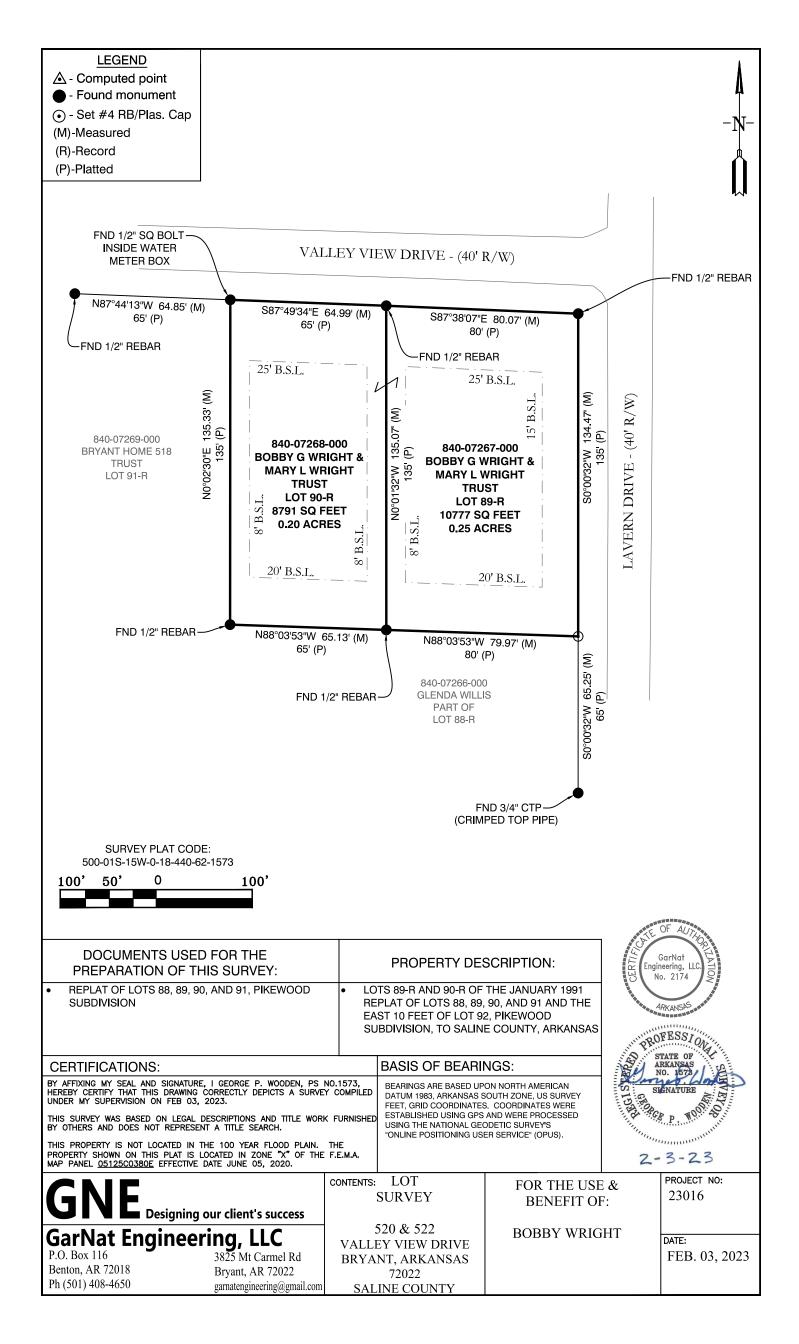
Subscribed and sworn to me a Notary Public on this  $\underline{\mathcal{B}}^{\mathsf{TH}}$  day of <u>FEBRUARY</u>, 2023.

Herryt

Notary Public

My Commission Expires:





#### NOTICE OF PUBLIC HEARING

A public hearing will be held on Monday, March 13, 2023 at 6:00 P.M. at the Bryant City Office Complex, 210 Southwest 3rd Street, City of Bryant, Saline County, for the purpose of public comment on a conditional use request at 520 and 522 Valley View Drive. A legal description of this property can be obtained by contacting the Bryant Department of Community Development.

**Rick Johnson** 

Chairman Board of Zoning Adjustment

City of Bryant

3825 Mt Carmel Rd. Bryant, AR 72022

#### **GarNat Engineering, LLC**

P.O. Box 116 Benton, AR 72018

February 8, 2023

Mr. Truett Smith Bryant Planning Coordinator/Planning Commission Secretary 210 SW 3<sup>rd</sup> Street Bryant, AR 72022

Re: Conditional Use Application – Lots 89R and 90R of Pikewood Subdivision

Dear Mr. Smith:

Please allow this letter and following list of enclosures to serve as my application for conditional use of the referenced lots located at 520 and 522 Valley View Drive. We are seeking conditional use to build duplexes on the property. It is my desire that this matter be included on the agenda for your March 2023 City of Bryant Planning Commission Meeting.

#### List of Enclosures

- Affidavit
- Conditional Use Application
- Conditional Use Application Fees \$250.00
- Conditional Use Public Notice
- Property Survey

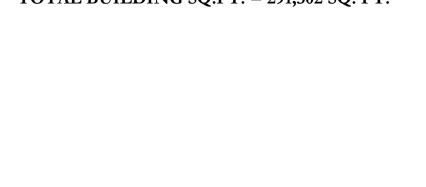
If you have questions or need any additional information, please do not hesitate to contact me.

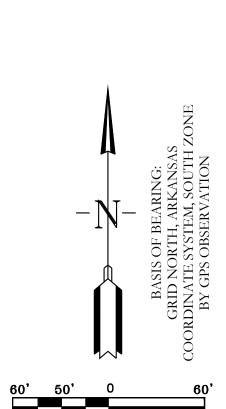
Sincerely, GarNat Engineering, LLC

Venn )

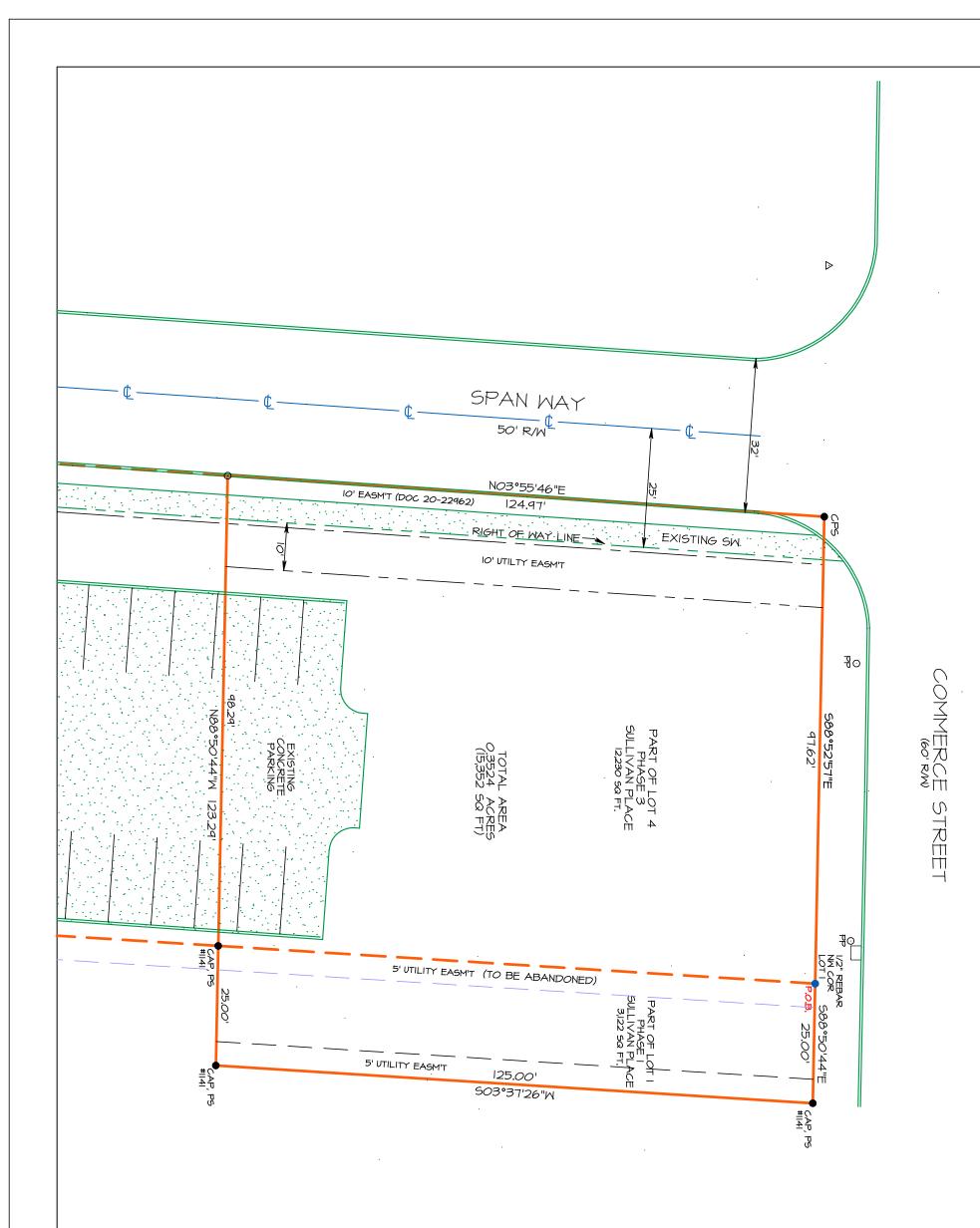
Vernon J. Williams, P.E., President

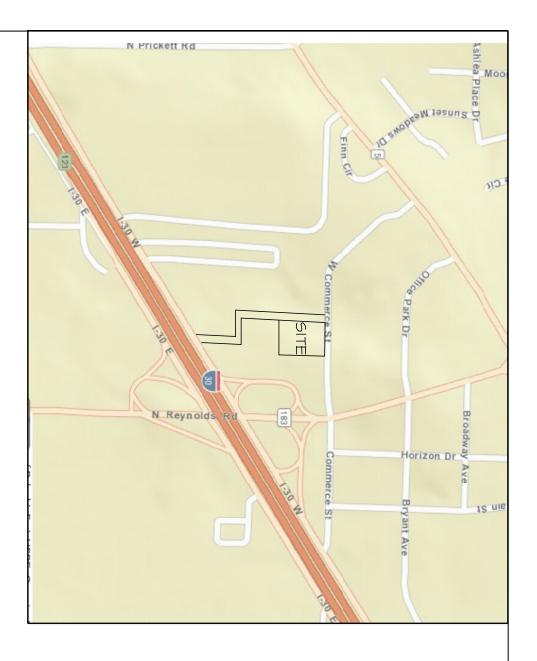






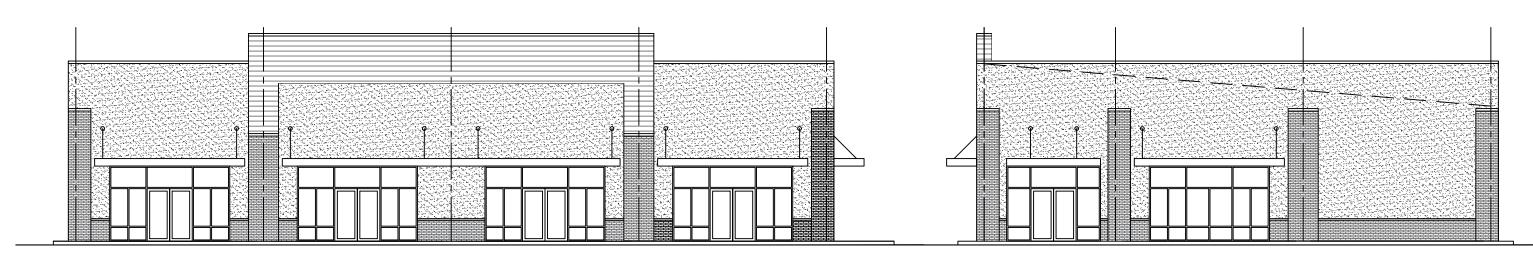
								ions/2022
C.A.D. BY: B.JOHNSON DRAWING NUMBER:						MBER:	2004\Subdivis	
CHECKED BY:						0000	s 2004\	
$\frac{1}{\text{SCALE: 1'' = 60'}} \qquad 22-0800$					-0800	Projects		
14W 0 21 300 62 1762				1762	<:\Land			





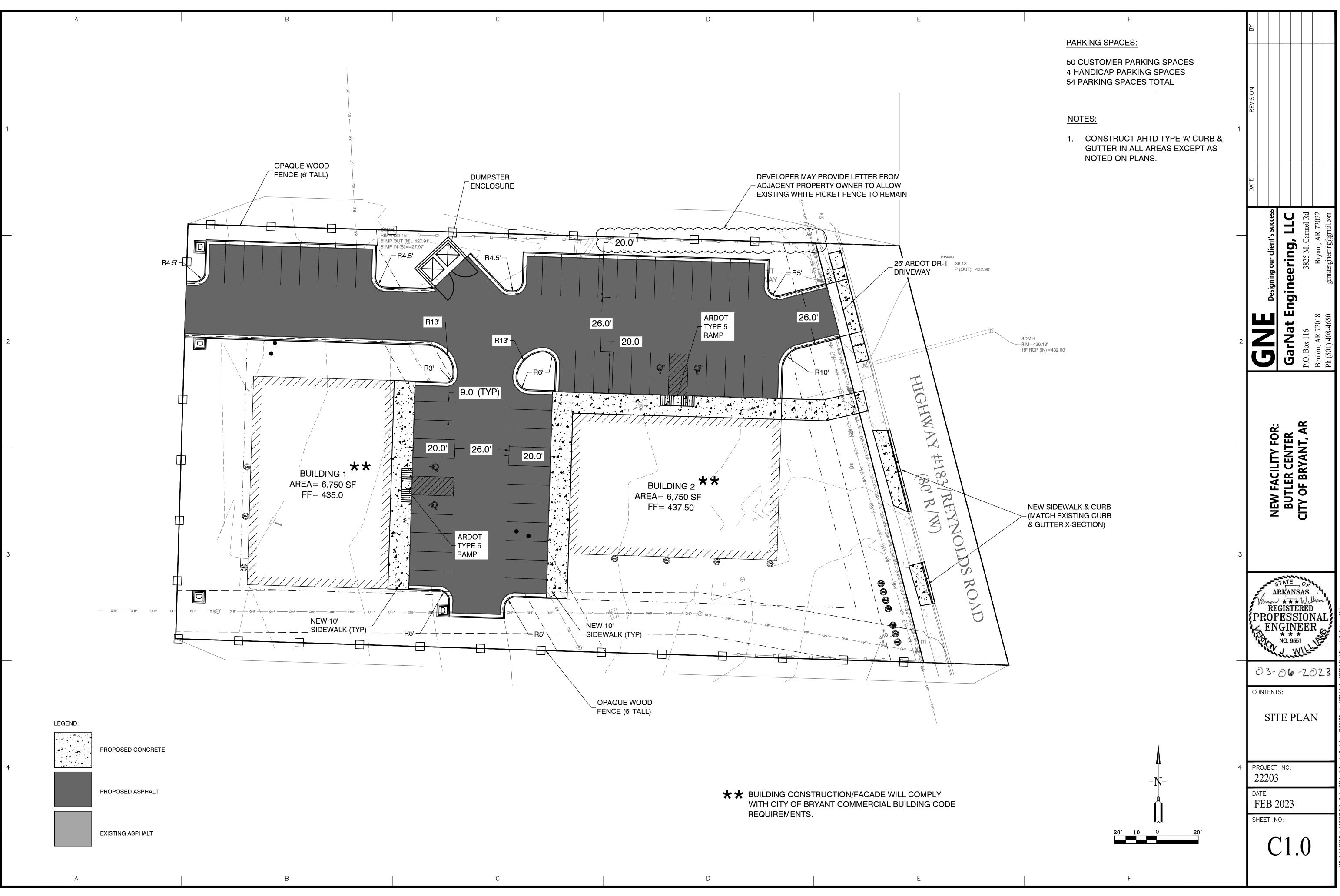
DATE: 3-23-2023 GRAPHIC SCALE 1"=20"	<ul> <li>DESCRIPTION</li> <li>THAT PORTION OF LOT ONE OF THE SULLIVAN PLACE. PHASE I, AND THE THAT PORTION OF LOT 4 OF THE SULLIVAN PLACE. PHASE II, BEING A REPLAT OF LOT 2 OF THE SULLIVAN PLACE PHASE II, A SUBDIVISION OF LAPART OF THE NORTHEAST QUARTER OF THE SULLIVAN PLACE PHASE II, A SUBDIVISION OF A PART OF THE NORTHEAST QUARTER OF THE SULTIVAN PLACE PHASE II, A SUBDIVISION OF LAPART OF THE NORTHEAST QUARTER OF THE SULTIVAN PLACE PHASE II, A SUBDIVISION OF LAPART OF THE NORTHEAST QUARTER OF SAID LOT ONE. THEORY ON PLAT FILED FOR RECORD OCTOBER (6, 2002) AS SAUNE COUNTY DOCUMENT WHERE 2002 TIROSA, DESCRIPTION AS FOLLOWS. BEGINNING AT THE NORTHEAST CORNER OF SAID LOT ONE. THEORY SOUTH 08%5044</li> <li>DISTANCE OF 124.07 FEET, THENCE SOUTH 08%571" EAST, A DISTANCE OF TIDSO.</li> <li>SURVEYORS CERTIFICATION</li> <li>NLESS SPECIFICATION</li> <li>NLESS SPECIFICATIONS, OR THE KISTINGE OR LESS.</li> <li>STATEMENT IS MORE CONFINING CORFERING NEEDS THE EXEMPTION OR OVERATE, NOT NIESS OF THE SUBJECT TO SUBJECT TO SUCH FACT THE USE OR DEPLACEMENT FACT. TRACT, THAT WE SUBJECT TO SUCH FACT THE USE OR DEPLACEMENT OF THE TRACT, TRACT, THAT WE SUBJECT TO SUCH FACT THE USE OR DEPLACEMENT OF THE TRACT, TRACT, THE NOT BERGENTS RESTRICTIVE COMMUNICING AND RESTRICTIONS, AND PARAMINE AND DERVISION ON THIS DAY.</li> </ul>	Certificate of Recording This document, Number, Filed for Record, 20, In Plat Book Page LERK	PURSUANT TO THE CITY OF BRYANT SUBDIVISION RULES AND REGULATIONS, THIS DOCUMENT WAS GIVEN APPROVAL BY THE BRYANT PLANNIG COMMISSION AT A METTING HELD 20 ALL OF THE DOCUMENT IS HEREBY ACCEPTED, AND THIS CERTIFICATE EXECUTED UNDER THE AUTHORITY OF SAID RULES AND REGULATIONS. DATE OF EXECUTION BRYANT PLANNING COMMISSION	BY:, ARKANSAS PROFESSIONAL SURVEYOR NO. 1141, DATE CERTIFICATE OF FINAL PLAT APPROVAL:	BRYANT HOTEL INVESTM POSED PLAT CORRECTLY PRES MARCH 16, 2023; THAT THE BOU HE DEEDS CITED IN THE ABOVE ( PLACED ON THE PROPERTY AR	Certificate of owner Me, the undersigned, owners of the real estate shown and described herein do hereby Certify that we have laid off, platted and subdivided, and do hereby lay off, plat and Subdivide said real estate in accordance with the plat.	NAME OF SUBDIVIDER: BRYANT HOTEL INVESTMENTS, LLC 6733 AUSTIN BAY COURT NLR, AR. CURRENT ZONING: C2	OWNER OF RECORD: BRYANT HOTEL INVESTMENTS, LLC 6733 AUSTIN BAY COURT NLR, AR. 0°16/47"	SOURCE OF TITLE: 2020-9437, 2020-25476
-----------------------------------------	----------------------------------------------------------------------------------------------------------------------------------------------------------------------------------------------------------------------------------------------------------------------------------------------------------------------------------------------------------------------------------------------------------------------------------------------------------------------------------------------------------------------------------------------------------------------------------------------------------------------------------------------------------------------------------------------------------------------------------------------------------------------------------------------------------------------------------------------------------------------------------------------------------------------------------------------------------------------------------------------------------------------------------------------------------------------------------------------------------------------------------------------------------------------------------------------------------------------------------------------------------------------------------------------------------------------------------------------------------------------------------------------------------------------------------------------------------------------------------------------------------------------------------------------------------------------------------------------------------------------------------------------------------------------------------------------------------------------------------------------------------------------------------------------------------------------	-------------------------------------------------------------------------------------------------------	--------------------------------------------------------------------------------------------------------------------------------------------------------------------------------------------------------------------------------------------------------------------------------------------------------------------------------------------	----------------------------------------------------------------------------------------------	-------------------------------------------------------------------------------------------------------------------------------------------------	------------------------------------------------------------------------------------------------------------------------------------------------------------------------------------------------------------------------------------------------------------------	--------------------------------------------------------------------------------------------------------------	-------------------------------------------------------------------------------------------------	----------------------------------------





SCHEME #2 -









#### WARRANTY BOND PROCEDURES

For Stormwater Infrastructure Public & Private

These procedures are applicable to Stormwater Infrastructure that is to be dedicated to the public and maintained by the City of Bryant and for Private Stormwater Infrastructure that will be connected to overall City of Bryant Stormwater Infrastructure.

In accordance with Ordinance No. 2019-32 Article V., The City of Bryant Stormwater Department will require a Maintenance Warranty Bond as part of the process for approving Stormwater Infrastructure. The purpose of the bond is to cover the cost of correcting deficiencies not addressed by the developer during the warranty period and to insure no adverse effects will occur to the overall function of the City of Bryant Stormwater Infrastructure.

#### ORDINANCE 2019-32 ARTICLE V. STORMWATER INFRASTRUCTURE WARRANTY BOND.

- 1. Stormwater Infrastructure Warranty Bond. A one year maintenance bond against defects in workmanship shall be required by the Administrative Authority for any portion of the stormwater management facilities privately owned or stormwater management improvements dedicated to the city, said maintenance bond is to be provide by cashier's check, irrevocable letter of credit or acceptable surety authorized to do business in the State of Arkansas. All forms of maintenance bonds shall be subject to approval by the Administrative Authority. The value of the bond shall be an amount equal to 100% of the value of the privately owned stormwater management facilities or stormwater system improvements being privately owned or dedicated to the city. A cost list must be provide to prove and verify the amount of the maintenance bond. The cost list shall include cost of stormwater infrastructure construction and components (piping, weirs, spillway structures, junction boxes, trickle channels, inlets, grates, riprap and site stabilization).
- 2. **Procedurals.** These procedures are applicable to Stormwater Infrastructure that is to be dedicated to the public and maintained by the City of Bryant and for Private Stormwater Infrastructure that will be connected to overall City of Bryant Stormwater Infrastructure.

In accordance with Ordinance No. 2019-32 Article V., City of Bryant Stormwater Department will require a Maintenance Warranty Bond as part of the process for approving Stormwater Infrastructure. The bond will be equal to 100% of the cost of construction of the Stormwater Infrastructure System at the time of completion of the Stormwater Infrastructure System. The purpose of the bond is to cover the cost of correcting deficiencies not addressed by the developer during the warranty period and to insure no adverse effects will occur to the overall function of the City of Bryant Stormwater Infrastructure.

**3. Determining the Maintenance Warranty Bond Amount.** During the final inspection process, the City of Bryant Stormwater Department will verify and approve the Warranty Bond estimate for all Stormwater Infrastructure within the proposed unit using:

- (a) The Warranty Bond cost list estimate shall be presented to the City of Bryant Stormwater Department by formal letter. The formal letter shall include project name, developer contact information and "Cost List for Construction of Stormwater Infrastructure Components" including but not limited to piping, weirs, spillway structures, junction boxes, trickle channels, riprap, inlets, grates, weirs and site stabilization;
- (b) The Bond amount will need to be re-evaluated if more than 18 months have passed from the time of the estimate review to the time of providing the bond to the City of Bryant Stormwater Department;
- 4. Submitting the bond to the city. After requesting a final inspection of the Stormwater Infrastructure and approval of completion by the City of Bryant Stormwater Department, the developer must provide the City of Bryant Stormwater Department with a bond equal to amount determined in Article V. Section 3. of this document. The Bond must be for a period of 12 months and be a financial guarantee in the form of a bond, letter of credit, or trust agreement executed by a surety company authorized to do business in the State of Arkansas. The Bond must be payable to the City of Bryant Public Works Department, conditioned that the developer will maintain the Stormwater Infrastructure in accordance with the Stormwater Management Manual Ordinance No. 2019-31 and the Stormwater Management Ordinance No. 2019-32.
- 5. Warranty period. After the Stormwater Infrastructure construction passes the final inspection and the one year warranty bond is received, the one year maintenance warranty period will begin. The one-year warranty period will start on the date the Maintenance Warranty Bond is received and accepted. There shall be no separate warranty period start dates for Stormwater Infrastructure within a single unit.
- 6. Follow-up inspection. The City of Bryant Stormwater Department will conduct a follow-up inspection within the tenth month of the warranty period but in no event any later than two months prior to the bond expiring. The City of Bryant Stormwater Department will issue a punch list of deficiencies that will be sent to the developer or contractor for the unit. If no deficiencies are found and camera video passes inspection, release of the bond will proceed as set out and as listed in Article V. Section 10 of this document.
- 7. Correcting Deficiencies and Camera Video. The developer must contact the City of Bryant Stormwater Department at least 24 hours before correcting any decencies or performing camera video. The developer shall also camera all stormwater infrastructure to ensure that there is no sediment laden infrastructure. Upon notification by the developer that all deficiencies have been corrected and camera video has been completed, the City of Bryant Stormwater Department will re-inspect to verify compliance with correction of deficiencies and reviewing the camera video to assure the stormwater infrastructure is not sediment laden or defective.
- 8. Calling in the bond. If the developer does not contact the City of Bryant Stormwater Department, deficiencies have not been corrected and the stormwater infrastructures has not been camera videoed by the end of the 11th month or one (1) month prior to the expiration of the Bond, the City of Bryant Stormwater Department will prepare an estimate and list of work to be done to bring the stormwater infrastructure into compliance. The City of Bryant Stormwater Department will contact the bonding agency to submit the cost estimates for correcting the deficiencies.
- **9. Requesting Acceptance.** Once all deficiencies have been corrected, the City of Bryant Stormwater Department will prepare the paperwork for the Stormwater Infrastructure within the unit accepted for maintenance by the City of Bryant 'if dedicated', or paperwork will be prepared to release the bond if infrastructure is a private unit.

10. Bond Release. The Bond will be released once the City of Bryant has accepted the Stormwater Infrastructure for maintenance 'if dedicated', and an acceptance letter has been written by the City of Bryant Public Works. If all compliance has been met with a private Stormwater Infrastructure Unit(s) then the City of Bryant Stormwater Department shall contact the developer by formal letter and release the bond. No partial release of the Bond will be allowed at any time.

#### ATTENTION: DO NOT FILL OUT INFORMATION BELOW UNTIL YOU ARE PRESENT WITH A NOTARY PUBLIC. (THIS DOCUMENT MUST BE NOTARIZED)

By filling out the information below, signing and dating, you are hereby acknowledging that you have read, understand and agree to adhere to the Stormwater Infrastructure Warranty Bond Procedures and Processes listed in this document. You the applicant are hereby responsible for upholding, without limitation, the Stormwater Infrastructure Warranty Bond Procedures.

Butler Center Name of Project Site/Addition Butler Michael Applicant Name Applicant Name (Print) (Signature) Butler Wealth Capital, LLC 6. Creekwood Coust, Little Rock, AR72223 Applicant Mailing Address **Applicant Business Name** Notarization State of ARKANSAS County of SALINE Subscribed and sworn before me, a Notary Public, on this 17 day of MARCH, 2023 02-05-2031 My commission expires: Signature of Notary

Notary Seal Stamp Here:

GEORGE P. WOODEN
Notary Public-Arkansas
Salin,e County
My Commission Expires 02-05-2031
Commission # 12714343

#### **New Facility For: Butler Center 1109 N Reynolds Road** Bryant, AR 72022

#### **STORM WATER MAINTENANCE PLAN**

The Butler Center owner will be responsible for the inspection and maintenance of the stormwater detention pond located on its.

Inspections are to be scheduled as directed in this document. All documentation on scheduled inspections, dates of inspections, and maintenance completed shall be retained by the Butler Center owner for a period of three years.

#### **DETENTION PIPES**

Annual Maintenance (as applicable):

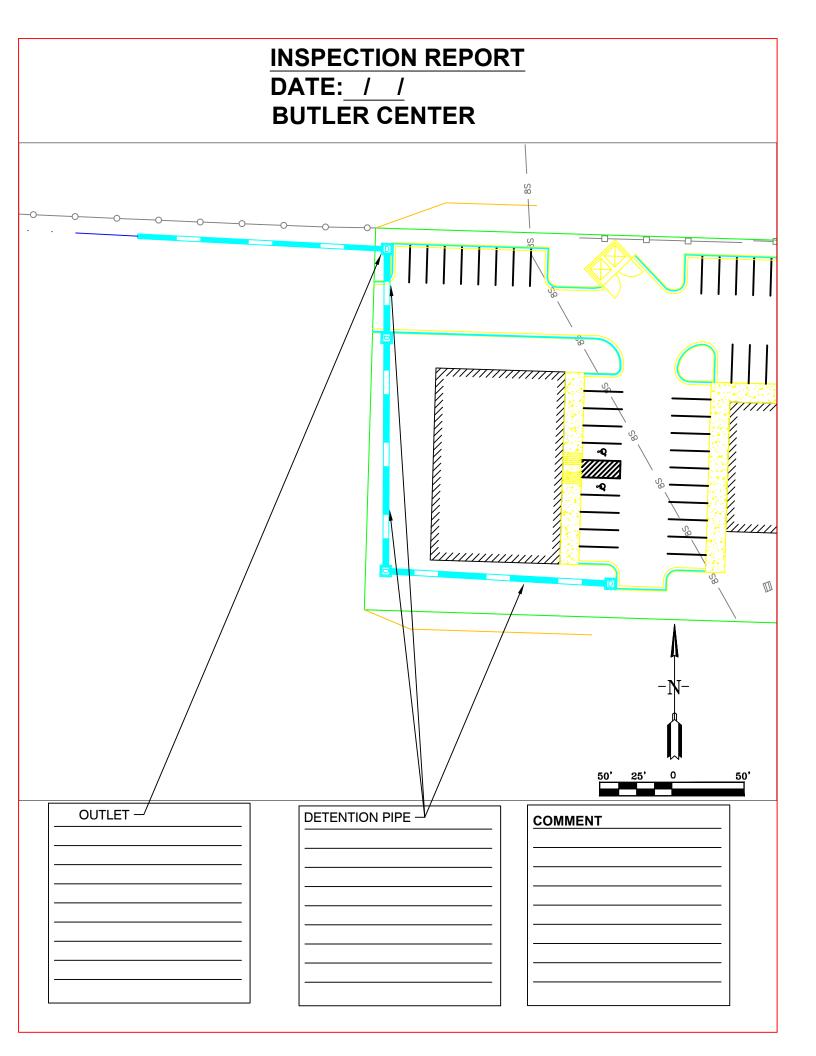
[] Check pipes for sediment in-fill, clean when necessary

[] Check outlets for clogging with trash or dead vegetation, clean when necessary

Michael Butler

Butler Wealth Capital, LLC

<u>3-147-23</u> date



### SITE WITH AUTOMATIC COVERAGE (LESS THAN 5 ACRES) CONSTRUCTION SITE NOTICE

FOR THE Arkansas Department of Environmental Quality (ADEQ) Storm Water Program

#### **NPDES GENERAL PERMIT NO. ARR150000**

The following information is posted in compliance with **Part I.B.8.A** of the ADEQ General Permit Number **ARR150000** for discharges of stormwater runoff from sites with automatic coverage. Additional information regarding the ADEQ stormwater program may be found on the internet at:

Permit Number	ARR150000
Contact Name: Phone Number:	Michael Butler 870-703-3807
Project Description (Name, Location, etc.): Start Date: End Date: Total Acres:	New Facility for Butler Center, Boyant, Af
Location of Stormwater Pollution Prevention Plan:	Mailbox on Site

www.adeq.state.ar.us/water/branch\_npdes/stormwater

For Construction Sites Authorized under **Part I.B.6.A** (Automatic Coverage) the following certification must be completed:

I \_\_\_\_\_\_\_\_ (Typed or Printed Name of Person Completing this Certification) certify under penalty of law that I have read and understand the eligibility requirements for claiming an authorization under Part I.B.2. of the ADEQ General Permit Number ARR150000. A stormwater pollution prevention plan has been developed and implemented according to the requirements contained in Part II.A.2.B & D of the permit. I am aware there are significant penalties for providing false information or for conducted unauthorized discharges, including the possibility of fine and imprisonment for knowing violations.

Signature and Title

Date

Stormwater Pollution Prevention Plan (SWPPP) for Construction Activity for Small Construction Sites

#### National Pollutant Discharge Elimination System (NPDES) General Permit # ARR150000

Prepared for: New Facility For Butler Center

Date: 03/17/2023

Prepared by: GarNat Engineering, LLC

Revised date: 10/20/2016

#### Table of Contents New Facility for: Butler Center Bryant, Arkansas

SWPPP for Construction Activity for Small Construction Sites

Appendix A- ARR150000 Inspection Form

SWPPP Figures

New Facility for: Butler Center Erosion Control Plan

AHTD Standard Drawings:

TEC-1 – Temporary Erosion Control Devices

TEC-4 – Temporary Erosion Control Devices

NPDES ARR150000

Project Name and Location: New Facility for Butter Center, 1109 N	Reynolds Rd, Branti AR.
Property Parcel Number (Optional): 840-14297-000	
Operator Name and Address:	

- A. Site Description
  - a. Project description, intended use after NOI is filed: <u>Commercial development</u> of a <u>Chiropractic</u> Clinic and parking lot.
  - b. Sequence of major activities which disturb soils: <u>Clearing & grubbing</u>, earthwork, draingge structure, utilities
  - c. Total Area: 1.69 Ac. Disturbed Area: 1.51 Ac.

#### B. Responsible Parties

Be sure to assign all SWPPP related activities to an individual or position; even if the specific individual is not yet known (i.e. contractor has not been chosen).

Individual/Company	Phone Number	Service Provided for SWPPP (i.e., Inspector, SWPPP revisions,
individual/ company	r none Number	
		Stabilization Activities, BMP
		Maintenance, etc.)
Michael Butler	870-703-3807	

#### C. Receiving Waters

- a. The following waterbody (or waterbodies) receives stormwater from this construction site: Unnamed tributaries of Hurricane Creek

c. Ultimate Receiving Water:

Red River Ouachita River

White River
St. Francis River
Mississippi River

- D. Site Map Requirements (Attach Site Map):
  - a. Pre-construction topographic view;

Stormwater Pollution Prevention Plan for Construction Activity ARR150000

- b. Direction of stormwater flow (i.e., use arrows to show which direction stormwater will flow) and approximate slopes anticipated after grading activities;
- c. Delineate on the site map areas of soil disturbance and areas that will not be disturbed under the coverage of this permit;
- d. Location of major structural and nonstructural controls identified in the plan;
- e. Location of main construction entrance and exit;
- f. Location where stabilization practices are expected to occur;
- g. Locations of off-site materials, waste, borrow area, or equipment storage area;
- h. Location of areas used for concrete wash-out;
- i. Location of all surface water bodies (including wetlands) with associated natural buffer boundary lines. Identify floodplain and floodway boundaries, if available;
- j. Locations where stormwater is discharged to a surface water and/or municipal separate storm sewer system if applicable,
- k. Locations where stormwater is discharged off-site (should be continuously updated);
- I. Areas where final stabilization has been accomplished and no further construction phase permit requirements apply;
- m. A legend that identifies any erosion and sediment control measure symbols/labels used in the site map and/or detail sheet; and
- n. Locations of any storm drain inlets on the site and in the immediate vicinity of the site.
- E. Stormwater Controls
  - a. Initial Site Stabilization, Erosion and Sediment Controls, and Best Management Practices:
    - i. Initial Site Stabilization: Prion to starting cleaning activities.
    - the BMP's shown on the Frieding Contral Plan will be installed.

ii. Erosion and Sediment Controls: Enosion and sediment controls and shown on the enorion control plan, They will be constructed per AHTD standard details

- iii. If periodic inspections or other information indicates a control has been used inappropriately or incorrectly, the operator will replace or modify the control for site situations: KYes No If No, explain: \_\_\_\_\_
- iv. Off-site accumulations of sediment will be removed at a frequency sufficient to minimize off-site impacts: XYes No

Stormwater Pollution Prevention Plan for Construction Activity ARR150000

.

Page 3

	If No, explain:	(	
v.	Sediment will be removed from sediment traps or sedimentation ponds when design capacity has been reduced by 50%: Yes No If No, explain:		
vi.	Litter, construction debris, and construction chemicals exposed to stormwater shall be prevented from becoming a pollutant source for stormwater discharges: Yes No If No, explain:		
vii.	Off-site material storage areas used solely by the permitted project are being covered by this SWPPP: Yes No (hand one one one of the such If Yes, explain additional BMPs implemented at off-site material storage area:	(siles)	
i. topsoil and se will be nece	zation Practices Description and Schedule: <u>As soon as practical, the contraction</u> <u>ed the distumbed area</u> with a perennuid vegetation, <u>e ded or preguined to extabilize the 80% contrage of</u> Are buffer areas required? <u>Yes</u> No If Yes, are buffer areas being used? <u>Yes</u> No If No, explain why not:	will spread Vegetation Penerybiol Veget	\ ۲۱
	If Yes, describe natural buffer areas:		
iii.	A record of the dates when grading activities occur, when construction activities temporarily or permanently cease on a portion of the site, and when stabilization measures are initiated shall be included with the plan Yes No If No, explain:		
iv.	Deadlines for stabilization: 1. Stabilization procedures will be initiated 14 days after construction activity temporarily ceases on a portion of the site. 2. Stabilization procedures will be initiated immediately in portions		

of the site where construction activities have permanently ceased.

Stormwater Pollution Prevention Plan for Construction Activity ARR150000

Page 4

- c. Structural Practices
  - i. Describe any structural practices to divert flows from exposed soils, store flows, or otherwise limit runoff and the discharge of pollutants from exposed areas of the site: BMPS shown on the energian contract penn will be used to limit sediment from learly provide cite

ii. Describe Velocity Dissipation Devices: \_\_\_\_

- iii. Sediment Basins:
  - Are 10 or more acres draining to a common point? Yes No Is a sediment basin included in the project? Yes No

If Yes, what is the designed capacity for the storage?

3600 cubic feet per acre = : \_\_\_\_\_

or

10 year, 24 hour storm = :\_\_\_\_\_ Other criteria were used to design basin: \_\_\_\_\_

If No, explain why no sedimenta	tion basin was include	ed and
describe required natural buffer	areas and other contr	rols
implemented instead: <u>Nat</u>	appropriate	for these
prone ct.	*	

- F. Other Controls
  - a. Solid materials, including building materials, shall be prevented from being discharged to Waters of the State: 🙀 Yes 🦳 No
  - b. Off-site vehicle tracking of sediments and the generation of dust shall be minimized through the use of:

A stabilized construction entrance and exit

Vehicle tire washing Other controls, describe: <u>\* See below</u>

- c. Temporary Sanitary Facilities: <u>A portable foiled will be provided</u>. The location is shown on the Errosion control Plan.
- The norad adjacent to the properly will be swept to remove all side vehicle lacks. Disturbed arreas will be Revised date: 10/20/2016 watered during construction.

Stormwater Pollution Prevention Plan for Construction Activity ARR150000

- d. Concrete Waste Area Provided:
  - Yes
  - No. Concrete is used on the site, but no concrete washout is provided. Explain why: \_\_\_\_\_

N/A, no concrete will be used with this project

e. Fuel Storage Areas, Hazardous Waste Storage, and Truck Wash Areas:

## G. Non-Stormwater Discharges

- a. The following allowable non-stormwater discharges comingled with stormwater are present or anticipated at the site:
  - Fire-fighting activities;

Fire hydrant flushings;

Water used to wash vehicles (where detergents or other chemicals are not used) or control dust in accordance with Part II.A.4.H.2;

Potable water sources including uncontaminated waterline flushings; Landscape Irrigation;

Routine external building wash down which does not use detergents or other chemicals;

Pavement wash waters where spills or leaks of toxic or hazardous

materials have not occurred (unless all spilled materials have been removed) and where detergents or other chemicals are not used;

Uncontaminated air conditioning, compressor condensate (See Part I.B.12.C of the permit);,

Uncontaminated springs, excavation dewatering and groundwater (See Part I.B.13.C of the permit);

Foundation or footing drains where flows are not contaminated with process materials such as solvents (See Part I.B.13.C of the permit);

b. Describe any controls associated with non-stormwater discharges present at the

site: BMP's shown on the Errosian Control plan will also be Utilized to prevent sedimentation from leaving site during Comphrise children.

H. Applicable State or Local Programs: The SWPPP will be updated as necessary to reflect any revisions to applicable federal, state, or local requirements that affect the stormwater controls implemented at the site. Yes No

## I. Inspections

a. Inspection frequency:

Every 7 calendar days

or

At least once every 14 calendar days and within 24 hours of the end of a storm even 0.25 inches or greater (a rain gauge must be maintained on-site) Stormwater Pollution Prevention Plan for Construction Activity ARR150000

b. Inspections:

or

Completed inspection forms will be kept with the SWPPP.

ADEQ's inspection form will be used (See Appendix B)

A form other than ADEQ's inspection form will be used and is attached (See inspection form requirements Part II.A.4.L.2)

- c. Inspection records will be retained as part of the SWPPP for at least 3 years from the date of termination.
- d. It is understood that the following sections describe waivers of site inspection requirements. All applicable documentation requirements will be followed in accordance with the referenced sections.
  - i. Winter Conditions (Part II.A.4.L.4)
  - ii. Adverse Weather Conditions (Part II.A.4.L.5)
- J. Maintenance:

The following procedures to maintain vegetation, erosion and sediment control measures and other protective measures in good, effective operating condition will be followed:  $\underline{\qquad}$ 

Any necessary repairs will be completed, when practicable, before the next storm event, but not to exceed a period of 3 business days of discovery, or as otherwise directed by state or local officials.

#### K. Employee Training:

The following is a description of the training plan for personnel (including
contractors and subcontractors) on this project: Openator will submit
proof of training to evancer Engeneon will preduide
additional training at meanined to ensure that
SWPPP is proporty implemented.

\*\*Note, Formal training classes given by Universities or other third-party organizations are not required, but recommended for qualified trainers; the permittee is responsible for the content of the training being adequate for personnel to implement the requirements of the permit.

\* Built up sediment will be removed from silt fencing when it has reached 1/3 of the height of the fence. Silt fences will be inspected for the depth of sediment, tears, foloric attachment to the fence points, and to see that the fence points are firming in the ground. Temporcarry and the fence points are firming in the ground. Temporcarry and permanent seeding will be impected for base spots, washouts, and healthy growth. Entrance will be inspected for seeiment healthy growth. Entrance will be impected for seeiment healthy growth. Stormwater Pollution Prevention Plan for Construction Activity ARR150000

Certification

"I certify under penalty of law that this document and all attachments such as Inspection Form were prepared under my direction or supervision in accordance with a system designed to ensure that qualified personnel properly gather and evaluate the information submitted. Based on my inquiry of the person or persons who manage the system, or those persons directly responsible for gathering the information, the information submitted is, to the best of my knowledge and belief, true, accurate, and complete. I am aware that there are significant penalties for submitting false information, including the possibility of fine and imprisonment for knowing violations."

Signature of Responsible or Cognizant Official:

Title:\_\_\_\_\_

Date: \_\_\_\_\_

# **ARR150000** Inspection Form

Appendix A

Inspector Name:	Date of Inspection:		
Inspector Title:			
Date of Rainfall:	Duration of Rainfall:		
Days Since Last Rain Event: days	Rainfall Since Last Rain Event: inches		
Description of any Discharges During Inspection:			

Location of Discharges of Sediment/Other Pollutant (specify pollutant & location):

Locations in Need of Additional BMPs: \_\_\_\_\_

Information on Location of Construction Activities

Location	Activity	Activity	Activity	Stabilization	Stabilization
	Begin Date	Occuring	Ceased	Initiated Date	Complete
		Now (y/n)?	Date		Date

### Information on BMPs in Need of Maintenance

Location	In Working Order?	Maintenance Scheduled Date	Maintenance Completed Date	Maintenance to be Performed By

Changes required to the SWPPP: \_\_\_\_\_


Reasons for changes: \_\_\_\_\_

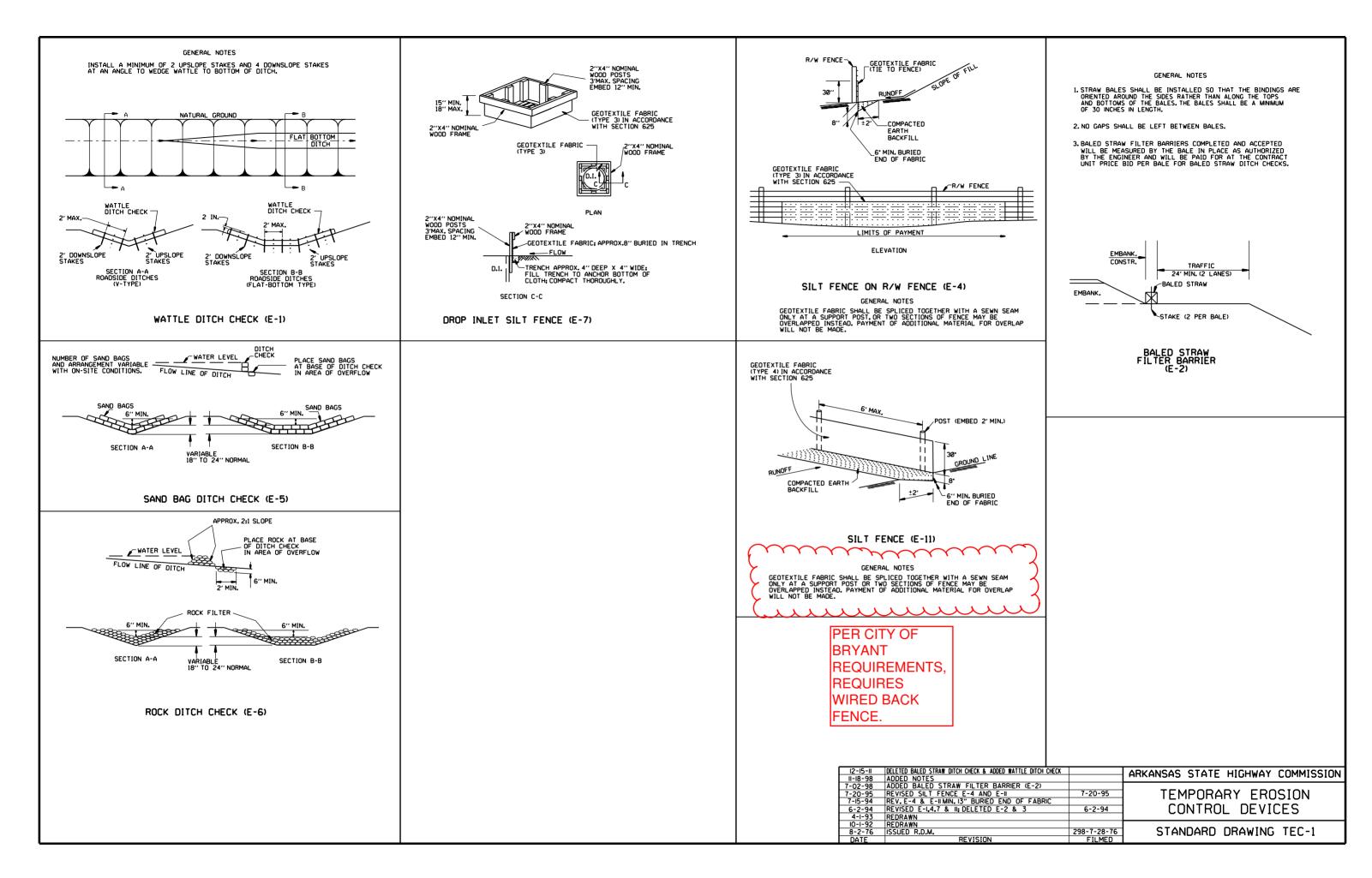
SWPPP changes completed (date): \_\_\_\_\_

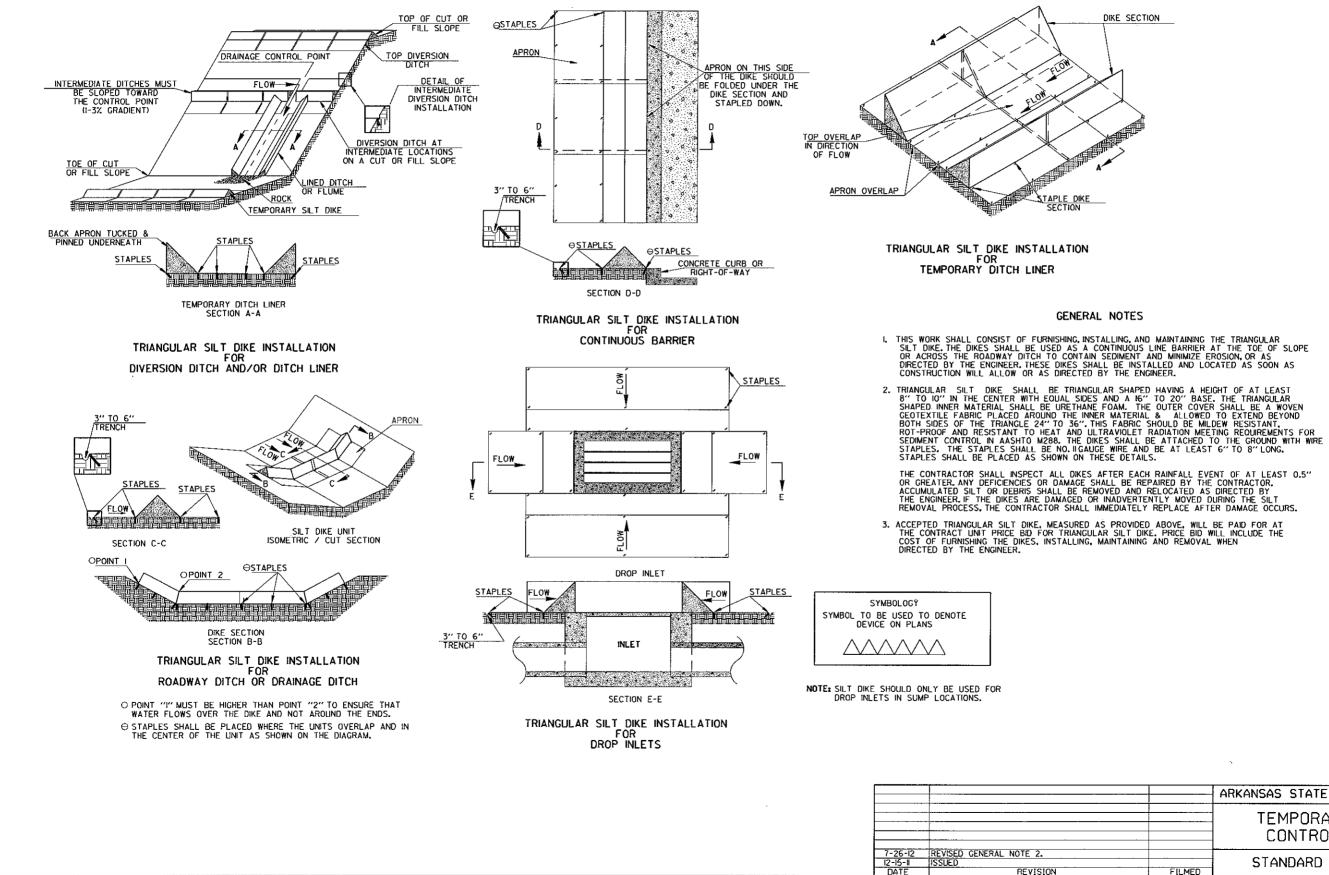
"I certify under penalty of law that this document and all attachments such as Inspection Form were prepared under my direction or supervision in accordance with a system designed to ensure that qualified personnel properly gather and evaluate the information submitted. Based on my inquiry of the person or persons who manage the system, or those persons directly responsible for gathering the information, the information submitted is, to the best of my knowledge and belief, true, accurate, and complete. I am aware that there are significant penalties for submitting false information, including the possibility of fine and imprisonment for knowing violations."

Signature of Responsible or Cognizant Official: Date:

Title:







	ARKANSAS STATE HIGHWAY COMMISSION
	TEMPORARY EROSION CONTROL DEVICES
FILMED	STANDARD DRAWING TEC-4

Permit No. ARR150000

## AUTHORIZATION TO DISCHARGE STORMWATER UNDER THE NATIONAL POLLUTANT DISCHARGE ELIMINATION SYSTEM AND THE ARKANSAS WATER AND AIR POLLUTION CONTROL ACT

In accordance with the provisions of the Arkansas Water and Air Pollution Control Act (Ark. Code Ann. 8-4-101 et seq.), and the Clean Water Act (33 U.S.C. 1251 et seq.), an

## Operator of Facilities with Stormwater Discharges Associated with Construction Activity

is authorized to discharge to all receiving waters except as stated in Part I.B.11 (Exclusions).

For large construction sites that are eligible for coverage under this General Permit (GP), the Arkansas Department of Energy and Environment - Division of Environmental Quality (DEQ), Office of Water Quality will provide a Notice of Coverage (NOC) with tracking permit number which starts with ARR15 and a copy of the permit to the facility. The cover letter includes the DEQ's determination that a facility is covered under the GP and may specify alternate requirements outlined in the permit.

Small construction sites that are eligible for coverage under this GP will be considered to have automatic coverage under this GP and must follow the permit requirements outlined in Condition 6 of Part I.

Effective Date: November 1, 2021

Expiration Date: October 31, 2026

alar

Digitally signed by Alan J. York DN: cn=Alan J. York, o, ou, email=alan.york@adeq.state.ar.us, c=US Date: 2021.05.04 09:13:53 -05'00'

Alan J. York Associate Director, Office of Water Quality Division of Environmental Quality 05/04/2021

Issue Date

# PART I PERMIT REQUIREMENTS

Information in **Part I** is organized as follows:

Section A: Definitions with Included Commentary

Section B: Coverage Under this Permit:

- 1. Permitted Area
- 2. Eligibility
- 3. Responsibilities of the Operator
- 4. Where to Submit
- 5. Requirements for Qualifying Local Program (QLP)
- 6. Requirements for Coverage
- 7. Notice of Intent (NOI) Requirements
- 8. Posting Notice of Coverage (NOC)
- 9. Applicable Federal, State or Local Requirements
- 10. Allowable Non-Stormwater Discharges
- 11. Limitations on Coverage (Exclusions)
- 12. Short Term Activity Authorization (STAA)
- 13. Effluent Limitation Guidelines (ELG)
- 14. Natural Buffer Zones
- 15. Waivers from Permit Coverage
- 16. Notice of Termination (NOT)
- 17. Responsibilities of the Operator of a Larger Common Plan of Development for a Subdivision
- 18. Change in Operator
- 19. Late Notifications
- 20. Failure to Notify
- 21. Maintenance
- 22. Releases in Excess of Reportable Quantities
- 23. Attainment of Water Quality Standards
- 24. Requiring an Individual Permit

# SECTION A: DEFINITIONS WITH INCLUDED COMMENTARY

1. "<u>Arkansas Pollution Control and Ecology Commission</u>" shall be referred to as APC&EC throughout this permit.

2. "<u>Automatic Coverage</u>" is a term used to define the method of coverage for a small construction site.

3. "<u>Best Management Practices (BMPs)</u>" schedules of activities, prohibitions of practices, maintenance procedures, and other management practices to prevent or reduce the discharge of pollutants to waters of the State. BMPs also include treatment requirements, operating procedures, and practices to control construction site runoff, spillage or leaks, sludge or waste disposal, or drainage from raw material storage. According to the EPA BMP manual, the use of hay-bales in concentrated flow areas is not recommended as a BMP.

4. "<u>Cognizant Official</u>" is a duly authorized representative, as defined in Part II.B.9.B.

**5.** "<u>Commencement of Construction</u>" is the initial disturbance of soils (or breaking ground) associated with clearing, grading, or excavating activities or other construction-related activities (e.g., stockpiling of fill material; placement of raw materials at the site).

6. "<u>Contaminated</u>" is a substance the entry of which into the MS4, waters of the State, or Waters of the United States may cause or contribute to a violation of Arkansas water quality standards.

7. "<u>Control Measure</u>" as used in this permit, refers to any Best Management Practice or other method used to prevent or reduce the discharge of pollutants to waters of the State.

**8.** "<u>Construction Activity</u>" earth-disturbing activities, such as the clearing, grading, and excavation of land, and other construction–related activities (e.g., stockpiling of fill material; placement of raw materials at the site) that could lead to the generation of pollutants.

**9.** "<u>Construction Site</u>" is an area upon which one or more land disturbing construction activities occur that in total will disturb one acre or more of land, including areas that are part of a larger common plan of development or sale that may be less than one acre where multiple separate and distinct land disturbing construction activities may be taking place at different times on different schedules but under one plan such that the total disturbed area is one acre or more.

**10.** "Construction Support Activity" a construction-related activity that specifically supports the construction activity and involves earth disturbance of pollutant-generating activities of its own, and can include, but not limited to, activities associated with concrete or asphalt batch plants, equipment staging yards, materials storage areas, excavated material disposal areas, and burrow areas.

11. "<u>CWA</u>" is the Clean Water Act or the Federal Water Pollution Control Act.

12. "Department" is referencing the Department of Energy and Environment.

**13.** "<u>**DEQ**</u>" or "<u>**Division**</u>" is referencing the Division of Environmental Quality. The Division is the governing authority for the National Pollutant Discharge Elimination System program in the state of Arkansas.

14. "<u>Detention Basin</u>" is an area where excess stormwater is stored or held temporarily and then slowly drains when water levels in the receiving channel recede. In essence, the water in a detention basin is temporarily detained until additional room becomes available in the receiving channel.

**15.** "<u>Director</u>" is the Director of the Division of Environmental Quality, or a designated representative.

16. "Discharge" is when used without qualification means the "discharge of a pollutant".

**17.** "<u>Disturbed area</u>" is the total area of the site where any construction activity is expected to disturb the ground surface. This includes any activity that could increase the rate of erosion, including, but not limited to, clearing, grubbing, grading, excavation, demolition activities, haul roads, and areas used for staging. Also included are stockpiles of topsoil, fill material and any other stockpiles with a potential to create additional runoff.

**18.** <u>"Drainageway"</u> is an open linear depression, whether constructed or natural, that functions for the collection and drainage of surface water.

**19.** <u>"Duly Authorized Representative"</u> is a representative of the Responsible Official meeting the requirements specified in Part II.B.9.B.

- 20. "<u>Eligible</u>" refers to being qualified for authorization to discharge stormwater under this general permit.
- 21. "<u>Erosion</u>" is the process by which the land's surface is worn away by the action of wind, water, ice or gravity.
- 22. "<u>ERW</u>" Extraordinary Resource Water, in accordance with Rule 2.
- 23. "<u>ESW</u>" Ecologically Sensitive Waterbodies, in accordance with Rule 2.

24. "<u>Facility</u>" or "<u>Activity</u>" is any NPDES "point source" or any other facility or activity (including land or appurtenances thereto) that is subject to regulation under the NPDES program.

## 25. "Final Stabilization":

- A. All soil disturbing activities at the site have been completed and either of the two following criteria are met:
  - 1) A uniform (e.g., evenly distributed, without large bare areas) perennial vegetative cover with a density of 80% or more of the native background vegetative cover for the area has been established on all unpaved areas and areas not covered by permanent structures, or
  - 2) Equivalent permanent stabilization measures (such as the use of riprap, gabions, or geotextiles) have been employed.
- B. When background native vegetation will cover less than 100% of the ground (e.g., arid areas, beaches), the 80% coverage criteria is adjusted as follows: if the native vegetation covers 50% of the ground, 80% of 50% ( $0.80 \times 0.50 = 0.40$ ) would require 40% total cover for final stabilization. On a beach with no natural vegetation, no stabilization is required.
- C. For individual lots in residential construction, final stabilization means that either:
  - 1) The homebuilder has completed final stabilization as specified above, or

- 2) The homebuilder has established temporary stabilization including perimeter controls for an individual lot prior to occupation of the home by the homeowner and informing the homeowner of the need for, and benefits of, final stabilization.
- D. For construction projects on land used for agricultural purposes (e.g., pipelines across crop or range land, staging areas for highway construction, etc.), final stabilization may be accomplished by returning the disturbed land to its preconstruction agricultural use. Areas disturbed that were not previously used for agricultural activities, such as buffer strips immediately adjacent to "waters of the State", and areas which are not being returned to their pre-construction agricultural use shall meet the final stabilization criteria in A, B, or C above.

26. "<u>Grading Activities</u>" as used in this permit are those actions that disturb the surface layer of the ground to change the contouring, surface drainage pattern, or any other slope characteristics of the land without significantly adding or removing onsite rock, soil, and other materials. This can include demolition, excavation, and filling.

27. "Impaired Water" is a waterbody listed in the current, approved Arkansas 303(d) list.

28. "Infrastructure" refers to streets, drainage, curbs, utilities, etc.

**29.** "<u>Landscaping</u>" is improving the natural beauty of a piece of land (i.e. entrance of subdivision) through plantings or altering the contours of the ground.

**30.** "<u>Large Construction Site</u>" is a construction site in which construction activity including clearing, grading and excavation. Construction activity also includes the disturbance of less than five acres of total land area that is a part of a larger common plan of development or sale if the larger common plan will ultimately disturb five acres or greater. (Please see Part I.B.15 for partial waivers.)

**31.** "Larger Common Plan of Development or Sale" is a contiguous (sharing a boundary or edge; adjacent; touching) area where multiple and distinct construction activities may be taking place at different times on different schedules under one plan. Such a plan might consist of many small projects (e.g. a common plan of development for a residential subdivision might lay out the streets, house lots, and areas for parks, schools and commercial development that the developer plans to build or sell to others for development). All these areas would remain part of the common plan of development or sale. The following items can be used as guidance for deciding what might or might not be considered a "Common Plan of Development or Sale." The "plan" in a common plan of development or sale is broadly defined as any announcement or piece of documentation (including a sign, public notice or hearing, sales pitch, advertisement, drawing, permit application, zoning request, computer design, etc.) or physical demarcation (including boundary signs, lot stakes, surveyor markings, etc.) indicating construction activities may occur on a specific plot. The applicant shall still meet the definition of operator in order to be required to get permit coverage, regardless of the acreage that is personally disturbed.

If a smaller project (i.e., less than 1 acre) is part of a larger common plan of development or sale (e.g., you are building a residential home on a  $\frac{1}{2}$  acre lot in a 40 acre subdivision or are putting in a fast food restaurant on a  $\frac{3}{4}$  acre pad that is part of a 20 acre retail center), permit coverage is required.

**32.** <u>"Losing Stream Segment"</u> a stream segment which, beginning at the point of existing or proposed discharge and extending two (2) miles downstream, contribute thirty percent (30%) or more of its flow at a 7Q10 flow or one (1) cfs, whichever is greater, through natural processes such as permeable subsoil or cavernous bedrock into an aquifer.

**33.** <u>"Natural Buffer"</u> for purposes of this permit, an area of undisturbed natural cover surrounding waters of the State. Natural cover includes vegetation, exposed rock, or barren ground that exists prior to commencement of construction activities

at the site.

- 34. "<u>NOC</u>" Notice of Coverage.
- 35. "<u>NOI</u>" Notice of Intent to be covered by this permit.
- 36. "<u>NOT</u>" Notice of Termination.
- 37. "<u>NSW</u>" Natural and Scenic Waterways, in accordance with Rule 2.

**38.** "<u>Operator"/"Permittee</u>" for the purpose of this permit and in the context of stormwater associated with construction activity, means any person(s), an individual, association, partnership, corporation, municipality, state or federal agency, associated with a construction project that has financial and operational control over construction plans and specifications, including the ability to make modifications to those plans and specifications; additionally, the Division may require any person(s), an individual, association, partnership, corporation, municipality, state or federal agency, associated with a construction project that has day-to-day operational control of those activities at a project that are necessary to ensure compliance with the permit conditions can be named as a co-permittee.

In addition, for purposes of this permit and determining who is an operator, "owner" refers to the party that owns the structure being built. Ownership of the land where construction is occurring does not necessarily imply the property owner is an operator (e.g., a landowner whose property is being disturbed by construction of a gas pipeline or a landowner who allows a mining company to remove dirt, shale, clay, sand, gravel, etc. from a portion of his property). Likewise, if the erection of a structure has been contracted for, but possession of the title or lease to the land or structure is not to occur until after construction, the would-be owner may not be considered an operator (e.g., having a house built by a residential homebuilder).

**39.** "<u>Outfall</u>" a point source where stormwater leaves the construction site.

**40.** "<u>**Owner**</u>" refers to the owner or operator of any "facility or activity" subject to regulation under the NPDES program. In addition, for purposes of this permit and determining who is an operator, "owner" refers to the party that owns the structure being built. Ownership of the land where construction is occurring does not necessarily imply the property owner is an operator (e.g., a landowner whose property is being disturbed by construction of a gas pipeline). Likewise, if the erection of a structure has been contracted for, but possession of the title or lease to the land or structure is not to occur until after construction, the would-be owner may not be considered an operator (e.g. having a house built by a residential homebuilder).

41. "<u>Physically Interconnected</u>" means that one municipal separate storm sewer system is connected to a second municipal separate storm sewer system in such a way that it allows for direct discharges into the second system.

**42.** "<u>Point Source</u>" is any discernible, confined, and discrete conveyance, including but not limited to, any pipe, ditch, channel, tunnel, conduit, well, discrete fissure, container, rolling stock, concentrated animal feeding operation, landfill leachate collection system, vessel or other floating craft from which pollutants are or may be discharged. This term does not include return flows from irrigated agriculture or agricultural stormwater runoff.

**43.** "<u>Qualified Local Program</u>" is a municipal program for stormwater discharges associated with construction sites that has been formally approved by DEQ.

44. "<u>Qualified personnel</u>" a person knowledgeable in the principles and practice of erosion and sediment controls who possesses the skills to assess conditions at the construction site that could impact stormwater quality and to assess the effectiveness of any sediment and erosion control measures selected to control the quality of stormwater discharges from the

construction activity.

**45.** "<u>**Regulated Small Municipal Separate Storm Sewer System**</u>" are all municipal separate storm sewer systems that are either:

- A. Located within the boundaries of an "urbanized area" with a population of 50,000 or more as determined by the latest Decennial Census by the Bureau of Census; or
- B. Owned or operated by a municipality other than those described in paragraph A and that serve a jurisdiction with a population of at least 10,000 and a population density of at least 1,000 people per square mile; or
- C. Owned or operated by a municipality other than those described in paragraphs A and B and that contributes substantially to the pollutant loadings of a "physically interconnected" municipal separate storm sewer system.

46. "<u>Responsible Official</u>" is the authorized representative, as defined in Part II.B.9.A.

**47.** "<u>Retention Basin</u>" a basin that is designed to hold the stormwater from a rain event and allow the water to infiltrate through the bottom of the basin. A retention basin also stores stormwater, but the storage of the stormwater would be on a more permanent basis. In fact, water often remains in a retention basin indefinitely, with the exception of the volume lost to evaporation and the volume absorbed into the soils. This differs greatly from a detention basin, which typically drains after the peak of the storm flow has passed, sometimes while it is still raining.

48. "<u>Runoff Coefficient</u>" is the fraction of total rainfall that will appear at the conveyance as runoff.

**49.** "<u>Sediment</u>" is material that settles to the bottom of a liquid.

**50.** "<u>Sediment Basin</u>" is a basin that is designed to maintain a 10 year-24 hour storm event for a minimum of 24-hours in order to allow sediment to settle out of the water.

**51.** "<u>Small Construction Site</u>" is a construction site in which construction activities including clearing, grading, and excavating that result in land disturbance of equal to or greater than one acre and less than five acres. Small construction activity also includes the disturbance of less than one acre of total land area that is part of a larger common plan of development or sale if the larger common plan will ultimately disturb equal to or greater than one and less than five acres. Small construction activity does not include routine maintenance that is performed to maintain the original line and grade, hydraulic capacity, or original purpose of the facility.

52. "<u>Stormwater</u>" is stormwater runoff from rainfall, snow melt runoff, and surface runoff and drainage.

**53.** "<u>Stormwater Discharge Associated with Construction Activity</u>" refers to the discharge of runoff from any conveyance which is used for collecting and conveying stormwater and which is directly related to construction activity.

**54.** "<u>Stormwater Pollution Prevention Plan (SWPPP or SWP3)</u>" is a plan that includes site map(s), an identification of construction/contractor, activities that could cause pollutants in the stormwater, and a description of measures or practices to control these pollutants.

**55.** "<u>**Temporary Sediment Controls**</u>" are controls that are installed to control sediment runoff from the site during construction activity. These could be silt fencing, rock check dams, etc.

56. "<u>Total Maximum Daily Load</u>" or "<u>TMDL</u>" is the sum of the individual wasteload allocations (WLAs) for point sources and load allocations (LAs) for non-point sources and natural background. If the receiving water has only one point

source discharger, the TMDL is the sum of that point source WLA plus the LAs for any non-point sources of pollution and natural background sources, tributaries, or adjacent segments. TMDLs can be expressed in terms of mass per time, toxicity, or other appropriate measure.

**57.** "<u>Uncontaminated</u>" means that the water will not exceed the water quality standards as set forth in APC&EC Rule 2; also not containing a harmful quantity of any substance.

**58.** "<u>Urbanized Area</u>" means the areas of urban population density delineated by the Bureau of the Census for statistical purposes and generally consisting of the land area comprising one or more central place(s) and the adjacent densely settled surrounding area that together have a residential population of at least 50,000 and an overall population density of at least 1,000 people per square mile as determined by the latest Decennial Census by the Bureau of Census.

**59.** "<u>Waters of the State</u>" waters of the State means all streams, lakes, marshes, ponds, watercourses, waterways, wells, springs, irrigation systems, drainage systems, and all other bodies or accumulations of water, surface and underground, natural or artificial, public or private, which are contained within, flow through, or border upon this state or any portion of the state.

# SECTION B: COVERAGE UNDER THIS PERMIT

## Introduction

This Construction General Permit (CGP) authorizes stormwater discharges from large and small construction activities that result in a total land disturbance of equal to or greater than one acre or less than one acre of total land area that is part of a larger common plan of development or sale if the larger common plan will ultimately disturb equal to or greater than one acre. This permit also authorizes stormwater discharges from any other construction activity designated by DEQ where DEQ makes that designation based on the potential for contribution to an excursion of a water quality standard or for significant contribution of pollutants to waters of the State. This permit replaces the permit issued in 2016. The goal of this permit is to minimize the discharge of stormwater pollutants from construction activity into waters of the State. The operator shall read and understand the conditions of the permit. А copy of the CGP is available on the DEO web site at https://www.adeg.state.ar.us/water/permits/npdes/stormwater/. A hard copy may be obtained by contacting the DEO's General Permits Section at (501) 682-0623.

- 1. <u>Permitted Area</u>. If a large or small construction activity is located within the State of Arkansas, the operator may be eligible to obtain coverage under this permit.
- 2. <u>Eligibility</u>. Permit eligibility is limited to discharges from "large" and "small" construction activity, or as otherwise designated by DEQ. This general permit contains eligibility restrictions, as well as permit conditions and requirements. Operators shall meet the requirements of Part I.B.6.A or Part I.B.6.B to be eligible for coverage under this permit. In such cases, operators shall continue to satisfy those eligibility provisions to maintain permit authorization. If operators do not meet the requirements that are a pre-condition to eligibility, then resulting discharges constitute unpermitted discharges. By contrast, if operators are eligible for coverage under this permit and do not comply with the requirements of the general permit, they may be in violation of the general permit for otherwise eligible discharges.
  - A. This general permit authorizes discharges from construction activities as defined in 40 C.F.R. §122.26(a), 40 C.F.R. §122.26(b)(14)(x), 40 C.F.R. §122.26(b)(15)(i)-(ii) and 40 C.F.R. §450.
  - B. This permit also authorizes stormwater discharges from support activities (e.g., concrete or asphalt batch plants, concrete truck washout, fueling, equipment staging yards, materials storage areas, excavated material disposal areas, stockpiles of top soil, borrow areas) provided:
    - 1) The support activity is directly related to a specific construction site that is required to have NPDES permit coverage for discharges of stormwater associated with the construction activity;
    - 2) The support activity is not a commercial operation, nor does it serve multiple unrelated construction projects; and does not continue to operate beyond the completion of the construction activity at the project it supports;
    - 3) Pollutant discharges from support activity areas are minimized in compliance with conditions of this permit; and
    - 4) Discharges from the support activity areas shall be identified in a Stormwater Pollution Prevention Plan (SWPPP) stating appropriate controls and measures for the areas off the construction site.
  - C. Other activities may be considered for this permit at the discretion of the Director as defined in 40 C.F.R. §122.26(b)(15)(ii).

- **3.** <u>Responsibilities of the Operator</u>. Permittees with operational control are responsible for compliance with all applicable terms and conditions of this permit as it relates to their activities on the construction site including construction support activities off site, including protection of endangered species and implementation of BMPs and other controls required by the SWPPP. Receipt of this general permit does not relieve any operator of the responsibility to comply with any other applicable federal, state or local statute, ordinance or regulation.
- 4. <u>Where to Submit</u>. The operator shall submit a complete and signed Notice of Intent (NOI) and SWPPP to DEQ through ePortal, unless the operator receives a waiver from DEQ, which can be found on the following website:

### https://eportal.adeq.state.ar.us/

A. The operator shall submit the application fee to DEQ through ePortal (when available), submit an email requesting an invoice to be created to pay online, or mail in invoice from ePortal with a check (listing the invoice number on the check) to the follow address:

Division of Environmental Quality ATTN: Fiscal 5301 Northshore Drive North Little Rock, AR 72118-5317

NOTE: Notice of Coverage (NOC) will **NOT** be issued until payment has been received by DEQ.

- B. Waivers from electronic reporting may be granted based on one of the following conditions:
  - 1) If the operational headquarters is physically located in a geographic area (i.e. Zip code or census tract) that is identified as under-served for broadcast internet access in the most recent report from the Federal Communications Commission;
  - 2) If available computer access or computer capability is limited; or
  - 3) If the operator is a religious community that choose not to use certain modern technologies pursuant to 40 C.F.R. §127.15(c)(1).
- C. In order to apply for a waiver from the electronic reporting, the operator must submit the required information outlined in 40 C.F.R. §127.15(b)(2).
- D. If DEQ grants a waiver approval to use a paper NOI, and operator elects to use it, the operator **must** use the approved form developed by DEQ.
- 5. <u>Requirements for Qualifying Local Program (QLP)</u>. DEQ reviews and approves the QLPs to ensure that they meet or supersede both state and federal requirements outlined in this permit and 40 C.F.R. §122.44(s). DEQ will review the QLP at least every 5 years for recertification. If DEQ approves a QLP, then the QLP requirements shall at the minimum meet the DEQ's requirements. This includes all templates and forms. This permit may be modified to add new QLPs or modify existing QLPs at DEQ's discretion. All public notice and other applicable costs incurred by the modification of the permit for the addition or modification of a QLP will be paid by the QLP.

If a small construction site is within the jurisdiction of a QLP, the operator of the small construction site is authorized to discharge stormwater associated with construction activity under QLP permit requirements only.

At the time of issuance of this permit, only the City of Hot Springs is meeting the DEQ minimum requirements.

## 6. <u>Requirements for Coverage</u>.

- A. <u>Small Construction Sites</u>. An operator of a small construction site will be considered to have automatic coverage under this general permit and may discharge without submitting a NOI, SWPPP or fee if the following conditions are met:
  - 1) A completed Notice of Coverage (NOC) must be posted at the site prior to commencing construction and remain posted until final stabilization is completed;
  - 2) A Stormwater Pollution Prevention Plan must be prepared in accordance with good engineering practice as described in Rule 6.203(B), completed prior to posting the NOC, implemented upon commencement of construction activities, and the latest copy must be maintained at the construction site;
  - 3) All permit conditions set forth in this general permit must be followed; and
  - 4) The operator is responsible for ensuring that the site is in compliance with any changes or updates of this general permit, by either contacting DEQ or reviewing the DEQ website:

https://www.adeq.state.ar.us/water/permits/npdes/stormwater/

- B. <u>Large Construction Sites</u>. An operator of a large construction site discharging under this general permit shall submit the following items at least ten (10) business days prior to the commencement of construction activities:
  - 1) A complete NOI in accordance with the requirements of Part I.B.7 of this permit.
  - 2) A complete SWPPP in accordance with the requirements of Part II.A of this permit.
  - 3) An initial permit fee shall accompany the NOI under the provisions of APC&EC Rule 9. Subsequent annual fees will be billed by DEQ until the operator has requested a termination of coverage by submitting a Notice of Termination (NOT). Failure to remit the required initial permit fee shall be grounds for the Director to deny coverage under this general permit. Failure to remit the required annual fees shall be grounds for the Director to revoke coverage under this permit.
- C. <u>Modification of Permit Coverage to Include Additional Acreage</u>. Any request to increase the <u>total</u> acreage of a construction site shall be accompanied by a \$200 permit modification fee and an updated SWPPP. Any request to only increase the <u>disturbed</u> acreage without changing the total acreage shall be accompanied by an updated SWPPP. A \$200 permit modification fee is not required with an increase in disturbed acreage. The operator shall submit a complete and signed Additional Acreage Request Form to DEQ through ePortal, which can be found on the following website:

https://eportal.adeq.state.ar.us/

## 7. Notice of Intent (NOI) Requirements.

A. <u>NOI Form</u>. Large construction site operators who intend to seek coverage for a stormwater discharge under this general permit shall submit a complete and accurate DEQ NOI form through the ePortal system (at <u>https://eportal.adeq.state.ar.us/</u>) at least ten (10) business days prior to the date coverage under this permit is desired, unless granted a waiver in accordance with Part I.B.4.D. The NOI form completed **must** be the current version obtained from ePortal.

If the NOI is deemed incomplete, DEQ will notify the applicant with regard to the deficiencies by a letter, email, or phone within ten (10) business days of the receipt of the NOI. If the operator does not receive a notification of deficiencies from DEQ's receipt of the NOI, the NOI is deemed complete. If the applicant does not provide DEQ with the requested deficiencies within the deadline set by DEQ, then DEQ will return the NOI, fee and SWPPP back to the

applicant.

- B. <u>Contents of the NOI</u>. The NOI form contains, at a minimum, the following information:
  - 1) Operator (Permittee) information (name, mailing address, telephone, and E-mail address)
  - 2) Whether the operator is a federal, state, private, public, corporation, or other entity
  - 3) Invoice mailing information (name, address, and telephone and fax numbers)
  - 4) Project Construction site information (name, county, address, contact person, directions to the site, latitude and longitude for the entrance of the site or the endpoints for linear project (in degrees, minutes, and seconds), estimated construction start date and completion date through site final stabilization, the total project acreage and the acreage to be disturbed by the operator submitting the NOI, type of the project (subdivision, school, etc), whether the project is part of a larger common plan of development or sale.)
  - 5) Discharge information (name of the receiving stream, ultimate receiving stream, name of municipal storm sewer system)
  - 6) List of current permits
  - 7) The Certification statement and signature of a qualified signatory person in accordance with 40 CFR 122.22, as adopted by reference in APC&EC Rule 6
  - 8) The certification of the facility corporation
  - 9) Other information (location of the SWPPP)
  - 10) And the SIC Code.
- C. <u>Notice of Coverage (NOC)</u>. Unless notified by the Director to the contrary, operators who submit a complete NOI and SWPPP in accordance with the requirements of this permit are authorized to discharge stormwater from the construction sites under the terms and conditions of this permit ten (10) business days after the date the NOI is deemed complete (which may not be the original submission date if revisions or additions were necessary) by DEQ. If the NOC has not been received by the permittee ten (10) business days after the date the NOI is deemed complete by DEQ, the NOI may be posted until the NOC is received. Upon review of the NOI and other available information, the Director may deny coverage under this permit and require submittal of an application for an individual NPDES permit.

#### 8. Posting Notice of Coverage (NOC).

A. <u>Automatic Coverage Sites</u>. The NOC for small sites, as defined in Part I.A.51, shall be obtained from the DEQ's Stormwater website:

https://www.adeq.state.ar.us/water/permits/npdes/stormwater/ .

The NOC must be posted at the site prior to commencing construction. In addition, a copy of the latest signed and certified SWPPP must be available at the construction site in accordance with Part II.A.2.B and D prior to commencing construction.

- B. <u>Large Sites: NOC Posting for Large Construction Sites</u>. The posting for large construction sites shall be obtained from DEQ only after the permittee has submitted the required NOI, permit fee and complete SWPPP to DEQ for the coverage.
- C. *Linear Projects*. If the construction project is a linear construction project (e.g., pipeline, highway, etc.), the notice shall be placed in a publicly accessible location near where construction is actively underway and moved as necessary.

Please note, this permit does not provide the public with any right to trespass on a construction site for any reason, including inspection of a site; nor does this permit require that the permittee allow members of the public access to a construction site.

**9.** <u>Applicable Federal, State or Local Requirements</u>. The operator shall ensure that the stormwater controls implemented at the site are consistent with all applicable federal, state, or local requirements. Additionally, an operator who is operating under approved local erosion and sediment plans, grading plans, local stormwater permits, or stormwater management plans shall submit signed copies of the NOI to the local agency (or authority) upon the local agency's request.

## 10. Allowable Non-Stormwater Discharges.

- A. The following non-stormwater discharges as part of the construction activity may be authorized by this permit through appropriate controls. Non-stormwater discharges shall be addressed in the stormwater pollution prevention plan and measures to minimize or eliminate non-stormwater discharge should be taken if reasonably possible.
  - 1) Fire-fighting activities;
  - 2) Fire hydrant flushings;
  - 3) Water used to wash vehicles and equipment (where detergents, soaps, solvents or other chemicals are not used) or to control dust in accordance with Part II.A.4.J.2;
  - 4) Potable water sources including uncontaminated waterline flushings;
  - 5) Uncontaminated landscape irrigation;
  - 6) Uncontaminated routine external building wash down which does not use detergents, soaps, solvents or other chemicals;
  - Uncontaminated pavement wash waters where spills or leaks of toxic or hazardous materials have not occurred (unless all spilled materials have been removed) and where detergents, soaps. solvents or other chemicals are not used);
  - 8) Uncontaminated air conditioning compressor condensate (See Part I.B.13.C of this permit);
  - 9) Uncontaminated springs, excavation dewatering and uncontaminated groundwater (See Part I.B.13.C of this permit);
  - 10) Foundation or footing drains where flows are not contaminated with process materials such as solvents or contaminated groundwater (See Part I.B.13.C of this permit).
- 11. <u>Limitations on Coverage (Exclusions)</u>. The following stormwater discharges associated with construction activity are <u>not</u> covered by this permit:
  - A. <u>Post Construction Discharge</u>. Stormwater discharges associated with construction activities that originate from the site, as well as construction support activities located off site, after construction activities have been completed, the site has undergone final stabilization, and the permit has been terminated.
  - B. <u>*Discharges Mixed with Non-Stormwater*</u>. Stormwater discharges that are mixed with sources of non-stormwater other than those identified in Part I.B.10.
  - C. <u>Discharges Covered by another Permit</u>. Stormwater discharges associated with construction activity that are covered under an individual or an alternative general permit may be authorized by this permit after an existing permit expires, provided the expired permit did not establish numeric effluent limitations for such discharges.
  - D. Discharges into Receiving Waters with an Approved TMDL. Discharges from a site into receiving waters for which there is established total maximum daily load (TMDL) allocation an (https://www.adeq.state.ar.us/water/planning/integrated/tmdl/) are not eligible for coverage under this permit unless the permittee develops and certifies a SWPPP that is consistent with the assumptions and requirements in the EPA approved TMDL. To be eligible for coverage under this general permit, operators shall incorporate into their SWPPP all conditions applicable to their discharges necessary for consistency with the assumptions and requirements of the TMDL within the timeframes established in the TMDL. If a specific numeric allocation has been established that

applies to the project's discharges, the operator shall incorporate that allocation into its SWPPP and implement necessary steps to meet that allocation. If a numeric limit has been assigned to the facility, quarterly monitoring shall be submitted to DEQ demonstrating compliance with the assigned Waste Load Allocation established in the TMDL. Please note that DEQ will be reviewing this information. If it is determined that the project will discharge into a receiving stream with a TMDL, then DEQ may require additional BMPs.

- E. Discharges into Impaired Receiving Waters (303(d) List). If stormwater discharges from a construction site enters the impaired under of receiving water listed as Section 303(d) the Clean Water Act (https://www.adeq.state.ar.us/water/planning/integrated/), the permittee shall incorporate into the SWPPP the additional BMPs needed to sufficiently protect water quality. Please note that DEO will be reviewing this information. If it is determined that the project will discharge to an impaired water body, then DEQ may require additional BMPs.
- F. Discharges into an Extraordinary Resource Water (ERW), Natural and Scenic Waterway (NSW), or Ecologically Sensitive Waterbody (ESW). Discharges from a construction site located within the watershed of any water body or waterway designated as an Outstanding Resource Water as defined in the APC&EC Rule 2.203, including ERWs, NSWs, or ESWs are not eligible for coverage under this permit unless the permittee develops and certifies a SWPPP that includes additional BMPs needed to prevent to the maximum extent possible exposure to precipitation and to stormwater of pollutants that could potentially impact water quality. For the purposes of this permit, the watershed of an Outstanding Resource Water will be identified by the United States Geological Survey's twelve (12) digit Hydrological Unit Code (HUC). Please note that DEQ will be reviewing this information. If the site will discharge to an ERW, NSW, or ESW, then DEQ may determine that additional requirements are necessary.
- G. <u>Discharges into an area of the state which includes potential losing stream and/or sensitive aquatic species native to</u> <u>these areas.</u> Discharges from a construction site located within the watershed of any potential losing stream and/or sensitive aquatic species native to the area are not eligible for coverage under this permit unless the permittee develops and certifies a SWPPP that includes additional BMPs needed to prevent to the maximum extent possible exposure to precipitation and to stormwater of pollutants that could potentially impact water quality. In accordance with Part I.B.3, it is the responsibility of the permittee to prevent activity which may take or otherwise risk harm to endangered species. Please note that DEQ will be reviewing this information. If the site will discharge to an area of the state which includes potential losing stream and/or sensitive aquatic species native to these areas, then DEQ may determine that additional requirements are necessary.
- 12. <u>Short Term Activity Authorization (STAA)</u>. Any work being conducted in waters of the State will require a STAA from DEQ in accordance with Rule 2.305. An STAA is necessary for any in-stream activity that has the potential to exceed the water quality standards, including, but not limited to: gravel removal, bridge or crossing repair/maintenance, bank stabilization, debris removal, culvert replacement, flood control projects, and stream relocation. Any work being conducted in Waters of the United States may require a Section 404 permit from the U.S. Army Corps of Engineers. This permit does not authorize any activity under an STAA, Individual 401 Certification, or Section 404 permit. The necessary forms to apply for coverage under an STAA or Individual 401 Certification can be found on the following website:

https://www.adeq.state.ar.us/water/planning/instream/

The SWPPP shall be updated to include a copy of the STAA letter (and Individual 401 Certification if needed) upon receipt. Re-submittal of the SWPPP is not required unless specifically requested by DEQ.

- 13. <u>Effluent Limitation Guidelines (ELG)</u>. All permittees shall comply with the following effluent limits:
  - A. <u>Erosion and Sediment Controls</u>. Design, install, and maintain effective erosion controls and sediment controls to minimize the discharge of pollutants. At a minimum, such controls shall be designed, installed and maintained to:

- 1) Control stormwater volume and velocity to minimize soil erosion in order to minimize pollutant discharges;
- 2) Control stormwater discharges, including both peak flowrates and total stormwater volume, to minimize channel and streambank erosion and scour in the immediate vicinity of discharge points;
- 3) Minimize the amount of soil exposed during construction activity;
- 4) Minimize the disturbance of steep slopes;
- 5) Minimize sediment discharges from the site. The design, installation and maintenance of erosion and sediment controls shall address factors such as the amount, frequency, intensity and duration of precipitation, the nature of resulting stormwater runoff, and soil characteristics, including the range of soil particle sizes expected to be present on the site;
- 6) Provide and maintain natural buffers around waters of the State, direct stormwater to vegetated areas and maximize stormwater infiltration to reduce pollutant discharges, unless infeasible;
- 7) Minimize soil compaction. Minimizing soil compaction is not required where the intended function of a specific area of the site dictates that it be compacted; and
- 8) Unless infeasible, preserve topsoil. Preserving topsoil is not required where the intended function of a specific area of the site dictates that the topsoil be disturbed or removed.
- B. <u>Soil Stabilization</u>. Stabilization of disturbed areas must, at a minimum, be initiated immediately (unless weather conditions do not allow immediate initiation) whenever any clearing, grading, excavating or other earth disturbing activities have permanently ceased on any portion of the site, or temporarily ceased on any portion of the site and will not resume for a period exceeding fourteen (14) calendar days. In arid, semiarid, and drought-stricken areas where initiating vegetative stabilization measures immediately is infeasible, alternative stabilization measures must be employed as specified by the permitting authority. Stabilization must be completed within fourteen (14) calendar days. In limited circumstances, stabilization may not be required if the intended function of a specific area of the site necessitates that it remain disturbed.
- C. <u>Dewatering</u>. Discharges from dewatering activities, including discharges from dewatering of trenches and excavations, are prohibited unless managed by appropriate controls. There shall be no turbid discharges to waters of the State resulting from dewatering activities. If trench or ground waters contain sediment, it shall pass through a sediment settling pond or other equally effective sediment control device, prior to being discharged from the construction site. Alternatively, sediment may be removed by settling in place or by dewatering into a sump pit, filter bag, or comparable practice. Ground water dewatering which does not contain sediment or other pollutants is not required to be treated prior to discharge. However, care shall be taken when discharging ground water to ensure that it does not become pollutant-laden by traversing over disturbed soils or other pollutant sources.
- D. <u>Pollution Prevention Measures</u>. Design, install, implement, and maintain effective pollution prevention measures to minimize the discharge of pollutants. At a minimum, such measures shall be designed, installed, implemented and maintained to:
  - 1) Minimize the discharge of pollutants from equipment and vehicle washing, wheel wash water, and other wash waters. Wash waters shall be treated in a sediment basin or BMP control that provides equivalent or better treatment prior to discharge;
  - 2) Minimize the exposure of building materials, building products, construction wastes, trash, landscape materials, fertilizers, pesticides, herbicides, detergents, sanitary waste and other materials present on the site to precipitation and to stormwater. Minimization of exposure is not required in cases where the exposure to precipitation and to stormwater will not result in a discharge of pollutants, or where exposure of a specific material or product poses little risk of stormwater contamination (such as final products and materials intended for outdoor use); and
  - 3) Minimize the discharge of pollutants from spills and leaks and implement chemical spill and leak prevention and response procedures.

- E. *Prohibited discharges.* The following discharges are prohibited:
  - 1) Wastewater from washout of concrete, unless managed by an appropriate control;
  - 2) Wastewater from washout and cleanout of stucco, paint, form release oils, curing compounds and other construction materials;
  - 3) Fuels, oils, or other pollutants used in vehicle and equipment operation and maintenance; and
  - 4) Soaps, solvents, or detergents used in vehicle, equipment washing, or external building washdown.
  - 5) Toxic or hazardous substances from a spill or release.
- F. <u>Surface Outlets</u>. When discharging from basins and impoundments, utilize outlet structures that withdraw water from the surface, unless infeasible.
- 14. <u>Natural Buffer Zones</u>. A natural buffer zone as stated below shall be maintained at all times and direct stormwater to vegetated areas and maximize stormwater infiltration to reduce pollutant discharges, unless infeasible. Exceptions from this requirement for areas such as water crossings, limited water access, and restoration of the buffer are allowed if the permittee fully documents in the SWPPP the circumstances and reasons for the buffer zone encroachment. Additionally, this requirement is not intended to interfere with any other ordinance, rule or regulation, statute or other provision of law.
  - A. For construction projects where construction activities or construction support activities occur, the SWPPP shall provide at least twenty-five (25) feet of natural buffer zone, as measured horizontally from the top of the bank to the disturbed area, from any waters of the State.
  - B. DEQ will require at least fifty (50) feet of natural buffer zone, as measured horizontally from the top of the bank to the disturbed area, from established TMDL water bodies, streams listed on the 303(d) list, an Extraordinary Resource Water (ERW), Ecologically Sensitive Waterbody (ESW), Natural and Scenic Waterway (NSW), or any other uses at the discretion of the Director.
  - C. Linear projects will be evaluated individually by DEQ to determine natural buffer zone setbacks.
- 15. <u>Waivers from Permit Coverage</u>. The Director may waive the otherwise applicable requirements of this general permit for stormwater discharges from construction activities under the terms and conditions described in this section.
  - A. <u>Waiver Applicability and Coverage</u>. Based upon 40 C.F.R. §122.26.b.15.i.A, operators of small construction activities may apply for and receive a waiver from the requirements to obtain this permit.
  - B. <u>No Stormwater Leaving the Site</u>. If all of the stormwater from the construction activity is captured on-site under any size storm event and allowed to evaporate, soak into the ground on-site, or is used for irrigation, a permit is not needed.
  - C. <u>TMDL Waivers</u>. This waiver is available for sites with automatic coverage if the DEQ has established or approved a TMDL that addresses the pollutant(s) of concern and has determined that controls on stormwater discharges from small construction activity are not needed to protect water quality. The pollutant(s) of concern include sediment (such as total suspended solids, turbidity or siltation) and any other pollutant that has been identified as a cause of impairment of any water body that will receive a discharge from the construction activity. The operator must certify to the Director that construction activity will take place, and storm water discharges will occur within the drainage area addressed by the TMDL or equivalent analysis. Information on approved TMDLs is available on DEQ's website:

https://www.adeq.state.ar.us/water/planning/integrated/tmdl/.

16. <u>Notice of Termination (NOT)</u>. When all construction activities that disturbed soil are complete, the site has reached final stabilization (100% stabilization with 80% density or greater, or as defined in Part I.A.25.B for sites where background native vegetation will cover less than 100% of the ground), all stormwater discharges from construction activities authorized by this permit are eliminated and all temporary sediment controls are removed and properly disposed, the operator of the facility may submit a complete Notice of Termination (NOT) to the Director. Along with the NOT, pictures that represent the entire site shall be submitted for review. Final stabilization is not required if the land is returned to its pre-construction agriculture use. Operators of small construction sites are not required to submit NOTs for their construction sites. However, final stabilization is required on all sites. If a NOT is not submitted when the project is completed, the operator will be responsible for annual fees.

## 17. <u>Responsibilities of the Operator of a Larger Common Plan of Development or Sale.</u>

- A. The operator is ultimately responsible for the runoff from the perimeter of the entire development. Regardless of the reason for the runoff, the operator is responsible for ensuring sufficient overall controls of the development.
- B. The operator shall not terminate the permit coverage until the following conditions have been met:
  - 1) After all construction activities including landscaping and lot development has been completed; and
  - 2) All lots are sold and developed.

The following exceptions to this requirement may apply:

- a. Less than 100% sold and developed at the discretion of the Director, or
- b. Separation of the larger common plan if twenty-four (24) months have passed with no construction activity, or
- c. All lots are developed and there are no temporary common controls for subdivision outfalls, i.e. sediment basins, large sediment traps, check dams, etc.
- 3) If lots are sold and then re-sold to a third party, permit coverage shall be obtained by each of the operators while they have ownership of the lots. The second owner is responsible for obtaining the same certification from the third owner (i.e. the certification shall pass from owner to owner).
- C. The operator shall not terminate permit coverage until the operators of all of the individual lots within the larger common plan of development or sale are notified of their permitting requirements under this general permit. In this case, the signed certification statements from each operator of individual lots shall be maintained in the stormwater pollution prevention plan for the larger common plan of development or sale. A copy of the signed certifications shall be submitted to DEQ with the NOT. The certification shall be as follows:

Signature \_\_\_\_\_

D. The following examples are provided as clarification:

- If a small portion of the original common plan of development remains undeveloped and there has been a period of time (i.e., more than 24 months) where there are no ongoing construction activities (i.e., all areas are either undisturbed or have been finally stabilized), operators may re-evaluate the original project based on the acreage remaining from the original "larger common plan of development or sale." If less than five (5) but more than one (1) acre remains to build out the original "common plan", coverage under the large permit may not be required. However, operators will need to comply with the terms and conditions for Small Construction Sites in the Construction General Permit. If less than one acre remains of the original common plan, the individual project may be treated as a part of a less than one acre development and no permit would be required.
- 2) If operators have a long-range master plan of development or sale where some portions of the master plan are conceptual rather than a specific plan of future development and the future construction activities would, if they occur at all, happen over an extended period of time (i.e., more than 24 months), operators may consider the "conceptual" phases of development to be separate "common plans" provided the periods of construction for the physically interconnected phases will not overlap.
- 3) Where discrete construction projects within a larger common plan of development or sale are located ¼ mile or more apart and the area between the projects is not being disturbed, each individual project can be treated as a separate plan of development or sale provided any interconnecting road, pipeline or utility project that is part of the same "common plan" is not concurrently being disturbed. For example, if an interconnecting access road or pipeline were under construction at the same time, they would generally be considered as a part of a single "common plan" for permitting purposes.
- 4) If the operator sells all the lots in the subdivision to one or more multi-lot homebuilder(s), provisions shall be made to obtain stormwater permit coverage by one of the following options:
  - a. The permit may be transferred from the first "operator" to the new/second "operator".
  - A new, separate permit coverage may be obtained by the second "operator".
     NOTE: If a new permit coverage is to be obtained, then it shall be obtained before the first/original permit is terminated.
- 5) If the operator retains ownership of any lots in the subdivision, the operator shall maintain permit coverage for those lots under the original permit coverage. The operator shall modify the SWPPP by stating which lots are owned and marking the lots on the site map. If there are one (1) or two (2) lots remaining and the total acreage is less than five (5) acres, the original permit coverage could be terminated and those lots could be covered as a small site.
- **18.** <u>Change in Operator</u>. For stormwater discharges from large construction sites where the operator changes, including instances where an operator is added after the initial NOI has been submitted, the new operator shall ensure that a permit transfer form is received by DEQ at least two (2) weeks prior to the new operator beginning work at the site.
- **19.** <u>Late Notifications</u>. A discharger is not precluded from submitting an NOI in accordance with the requirements of this part after the dates provided in Part I.B.7 of this permit. In such instances, the Director may bring an enforcement action for failure to submit an NOI in a timely manner or for any unauthorized discharges of stormwater associated with construction activity that have occurred on or after the dates specified in this permit.
- **20.** <u>Failure to Notify</u>. The operator of a construction site who fails to notify the Director of their intent to be covered under this permit, and who potentially discharges pollutants (sediment, debris, etc.) to waters of the State without an NPDES permit, is in violation of the Arkansas Water and Air Pollution Control Act.
- 21. <u>Maintenance</u>. Determination of the acreage of disturbance does not typically include disturbance for routine maintenance activities on existing roads where the original line and grade, hydraulic capacity, or original purpose of the road is not being altered, nor does it include the paving of existing roads. Maintenance activities (returning to original conditions) are not

regulated under this permit unless one or more acres of underlying or surrounding soil are cleared, graded, or excavated as part of the operation.

## 22. Releases in Excess of Reportable Quantities.

- A. The discharge of hazardous substances or oil in the stormwater discharge(s) from a facility shall be prevented or minimized in accordance with the applicable stormwater pollution prevention plan for the facility. This permit does not relieve the operator of the reporting requirements of 40 C.F.R. §110, §117 and §302. Where a release containing a hazardous substance or oil in an amount equal to or in excess of a reporting quantity established under either 40 C.F.R. §110, 40 C.F.R. §117, or 40 C.F.R. §302, occurs during a twenty-four (24) hour period, the following action shall be taken:
  - 1) Any person in charge of the facility is required to notify the National Response Center (NRC) (800-424-8802) in accordance with the requirements of 40 C.F.R. §110, 40 C.F.R. §117, or 40 C.F.R. §302 as soon as he/she has knowledge of the discharge;
  - 2) The operator shall submit within five (5) calendar days of knowledge of the release a written description of the release (including the type and estimate of the amount of material released), the date that such release occurred, and the circumstances leading to the release, and steps to be taken in accordance with Part II.B.17 of this permit to the DEQ.
  - 3) The SWPPP described in Part II.A of this permit shall be modified within fourteen (14) calendar days of knowledge of the release to:
    - a. Provide a description of the release and the circumstances leading to the release; and
    - b. The date of the release;
  - 4) Additionally, the SWPPP shall be reviewed to identify measures to prevent the reoccurrence of such releases and to respond to such releases, and the plan shall be modified where appropriate.
- B. <u>Spills</u>. This permit does not authorize the discharge of hazardous substances or oil resulting from an on-site spill.

#### 23. Attainment of Water Quality Standards.

The operator shall select, install, implement, and maintain control measures at the construction site and construction support activities off site that minimize the discharge of pollutants for which a stream is impaired at the discretion of the Director as necessary to protect water quality. In general, except in situations explained below, the stormwater controls developed, implemented, and updated to be considered stringent enough to ensure that discharges do not cause, have the reasonable potential to cause, or contribute to an excursion above any applicable water quality standard.

At any time after authorization, DEQ may determine that the stormwater discharges may cause, have reasonable potential to cause, or contribute to an excursion above any applicable water quality standard. If such a determination is made, DEQ will require the permittee to:

- A. Develop a supplemental BMP action plan describing SWPPP modifications to address adequately the identified water quality concerns and submit valid and verifiable data and information that are representative of ambient conditions and indicate that the receiving water is attaining water quality standards; or
- B. Cease discharges of pollutants from construction activity and submit an individual permit application.

All written responses required under this part shall include a signed certification consistent with Part II.B.9.

## 24. <u>Requiring an Individual Permit</u>

The Director may require any person eligible for coverage under the general permit to apply for and obtain an individual permit. In addition, any interested person(s) may submit an application for an individual permit. The Director may consider the issuance of individual permits according to the criteria in 40 C.F.R. §122.28(b)(3).

Coverage of the facility under this general permit is may be terminated by DEQ if the operator fails to submit or respond to the permitting process or requests for information in a timely manner.

Any operator covered under this general permit may request to be excluded from the coverage of this permit by applying for an APC&EC Rule 6 individual permit. The operator shall submit an application for an individual permit with the reasons supporting the application to DEQ. If a final, individual NPDES permit is issued to an operator otherwise subject to this general permit, the operator is required to submit a NOT. Coverage under this general permit will then be terminated no earlier than the effective date of the individual NPDES permit. Otherwise, the applicability of this general permit to the facility remains in full force and effect.

# PART II STANDARD CONDITIONS

Information in **Part II** is organized as follows:

- Section A: Stormwater Pollution Prevention Plans (SWPPP):
  - 1. Deadlines for Plan Preparation and Compliance
  - 2. Signature, SWPPP, Inspection Reports, and Notice of Coverage (NOC)
  - 3. Keeping SWPPP Current
  - 4. Contents of the Stormwater Pollution Prevention Plan
  - 5. Plan Certification

## Section B: Standard Permit Conditions:

- 1. Retention of Records
- 2. Duty to Comply
- 3. Penalties for Violations of Permit Conditions
- 4. Continuance of the General Permit
- 5. Need to Halt or Reduce Activity Not a Defense
- 6. Duty to Mitigate
- 7. Duty to Provide Information
- 8. Other Information
- 9. Signatory Requirements
- 10. Certification
- 11. Penalties for Falsification of Reports
- 12. Penalties for Tampering
- 13. Oil and Hazardous Substance Liability
- 14. Property Rights
- 15. Severability
- 16. Transfers
- 17. Proper Operation and Maintenance
- 18. Inspection and Entry
- 19. Permit Actions
- 20. Re-Opener Clause
- 21. Local Requirements
- 22. Applicable Federal, State Requirements

## SECTION A: STORMWATER POLLUTION PREVENTION PLANS (SWPPP)

The operator shall prepare a SWPPP before permit coverage. The SWPPP shall follow the order outlined in Part II.A.4 & 5 basic format below. This DEO is available through DEO's website https://www.adeq.state.ar.us/water/permits/npdes/stormwater/. Other formats may be used at the discretion of the Director if the format has been approved by DEO prior to use. The operator shall implement the SWPPP as written from initial commencement of construction activity until final stabilization is complete, with changes being made as deemed necessary by the permittee, local, state or federal officials. The plan shall be prepared in accordance with good engineering practices, by qualified personnel and shall:

- Identify potential sources of pollution which may reasonably be expected to affect the quality of stormwater discharges from the construction site and construction support activities off site;
- Identify, describe and ensure the implementation of BMPs, with emphasis on initial site stabilization, which are to be used to reduce pollutants in stormwater discharges from the construction site and construction support activities off site;
- Be site specific to what is taking place on a particular construction site;
- Ensure compliance with the terms and conditions of this permit; and
- Identify the responsible party for on-site SWPPP implementation.

## 1. Deadlines for Plan Preparation and Compliance.

## A. Automatic Coverage Sites.

The plan shall be completed prior to obtaining permit coverage and commencement of construction activities and updated as appropriate. Submittal of the NOI, permit fee and SWPPP is not required. All conditions set forth in Part II.A must be followed, and the NOC must be posted at the site prior to commencing construction activities. In addition, a copy of the SWPPP must be available at the construction site in accordance with Part II.A.2.B and D prior to commencing construction.

## B. Large Construction Sites.

The plan shall be completed and submitted for review, along with an NOI and initial permit fee ten (10) business days prior to the commencement of construction activities. Submittals of updates to the plan during the construction process are required in accordance with Part I.B.6.C or if requested by the Director.

## C. Existing Permittees.

Existing permittees that were permitted prior to the issuance of this renewal permit are required to update their plan as appropriate to come into compliance with the requirements contained in Part II.A.4 by the effective date of this permit.

## 2. Signature, SWPPP, Inspection Reports and Notice of Coverage (NOC).

- A. The SWPPP and inspection reports shall be signed by the operator (or cognizant official) in accordance with Part II.B.9 and be retained at the construction site during normal business hours (8:00 A.M. 5:00 P.M.). The inspections frequency shall be conducted in accordance with Part II.A.4.N.1.
- B. The operator shall make SWPPP and inspection reports available, upon request, to the Director, the EPA, or a State or local agency reviewing sediment and erosion plans, grading plans, or stormwater management plans, or, in the case of a stormwater discharge associated with construction activity which discharges through a municipal separate storm sewer system with an NPDES permit, to the municipal operator of the system.

- C. The Director, or authorized representative, may notify the operator at any time that the plan does not meet one or more of the minimum requirements of this Part. Within seven (7) business days of such notification from the Director (or as otherwise provided by the Director) or authorized representative, the operator shall make the required changes to the plan and submit to the Director a written certification that the requested changes have been made. DEQ may request resubmittal of the SWPPP to confirm that all deficiencies have been adequately addressed. DEQ may also take appropriate enforcement action for the period of time the operator was operating under SWPPP that did not meet the minimum requirements of this permit.
- D. The operator shall post the NOC near the main entrance of the construction site and visible to the public. The NOC shall indicate the location of the SWPPP. If the SWPPP location is changed from the initial location, the NOC shall be updated to reflect the correct location of the SWPPP.
- 3. <u>Keeping SWPPP Current</u>. The operator shall amend the SWPPP within seven (7) business days or whenever there is a change in design, construction, operation, or maintenance at the construction site which has or could have a significant effect on the potential for the discharge of pollutants to the waters of the State that has not been previously addressed in the SWPPP. The SWPPP shall also be modified if a determination has been made through inspections, monitoring (if required), *or* investigation by the operator, local, state, or federal officials that the discharges are causing or contributing to water quality violation or the plan proves to be ineffective in eliminating or significantly minimizing pollutants from sources identified in stormwater discharges from the construction site.
- 4. <u>Contents of the SWPPP</u>. The SWPPP shall include the following items:
  - A. *Site Description.* SWPPP shall provide a description of the following:
    - 1) A description of the nature of the construction activity and its intended use after the NOI is filed (i.e., residential subdivision, shopping mall, etc.);
    - 2) A description of the intended sequence of major activities which disturb soils for major portions of the site (e.g. grubbing, excavation, grading, infrastructure installation, etc.);
    - 3) Estimates of the total area of the site including off-site borrow and fill areas and the total area of the site that is expected to be disturbed by excavation, grading or other activities; and
    - 4) An estimate of the runoff coefficient of the site for pre- and post-construction activities and existing data describing the soil or the quality of any discharge from the site.
  - B. <u>Responsible Parties</u>. The SWPPP shall identify (as soon as this information is known) all parties (i.e., General Contractors, Landscapers, Project Designers, and Inspectors) responsible for particular construction activities and services they provide to the operator to comply with the requirements of the SWPPP for the project site and construction support activities off site, and areas over which each party has control. If these parties change over the life of the permit, or new parties are added, the SWPPP shall be updated to reflect these changes.
  - C. <u>*Receiving Waters*</u>. The SWPPP shall include a clear description of the nearest receiving water(s), or if the discharge is to a MS4, the name of the operator of the municipal system, and the ultimate receiving water(s).
  - D. <u>Documentation of Permit Eligibility Related to the 303(d) list and Total Maximum Daily Loads (TMDL)</u>. The SWPPP shall include information on whether or not the stormwater discharges from the site enter a waterbody that is on the most recent 303(d) list or with an approved TMDL. If the stormwater discharge does enter a waterbody that is on the most recent 303(d) list or with an approved TMDL, then the SWPPP shall address the following items:
    - Identification of the pollutants that the 303(d) list or TMDL addresses, specifically whether the 303(d) list or TMDL addresses sediment or a parameter that addresses sediment (such as total suspended solids, turbidity, or siltation);
    - 2) Identification of whether the operator's discharge is identified, either specifically or generally, on the 303(d) list or

any associated assumptions and allocations identified in the TMDL for the discharge; and

3) Measures taken by the operator to ensure that its discharge of pollutants from the site is consistent with the assumptions and allocations of the TMDL.

If DEQ determines during the review process that the proposed project will be discharging to a receiving water that is on the most recent 303(d) list or with an approved TMDL, then DEQ may notify the applicant to include additional Best Management Practices in the SWPPP.

- E. <u>Documentation of Permit Eligibility Related to Discharges into an ERW, NSW, or ESW</u>. The SWPPP shall include information whether or not the construction site located within a watershed of an ERW, ESW, or NSW. If the construction site is located within a watershed of an ERW, ESW, or NSW, then the SWPPP should consider using additional BMPs for these areas. The practices shall be considered during the progression of site activities and updates to the construction site SWPPP for continued protection of underground water resources.
- F. <u>Documentation of Permit Eligibility related to potential losing stream and/or sensitive aquatic species native to these</u> <u>areas.</u> The SWPPP shall include information whether or not the construction site located within a watershed of a potential losing stream, and/or sensitive aquatic species native to these areas. If the construction site is located within a watershed of a potential losing stream and/or sensitive aquatic species native to these areas, then the SWPPP shall consider using BMPs for losing stream areas. The practices should be considered during the progression of site activities and updates to the facility SWPPP for continued protection of underground water resources.
- G. Attainment of Water Quality Standards After Authorization.
  - The permittee shall select, install, implement, and maintain BMPs at the construction site and at the construction support activities off site that minimize pollutants in the discharge as necessary to meet applicable water quality standards. In general, except in situations explained below, the SWPPP shall be developed, implemented, and updated to be considered as stringent as necessary to ensure that the discharges do not cause, have the reasonable potential to cause, or contribute to an excursion above any applicable water quality standard.
  - 2) At any time after authorization, DEQ may determine that the stormwater discharges may cause, have reasonable potential to cause, or contribute to an excursion above any applicable water quality standard. If such a determination is made, DEQ will require the permittee to:
    - a. Develop a supplemental BMP action plan describing SWPPP modifications to adequately address the identified water quality concerns and submit valid and verifiable data and information that are representative of ambient conditions and indicate that the receiving water is attaining water quality standards; or
    - b. Cease discharges of pollutants from construction activity and submit an individual permit application.
  - 3) All written responses required under this part shall include a signed certification (Part II.B.9).
- H. <u>Site Map</u>. The SWPPP shall contain a legible site map (or multiple maps, if necessary) complete to scale, showing the entire site, that identifies, at a minimum, the following:
  - 1) Pre-construction topographic view;
  - 2) Direction of stormwater flow (i.e., use arrows to show which direction stormwater will flow) and approximate slopes anticipated after grading activities;
  - 3) Delineate on the site map areas of soil disturbance and areas that will not be disturbed with regards to the construction activities and construction support activities off site under the coverage of this permit;
  - 4) Location of major structural and nonstructural controls identified in the plan;
  - 5) Location of main construction entrance and exit;

- 6) Location where stabilization practices are expected to occur;
- 7) Locations of all construction support activities off-site (i.e. materials, waste, borrow area, or equipment storage areas);
- 8) Location of areas used for concrete wash-out;
- 9) Location of all waters of the State with associated natural buffer boundary lines. Identify floodplain and floodway boundaries, if available;
- 10) Locations where stormwater is discharged to waters of the State or a municipal separate storm sewer system if applicable,
- 11) Locations where stormwater is discharged off-site (shall be continuously updated);
- 12) Areas where final stabilization has been accomplished and no further construction phase permit requirements apply;
- 13) A legend that clearly specifies any erosion and sediment control measure symbols/labels used in the site map and/or detail sheet; and
- 14) Locations of any storm drain inlets on the site and in the immediate vicinity of the site.
- I. <u>Stormwater Controls</u>. Each plan shall include a description of appropriate controls and measures that will be installed and implemented at the construction site. The plan shall clearly describe each construction activity identified in the project description control measures associated with the construction activity and the schedule during the construction process that the measures will be implemented. Perimeter controls for the site shall be installed after the clearing and grubbing necessary for installation of the measure, but before the clearing and grubbing for the remaining portions of the site. Perimeter controls shall be actively maintained until final stabilization of those portions of the site upward of the perimeter control. Temporary controls shall be removed and properly disposed of after final stabilization. The description and implementation of controls shall address the following minimum components:
  - 1) <u>Initial Site Stabilization, Erosion, and Sediment Controls and Best Management Practices</u>. Design, install, implement, and maintain effective erosion and sediment controls to minimize the discharge of pollutants. At a minimum the following controls and BMPs shall be designed, installed, implemented, and maintained. Therefore, the SWPPP shall address, at a minimum, the following:
    - a. For larger common plans of development or sale, only streets, drainage, utility areas, areas needed for initial construction of streets (e.g., borrow pits, parking areas, etc.) and areas needed for stormwater structures may be disturbed initially. Upon stabilization of the initial areas, additional areas may be disturbed.
    - b. The construction-phase erosion (such as site stabilization) and sediment controls (such as check dams) shall be designed to retain sediment on-site to the extent practicable.
    - c. All control measures shall be properly selected, installed, and maintained in accordance with the manufacturer's specifications, good engineering, and construction practices. If periodic inspections or other information indicates a control has been used inappropriately or incorrectly, the permittee shall replace or modify the control for site situations.
    - d. If sediment escapes the construction site, off site accumulations of sediment shall be removed before the next business day to minimize off-site impacts (e.g., to prevent fugitive sediment in a street could be washed into storm sewers by the next rain or pose a safety hazard to users of public streets). This permit does not give the authority to trespass onto other property; therefore this condition should be carried out along with the permission of neighboring land owners to remove sediment.
    - e. Sediment shall be removed from sediment traps (if used, please specify what type) or sedimentation ponds when design capacity has been reduced by 50%.
    - f. Litter, construction debris, and construction chemicals exposed to precipitation and to stormwater shall be prevented from becoming a pollutant source for stormwater discharges (e.g., screening outfalls picked up daily).
    - g. Construction support activities off site (i.e. material storage areas, overburden and stockpiles of dirt, borrow areas, etc.) used solely by the permitted project are considered a part of the project and shall be addressed in the SWPPP.

- 2) <u>Stabilization practices</u>. The SWPPP shall include, at a minimum, the following information:
  - a. Description and Schedule: A description of initial, interim, and permanent stabilization practices, including site-specific scheduling of the implementation of the practices. Site plans shall ensure that existing vegetation is preserved where attainable and that disturbed areas are stabilized. Stabilization practices may include, but not limited to: mulching, temporary seeding, permanent seeding, geotextiles, sod stabilization, natural buffer strips, protection of trees, and preservation of mature vegetation and other appropriate measures.
  - b. Description of natural buffer areas: DEQ requires that a natural buffer zone be established between the top of stream bank and the disturbed area. The SWPPP shall contain a description of how the site will maintain natural buffer zones. For construction projects where clearing and grading activities will occur, SWPPP shall provide at least twenty-five (25) feet of natural buffer zone from any named or unnamed streams, creeks, rivers, lakes or other water bodies. The plan shall also provide at least fifty (50) feet of natural buffer zone from established TMDL waterbodies, waterbodies listed on the 303(d) list, an ERW, ESW, NSW, or other uses at the discretion of the Director. If the site will be disturbed within the recommended buffer zone, then the buffer zone area shall be stabilized as soon as possible. Exceptions from this requirement for areas such as water crossings, limited water access, and reasons for the buffer zone encroachment. Additionally, this requirement is not intended to interfere with any other ordinance, rule or regulation, statute or other provision of law. Please note that above-grade clearing that does not disturb the soil in the buffer zone area does not have to comply with buffer zone requirements.
  - c. Records of Stabilization: A record of the dates when grading activities occur, when construction activities temporarily or permanently cease on a portion of the site, and when stabilization measures are initiated shall be included in the plan.
  - d. Deadlines for Stabilization After Construction Activity Temporarily Ceases: Stabilization measures shall be initiated as soon as practicable in portions of the site where construction activities have temporarily ceased, but in no case more than fourteen (14) calendar days after the construction activity in that portion of the site has temporarily ceased, except:
    - (1) Where the initiation of stabilization measures by the fourteenth (14<sup>th</sup>) calendar day after construction activity temporarily ceases is precluded by snow cover, stabilization measures shall be initiated as soon as practicable.
    - (2) In arid, semiarid, and drought-stricken areas where initiating vegetative stabilization measures immediately is infeasible, alternative stabilization measures shall be employed as specified by the permitting authority.
  - e. Deadline for Stabilization After Construction Activity Permanently Ceases: Stabilization measures shall be initiated immediately in portions of the site where construction activities have permanently ceased, except:
    - (1) Where the initiation of stabilization measures immediately after construction activity permanently ceases is precluded by snow cover, stabilization measures shall be initiated as soon as practicable.
    - (2) In arid, semiarid, and drought-stricken areas where initiating vegetative stabilization measures immediately is infeasible, alternative stabilization measures shall be employed as specified by the permitting authority.
- 3) <u>Structural Practices</u>. A description of structural practices to divert flows from exposed soils, store flows, or otherwise limit runoff and the discharge of pollutants from exposed areas of the site to the degree attainable. Structural practices should be placed on upland soils to the degree attainable. The installation of these devices may

be subject to Section 404 of the Clean Water Act. Such practices may include but are not limited to:

- silt fences (installed and maintained);
- earthen dikes to prevent run-on;
- drainage swales to prevent run-on;
- check dams;
- subsurface drains;
- pipe slope drains;
- storm drain inlet protection;
- rock outlet protection;
- sediment traps;
- reinforced soil retaining systems;
- gabions;
- temporary or permanent sediment basins.

A combination of erosion and sediment control measures is encouraged to achieve maximum pollutant removal. Adequate spillway cross-sectional area and re-enforcement shall be provided for check dams, sediment traps, and sediment basins.

- a. Sediment Basins:
  - (1) For common drainage locations that serve an area with ten (10) or more acres (including run-on from other areas) draining to a common point, a temporary or permanent sediment basin that provides storage based on either the smaller of 3600 cubic feet per acre, or a size based on the runoff volume of a 10 year, 24 hour storm, shall be provided where attainable (so as not to adversely impact water quality) until final stabilization of the site. In determining whether installing a sediment basin is attainable, the operator may consider factors such as site soils, slope, available area on site, etc. Proper hydraulic design of the outlet is critical to achieving the desired performance of the basin. The outlet should be designed to drain the basin within twenty-four (24) to seventy-two (72) hours. (A rule of thumb is one square foot per acre for a spillway design.) The 24-hour limit is specified to provide adequate settling time; the seventy-two (72) hour limit is specified to mitigate vector control concerns. If a pipe outlet design is chosen for the outfall, then an emergency spillway is required. If "non-attainability" is claimed, then an explanation of nonattainability shall be included in the SWPPP. Where a sediment basin is not attainable, smaller sediment basins or sediment traps shall be used. Where a sediment basin is un-attainable, natural buffer strips or other suitable controls which are effective are required for all side slopes and down slope boundaries of the construction area. The plans for removal or final usage of the sediment basin shall be included with the description of the basin in the SWPPP.
  - (2) For drainage locations serving an area less than ten (10) acres, sediment traps, silt fences, or equivalent sediment controls are required for all side slope and down slope boundaries of the construction area unless a sediment basin providing storage based on either the smaller of 3600 cubic feet per acre, or a size based on the run off volume of a 10 year, 24 hour storm is provided. The outlet should be designed to drain the basin within twenty-four (24) to seventy-two (72) hours. (A rule of thumb is one square foot per acre for a spillway design.) The 24-hour limit is specified to provide adequate settling time; the seventy-two (72) hour limit is specified to mitigate vector control concerns. If a pipe outlet design is chosen for the outfall, then an emergency spillway is required. However, in order to protect the waters of the State, the Director, at their discretion, may require a sediment basin for any drainage areas draining to a common point.
- b. Velocity Dissipation Devices:

Velocity dissipation devices shall be placed at discharge locations, within concentrated flow areas serving two

or more acres, and along the length of any outfall channel to provide a non-erosive flow velocity from the structure to a water course so that the natural physical and biological characteristics and functions are maintained and protected (i.e., no significant changes in the hydrological regime of the receiving water). Please note that the use of hay-bales is not recommended in areas of concentrated flow.

## J. Other Controls.

- 1) No solid materials identified in Part I.B.13.D shall be discharged to waters of the State or offsite.
- 2) Off-site vehicle tracking of sediments and the generation of dust shall be minimized through the use of a stabilized construction entrance and exit or vehicle tire washing.
- 3) For lots that are less than one (1) acre in size an alternative method may be used in addition to a stabilized construction entrance. An example of an alternative method could be daily street sweeping. This could allow for the shortening of the construction entrance.
- 4) The plan shall ensure and demonstrate compliance with applicable State or local waste disposal, temporary and permanent sanitary sewer or septic system regulations.
- 5) No liquid concrete waste shall be discharged to waters of the State. Appropriate controls to prevent the discharge of concrete washout waters shall be implemented if concrete washout will occur on-site.
- 6) No contaminants from fuel storage areas, hazardous waste storage and truck wash areas shall be discharged to waters of the State or offsite. Methods for protecting these areas shall be identified and implemented. These areas shall not be located near a waterbody, if there is a water body on or near the project.
- K. <u>Non-stormwater discharges</u>. Sources of non-stormwater listed in Part I.B.10 of this permit that are combined with stormwater discharges associated with construction activity shall be identified in the plan. This list shall be site specific non-stormwater discharges.
- L. <u>Post-Construction Stormwater Management</u>. The operator is required to provide a description of measures that will be installed during the construction process to control pollutants in stormwater discharges that will occur after construction operations have been completed. Structural measures shall be placed on upland soils to the degree attainable. The installation of these devices may be subject to Section 404 (Corps of Engineers) of the Clean Water Act. This permit only addresses the installation of stormwater management measures, and not the ultimate operation and maintenance of such structures after the construction activities have been completed and the site has undergone final stabilization. However, post-construction stormwater BMPs that discharge pollutants from a point source once construction is completed may need authorization under a separate DEQ NPDES permit. Such practices may include but are not limited to:
  - infiltration of runoff onsite;
  - flow attenuation by use of open vegetated swales and natural depressions;
  - stormwater retention structures;
  - stormwater detention structures (including wet ponds);
  - sequential systems, which combine several practices.

A goal of at least eighty percent 80 % removal of total suspended solids from these flows which exceed predevelopment levels should be used in designing and installing stormwater management controls (where practicable). Where this goal is not met, the operator shall provide justification for rejecting each practice listed above based on site conditions.

- M. <u>Applicable State or Local Programs</u>. The SWPPP shall be updated as necessary to reflect any revisions to applicable federal, state, or local requirements that affect the stormwater controls implemented at the site.
- N. <u>Inspections</u>. Inspections shall be conducted by qualified personnel (provided by the operator). Inspections shall include all areas of the site disturbed by construction activity and construction support activities located off site that are exposed to precipitation and to stormwater. Inspectors shall look for evidence of, or the potential for, pollutants entering

the stormwater conveyance system. All stormwater control measures shall be observed to ensure proper installation, operation, and maintenance. Discharge locations shall be inspected to determine whether all stormwater control measures are effective in preventing significant impacts to waters of the State or offsite, where accessible. Where discharge locations are inaccessible, nearby downstream locations shall be inspected to the extent that such inspections are practicable. Locations where vehicles enter or exit the site shall be inspected for evidence of off-site sediment tracking. Inspections may not be required if the remaining lot(s) within a larger common plan of development or sale disturb less than one acre of land In addition, inspections may not be required on a completed section of a linear project if final stabilization has been completed for that section. Stabilized areas of the project shall be indicated in the SWPPP and show what date they were stabilized. The operator shall ensure that no sediment will leave the lot(s) that are stabilized. These lots shall be identified within the SWPPP and show what date they were stabilized. If the operator is unable to ensure this, then inspections shall continue.

- 1) <u>Inspection Frequency</u>. Inspections shall be conducted in accordance with one of the following schedules listed below. The schedule **must be specified** in the SWPPP.
  - a. At least once every seven (7) calendar days, or
  - b. At least once every fourteen (14) calendar days and within twenty-four (24) hours of the end of a storm event of 0.25 inches or greater (a rain gauge must be maintained on-site).
- 2) <u>Inspection Form</u>. The DEQ inspection form should be used for all inspections. The inspection form shall include all stormwater controls that are being used on site as well as at construction support activities off site. The form is available on DEQ's website <u>www.adeq.state.ar.us</u>. If a different form is used, it shall at a minimum contain the following information:
  - a. Inspector name and title;
  - b. Date of Inspection;
  - c. Amount of rainfall and days since last rain event (only applicable to Part II.A.4.N.1.b);
  - d. Approximate beginning and duration of the storm event;
  - e. Description of any discharges during inspection;
  - f. Locations of discharges of sediment/other pollutants;
  - g. Locations of BMPs in need of maintenance or where maintenance was performed;
  - h. If the BMPs are in working order and if maintenance is required (including when scheduled and completed);
  - i. Locations that are in need of additional controls;
  - j. Location and dates when major construction activities begin, occur or cease;
  - k. Signature of qualified signatory official, in accordance with Part II.B.9.

Additional information may be added to the inspection report at the permittee's discretion.

- 3) <u>Inspection Records</u>. Each report shall be retained as part of the SWPPP for at least three (3) years from the date the site is finally stabilized. Each report shall be signed and have a certification statement in accordance with Parts II.B.9 and 10 of this permit.
- 4) <u>Winter Conditions</u>. Inspections will not be required at construction sites nor the construction support activities located off site where snow cover exists over the entire site for an extended period, and melting conditions do not exist. If there is any runoff from the site at any time during snow cover, melting conditions are considered to be existent at the site and this inspection waiver does not apply. Regular inspections, as required by this permit, are required at all other times as specified in this permit. If winter conditions prevent compliance with the permit, documentation of the beginning and ending date of winter conditions shall be included in the SWPPP.
- 5) <u>Adverse Weather Conditions</u>. Adverse conditions are those that are dangerous or create inaccessibility for personnel, such as local flooding, high winds, or electrical storms, or situations that otherwise make inspections

impractical, such as extended frozen conditions. When adverse weather conditions prevent the inspection of the site, an inspection shall be completed as soon as is safe and feasible. If adverse weather conditions prevent compliance with the permit, documentation of the beginning and ending date of adverse weather conditions shall be included in the SWPPP.

- O. <u>Maintenance</u>. A description of procedures to maintain vegetation, erosion and sediment control measures and other protective measures in good, effective operating condition shall be outlined in the plan. Any repairs that are needed based on an inspection shall be completed, when practicable, before the next storm event, but not to exceed a period of three (3) business days of discovery, or as otherwise directed by state or local officials. However, if conditions do not permit large equipment to be used, a longer time frame is allowed if the condition is thoroughly documented on the inspection form. Maintenance for manufactured controls shall be done at a minimum of the manufacturer's specifications. Maintenance for non-manufactured controls, i.e. check dams and sediment traps, shall be done when 50% of treatment capacity remains.
- P. <u>Employee Training</u>. The permittee/operator is responsible for training personnel, who are responsible for implementing activities identified in the SWPPP, on the components and requirements of the SWPPP and the requirements of the general permit. This includes contractors and subcontractors. Training shall be given by a knowledgeable and qualified trainer. The SWPPP shall identify periodic dates for such training for all personnel and records of training shall be maintained with the SWPPP. Training records that are maintained electronically (i.e. database, etc.) do not need to be maintained with the SWPPP, but shall be accessible upon request. Formal training classes given by Universities or other third-party organizations are not required but recommended for qualified trainers; the permittee is responsible for the content of the training being adequate for personnel to implement the requirements of the permit.
- 5. <u>Plan Certification</u>. The SWPPP Certification shall be signed by either the operator or the cognizant official identified on the NOI. All documents required by the permit and other information requested by the Director shall be signed by operator or by a <u>duly authorized</u> representative of the operator (Please see Part II.B.10 below for certification).

## SECTION B: STANDARD PERMIT CONDITIONS

## 1. <u>Retention of Records</u>.

- A. The operator shall retain records of all Stormwater Pollution Prevention Plans, all inspection reports required by this permit, and records of all data used to complete the NOI to be covered by this permit for a period of at least three (3) years from the date the NOT letter is signed by DEQ. This period may be extended by request of the Director at any time.
- B. The operator shall retain a signed copy of the SWPPP and inspection reports required by this permit at the construction site from the date of project initiation to the date of final stabilization.
- 2. <u>Duty to Comply</u>. The operator shall comply with all conditions of this permit. Any permit noncompliance constitutes a violation of the federal Clean Water Act and the Arkansas Water and Air Pollution Control Act and is grounds for: enforcement action; permit termination, revocation and re-issuance, or modification; or denial of a permit renewal application.
- 3. <u>Penalties for Violations of Permit Conditions</u>. The Arkansas Water and Air Pollution Control Act (Ark. Code Ann. 8-4-101 et seq.) provides that any person who violates any provisions of a permit issued under the Act shall be guilty of a misdemeanor and upon conviction thereof shall be subject to imprisonment for not more than one (1) year, or a criminal penalty of not more than twenty five thousand dollars (\$25,000) or by both such fine and imprisonment for each day of such violation. Any person who violates any provision of a permit issued under the Act may also be subject to civil penalty in such amount as the court shall find appropriate, not to exceed ten thousand dollars (\$10,000) for each day of such violation. The fact that any such violation may constitute a misdemeanor shall not be a bar to the maintenance of such civil action. Any person that purposely, knowingly, or recklessly causes pollution of the water of the state in a manner not otherwise permitted by law and thereby places another person in imminent danger of death or serious bodily injury shall be guilty of a felony and shall be subject to imprisonment, a fine not more than two hundred fifty thousand dollars (\$250,000), or both such fine and imprisonment.
- 4. <u>Continuance of the General Permit</u>. Permittees wishing to continue coverage under this general permit shall submit a Renewal NOI (see Part I.B.4 for where to submit documentation) up to 180 days prior to the expiration date, but no later than thirty (30) days prior to the expiration date. No additional fee is required to be submitted along with the Renewal NOI.

An expired general permit continues in force and effect until a new general permit is issued. If this permit is not re-issued or replaced prior to the expiration date, it will be administratively continued in accordance with Ark. Code Ann. § 8-4-203(m) and remain in force and effect. If a permittee was granted permit coverage prior to the expiration date, the permittee will remain covered by the continued permit until the earliest of:

- A. The effective date of the re-issuance or replacement of this permit and a timely submittal of a renewal NOI by the operator; or
- B. The operator's submittal and DEQ approval of a NOT; or
- C. Issuance and effectiveness of an individual permit for the project's discharges and completion of item B of this section (see Part I.B.24); or
- D. A formal permit decision by DEQ to not re-issue this general permit, at which time operators must seek coverage under an alternative permit (see Part I.B.24).

Small site operators are responsible for ensuring that the site is in compliance with any changes or updates of this general permit by reviewing DEQ's website at:

https://www.adeq.state.ar.us/water/permits/npdes/stormwater/

- 5. <u>Need to Halt or Reduce Activity Not a Defense</u>. It shall not be a defense for an operator in an enforcement action that it would have been necessary to halt or reduce the permitted activity in order to maintain compliance with the conditions of this permit.
- 6. <u>Duty to Mitigate</u>. The operator shall take all reasonable steps to minimize or prevent any discharge or sludge use or disposal in violation of this permit which has reasonable likelihood of adversely affecting human health or the environment.
- 7. <u>Duty to Provide Information</u>. The operator shall furnish to the Director, an authorized representative of the Director, the EPA, a State or local agency reviewing sediment and erosion plans, grading plans, or stormwater management plans, or in the case of a stormwater discharge associated with industrial activity which discharges through a MS4 with an NPDES permit, to the municipal operator of the system, within a reasonable time, any information which is requested to determine compliance with this permit.
- 8. <u>Other Information</u>. When the operator becomes aware that he or she failed to submit any relevant facts or submitted incorrect information in the NOI or in any other report to the Director, he or she shall promptly submit such facts or information.
- 9. <u>Signatory Requirements</u>. All NOIs, reports, or information submitted to the Director shall be signed and certified by the operator.
  - A. All NOI shall be signed as follows:
    - 1) <u>For a corporation</u>: by a responsible corporate officer. For purposes of this section, a responsible corporate officer means:
      - a. A president, treasurer, or vice-president of the corporation in charge of a principal business function, or any other person who performs similar policy or decision-making functions for the corporation; or
      - b. The manager of one or more manufacturing, production, or operating facilities, provided, the manager is authorized to make management decisions which govern the operation of the regulated facility including having the explicit or implicit duty of making major capital investment recommendations, and initiating and directing other comprehensive measures to ensure long term environmental compliance with environmental laws and regulations; the manager can ensure that the necessary systems are established or actions taken to gather complete and accurate information for permit application requirements; and where authority to sign documents has been assigned or delegated to the manager in accordance with corporate procedures.
    - 2) For a partnership or sole proprietorship: by a general partner or the proprietor, respectively;
    - 3) <u>For a municipality, State, Federal or other public agency</u>: by either a principal executive or ranking elected official. For purposes of this section, a principal executive officer of a Federal agency includes:
      - a. The chief executive officer of the agency; or
      - b. A senior executive officer having responsibility for the overall operations of a principal geographic unit of the agency.
  - B. All reports required by the permit and other information requested by the Director shall be signed by a person described

above or by a <u>duly authorized</u> representative of that person. A person is a duly authorized representative only if:

- 1) The authorization is made in writing by a person described above and submitted to the Director;
- 2) The authorization specifies either an individual or a person having responsibility for the overall operation of the regulated facility or activity, such as the position of plant manager, operator of a well or a well field, superintendent, or position of equivalent responsibility, or position of equivalent responsibility for environmental matters for the company (A duly authorized representative may thus be either a named individual or any individual occupying a named position); and
- 3) <u>Changes to authorization</u>. If an authorization under this Part is no longer accurate because a different individual or position has responsibility for the overall operation of the facility, a new authorization satisfying the above requirements shall be submitted to the Director prior to or together with any reports, information, or applications to be signed by an authorized representative.
- 10. <u>Certification</u>. Any person signing a document under this section shall make the following certification:

"I certify under penalty of law that this document and all attachments such as Inspection Form were prepared under my direction or supervision in accordance with a system designed to ensure that qualified personnel properly gather and evaluate the information submitted. Based on my inquiry of the person or persons who manage the system, or those persons directly responsible for gathering the information, the information submitted is, to the best of my knowledge and belief, true, accurate, and complete. I am aware that there are significant penalties for submitting false information, including the possibility of fine and imprisonment for knowing violations."

Note: For this permit only, "this document" refers to the Stormwater Pollution Prevention Plan, "attachments" refers to the site map and inspection forms, and "system" is referencing the project site.

- 11. <u>Penalties for Falsification of Reports</u>. The Arkansas Water and Air Pollution Control Act provides that any person who knowingly makes any false statement, representation, or certification in any application, record, report, plan or other document filed or required to be maintained under this permit shall be subject to civil penalties specified in Part II.B.3 of this permit and/or criminal penalties under the authority of the Arkansas Water and Air Pollution Control Act (Ark. Code Ann. 8-4-101 et seq.).
- 12. <u>Penalties for Tampering</u>. The Arkansas Water and Air Pollution Control act provides that any person who falsifies, tampers with, or knowingly renders inaccurate any monitoring device or method required to be maintained under the Act shall be guilty of a misdemeanor and upon conviction thereof shall be subject to imprisonment for not more than one (1) year or a fine of not more than twenty five thousand dollars (\$25,000) or by both such fine and imprisonment.
- 13. <u>Oil and Hazardous Substance Liability</u>. Nothing in this permit shall be construed to preclude the institution of any legal action or relieve the operator from any responsibilities, liabilities, or penalties to which the operator is or may be subject under Section 311 of the Clean Water Act or Section 106 of the Comprehensive Environmental Response, Compensation, and Liability Act (CERCLA).
- 14. <u>Property Rights</u>. The issuance of this permit does not convey any property rights of any sort or any exclusive privileges, nor does it authorize any injury to private property, any invasion of personal rights, or any infringement of Federal, State, or local laws or regulations.
- **15.** <u>Severability</u>. The provisions of this permit are severable. If any provisions of this permit or the application of any provision of this permit to any circumstance is held invalid, the application of such provisions to other circumstances and the remainder of this permit shall not be affected thereby.

- 16. <u>Transfers</u>. This permit is not transferable to any person except after notice to the Director. A transfer form shall be submitted to DEQ as required by this permit.
- 17. <u>Proper Operation and Maintenance</u>. The operator shall at all times:
  - A. Properly operate and maintain all systems of treatment and control (and related appurtenances) which are installed or used by the operator to achieve compliance with the conditions of this permit. This provision requires the operation of backup or auxiliary facilities or similar systems which are installed by an operator only when the operation is necessary to achieve compliance with the conditions of the permit.
  - B. Provide an adequate operating staff which is duly qualified to carry out operation, inspection, maintenance, and testing functions required to ensure compliance with the conditions of this permit.
- **18.** <u>Inspection and Entry</u>. The operator shall allow the Director, the EPA, or an authorized representative, or, in the case of a construction site which discharges to a municipal separate storm sewer, an authorized representative of the municipal operator of the separate sewer system receiving the discharge, upon the presentation of credentials and other documents as may be required by law, to:
  - A. Enter upon the operator's premises where a regulated facility or activity is located or conducted, or where records shall be kept under the conditions of this permit;
  - B. Have access to and copy, at reasonable times, any records that shall be kept under the conditions of this permit;
  - C. Inspect at reasonable times any facilities or equipment, including monitoring and control equipment and practices or operations regulated or required by the permit;
  - D. Sample or monitor at reasonable times, for the purposes of assuring permit compliance or as otherwise authorized by the CWA, any substances or parameters at any location on the permitted property.
- **19.** <u>**Permit Actions.**</u> This permit may be modified, revoked and reissued, or terminated for any cause including, but not limited to, the following;
  - A. Violation of any terms or conditions of this permit;
  - B. Obtaining this permit by misrepresentation or failure to fully disclose all relevant facts;
  - C. A change in any conditions that requires either a temporary or permanent reduction or elimination of the authorized discharge;
  - D. A determination that the permitted activity endangers human health or the environment and can only be regulated to acceptable levels by permit modification or termination; or
  - E. Failure of the operator to comply with the provisions of DEQ Rule 9 (Fee Rule). Failure to promptly remit all required fees shall be grounds for the Director to initiate action to terminate this permit under the provisions of 40 C.F.R. §122.64 and §124.5(d), as adopted by reference in DEQ Rule 6, and the provisions of DEQ Rule 8.

## 20. <u>Re-Opener Clause</u>.

- A. If there is evidence indicating potential or realized impacts on water quality due to any stormwater discharge associated with industrial activity covered by this permit, the operator of such discharge may be required to obtain an individual permit or an alternative general permit in accordance with Part I.B.24 of this permit, or the permit may be modified to include different limitations and/or requirements.
- B. Permit modification or revocation will be conducted in accordance with the provisions of 40 C.F.R. §122.62, §122.63, §122.64 and §124.5, as adopted by reference in DEQ Rule 6.
- 21. <u>Local Requirements</u>. All dischargers shall comply with the lawful requirements of municipalities, counties, drainage districts, and other local agencies regarding any discharges of stormwater to storm drain systems or other water sources under their jurisdiction, including applicable requirements in municipal stormwater management programs developed to

comply with the DEQ permits. Dischargers shall comply with local stormwater management requirements, policies, or guidelines including erosion and sediment control.

22. <u>Applicable Federal, State, or local Requirements</u>. Permittees are responsible for compliance with all applicable terms and conditions of this permit. Receipt of this permit does not relieve any operator of the responsibility to comply with any other applicable federal, state or local statute, ordinance policy, or regulation. Nothing in this permit shall be construed to preclude the institution of any legal action or enforcement actions or relieve the permittee from any responsibilities, liabilities, or penalties established pursuant to any applicable local state, or federal law or regulation.

**New Facility For: Butler Center 1109 N Reynolds Road** Bryant, AR 72022

## STORM WATER MAINTENANCE PLAN

The Reynolds Road Storage owner will be responsible for the inspection and maintenance of the stormwater detention pond located on its.

Inspections are to be scheduled as directed in this document. All documentation on scheduled inspections, dates of inspections, and maintenance completed shall be retained by the Reynolds Road Storage owner for a period of three years.

## **DETENTION PIPES**


Annual Maintenance (as applicable):

Check pipes for sediment in-fill, clean when necessary []

[] Check outlets for clogging with trash or dead vegetation, clean when necessary

Michael Butler Butler Wealth Capital, LLC

03072023 date



## NEW FACILITY FOR: BUTLER CENTER CITY OF BRYANT, AR DRAINAGE CALCULATIONS – SUMMARY 3/2/2023

## **DESCRIPTION OF PROJECT**

Butler center is an approximately 1.51 Acre development located in the City of Bryant, Arkansas approximately a mile south of Reynolds Road. There are three drainage basins on the site. Eastern and Southern basins are small and will not be detained. The large basin will be detained in a pipe network storage located in the western end of the site. The detention for the storage network will be underground in 30" HDPE pipe.

Stormwater Calculations were prepared with the intent to comply with the City of Bryant's Drainage Code. The primary intent of this analysis is to produce a drainage system adequately sized to convey post development runoff while attenuating post development discharge levels equal to or less than pre development flows.

Hydraulic calculations were made using the Rational Method. Design frequencies were analyzed for 2, 5, 10, 25, 50, and 100 year return periods.

These calculations are divided into the following sections:

**Summary of Drainage Basins** 

Summary of Inlets

**Summary of Pipes** 

**Pipe Network Storage Summary** 

## Appendices

Exhibit A – Pre-Development Drainage Basins

Exhibit B – Post-Development Drainage Basins

## NEW FACILITY FOR: BUTLER CENTER CITY OF BRYANT, AR DRAINAGE CALCULATIONS – SUMMARY 3/2/2023

### SUMMARY OF DRAINAGE BASINS

#### PRE-DEVELOPMENT CONDITIONS

There are three drainage basins on the site. Basin 1 drains to east side and Basin 3 drains to south side of the site. This discharge will not be captured. Basin 2 is developed. This discharge will be captured. The existing site is a mixture of gravel, grass and a building.

## POST-DEVELOPMENT CONDITIONS

As previously described, this site is being developed into a commercial facility. Slopes range from 1% to 8%. Runoff drains from the developed areas to underground detention in the south western section of the development.

## **SUMMARY OF INLETS**

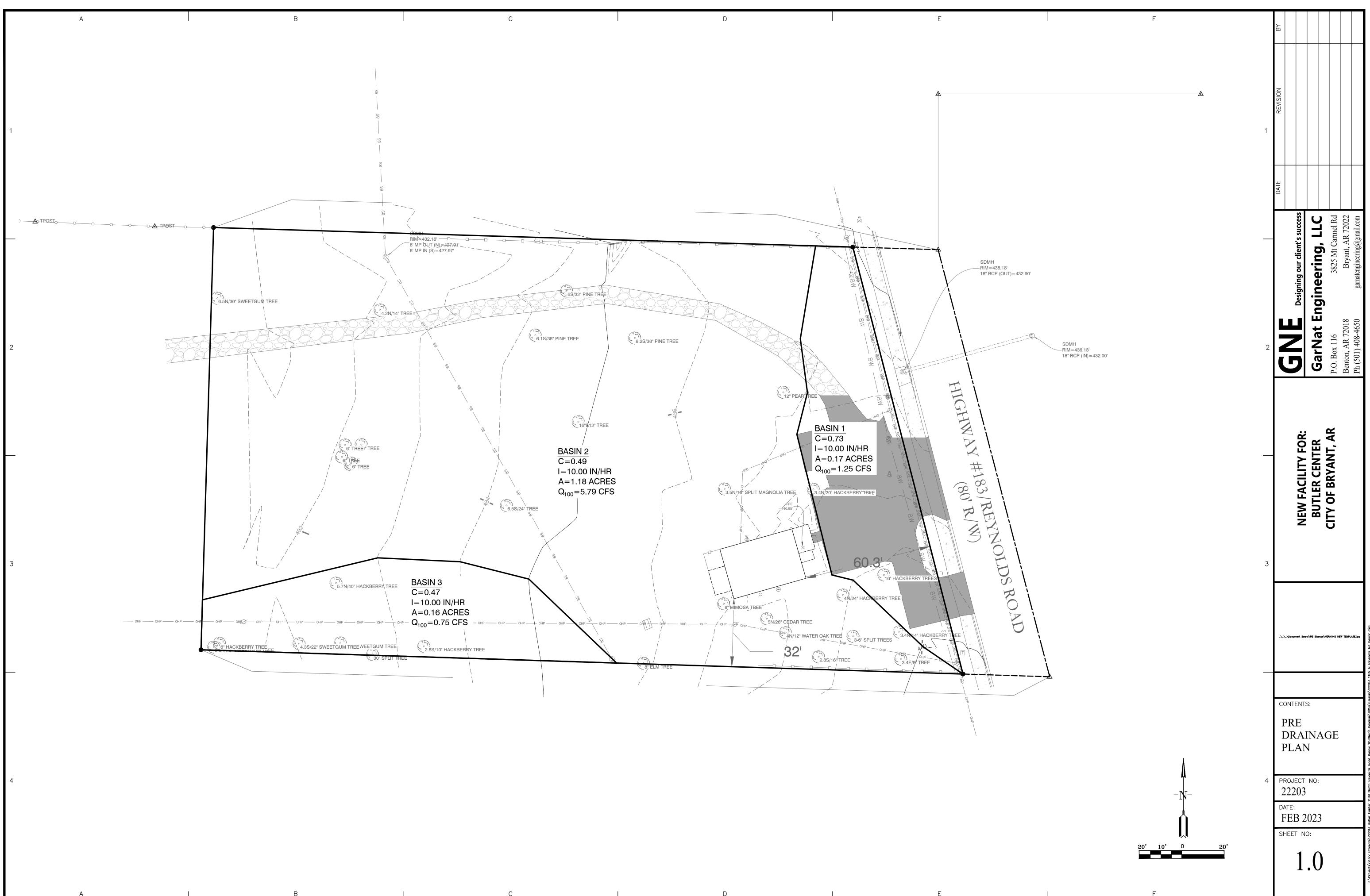
On the drainage plan you will see labels for all of the inlets for these calculations. The flows shown are for the 10-year return storm. The distance from the face of the curb to the center of the street is 15 feet.

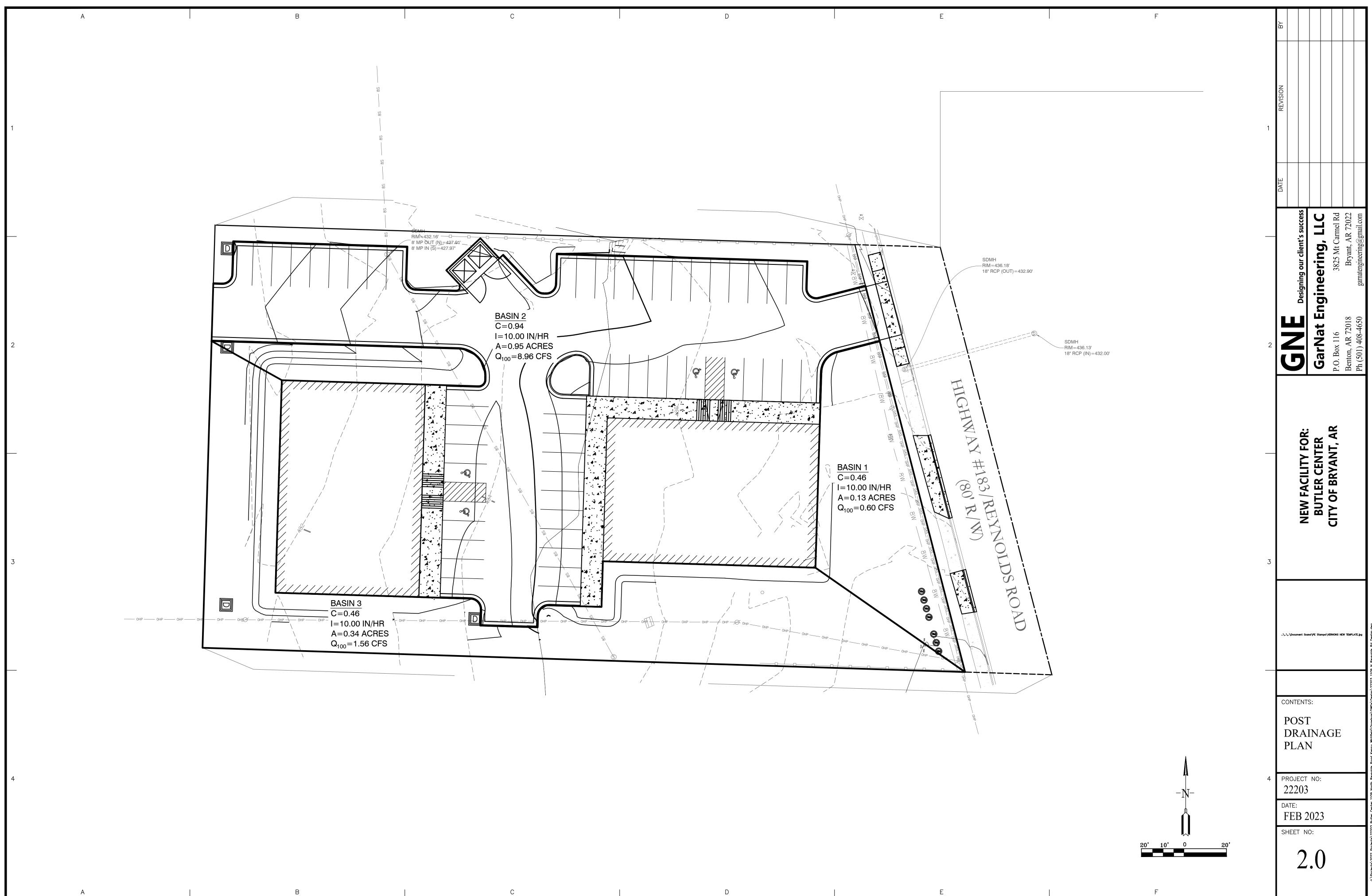
#### **SUMMARY OF PIPES**

All pipes used in this project are HDPE and RCP. Therefore, a manning's of 0.012 was used on all pipes in the analysis.

## PIPE NETWORK STORAGE SUMMARY

The pipe network storage in these calculations detains flows from all of the runoff of the site. The pipe network storage is located in the south western portion of the property. Water collected in the storm water system is discharged into the pipe network via curb inlets. The pipe network storage is made of 263 linear feet of 30" HDPE and RCP pipe and has a volume of 1,289 cf. A concrete control structure is constructed on the southern end of the pipe network storage. This control structure uses a slotted weir to limit the discharge through the structure to that of the 2, 10, 25, 50, and 100-year pre-development flow. The pipe network storage is designed to hold the 100-year storm event.





#### Stormwater Calcs - Butler Center Using Rational Method

#### Pre-development

#### Calculated Tc values - Drainage Basin 1 & 3

Tc =	<u>56 * L^.6 * n^.6</u>	seconds
	i^.4 * S^.3	
L1 =	100	feet
n1 =	0.03	
S1 =	0.032	ft/ft
$I_{assumed} =$	8.40	inches
Tc <sub>calculated</sub>	130	seconds
Tc <sub>calculated</sub>	2.16	minutes
Tc =	2.16	minutes
I =	8.40	inches
Use Tc =	5.00	minutes

### Tc for 25-yr Storm from Exhibit 400-1 of Bryant Drainage Manual i for 25-yr Storm from Exhibit 400-1 of Bryant Drainage Manual

I <sub>100 =</sub>	10 Inches	I <sub>10 =</sub>	7.2 Inches
l <sub>50 =</sub>	9.2 Inches	I <sub>5 =</sub>	6.5 Inches
I <sub>25 =</sub>	8.40 Inches	l <sub>2 =</sub>	5.6 Inches

#### Calculated Tc values - Drainage Basin 2

i it values - Dialilage Dasili z										
Tc =	<u>56 * L^.6 * n^.6</u>	seconds								
	i^.4 * S^.3									
L1 =	320	feet								
n1 =	0.03									
S1 =	0.032	ft/ft								
$I_{assumed} =$	8.40	inches								
$Tc_{calculated}$	261	seconds								
$Tc_{calculated}$	4.35	minutes								
Tc =	4.35	minutes								
1 =	8.40	inches								
Use Tc =	5.00	minutes								

# Tc for 25-yr Storm from Exhibit 400-1 of Bryant Drainage Manual i for 25-yr Storm from Exhibit 400-1 of Bryant Drainage Manual

I <sub>100 =</sub>	10 Inches	l <sub>10 =</sub>	7.2 Inches
I <sub>50 =</sub>	9.2 Inches	I <sub>5 =</sub>	6.5 Inches
I <sub>25 =</sub>	8.40 Inches	l <sub>2 =</sub>	5.6 Inches

#### Stormwater Calcs - Butler Center Using Rational Method

#### Post-development

#### Calculated Tc values - Drainage Basin 1, 2 & 3

Tc =	<u>56 * L^.6 * n^.</u>	<u>6</u> seconds
	i^.4 * S^.3	
L1 =	320	feet
n1 =	0.013	
S1 =	0.035	ft/ft
$I_{assumed} =$	8.40	inches
$Tc_{calculated}$	15	54 seconds
$Tc_{calculated}$	2.5	6 minutes
Tc =	2.56	minutes
I =	8.40	inches
Use Tc =	5.00	minutes

# Tc for 25-yr Storm from Exhibit 400-1 of Bryant Drainage Manual i for 25-yr Storm from Exhibit 400-1 of Bryant Drainage Manual

l <sub>100 =</sub>	10 Inches	I <sub>10 =</sub>	7.2 Inches
l <sub>50 =</sub>	9.2 Inches	I <sub>5 =</sub>	6.5 Inches
l <sub>25 =</sub>	8.40 Inches	I <sub>2 =</sub>	5.6 Inches

#### Stormwater Calcs - Butler Center using Rational Method

#### Pre-development

#### Calculated C values - Drainage Basin 1

	Area	C <sub>100</sub>	C <sub>50</sub>	C25	C <sub>10</sub>	C₅	C <sub>2</sub>
		T				T	
Greenspace	0.08	0.47	0.43	0.4	0.36	0.34	0.31
Driveway	0.09	0.97	0.92	0.88	0.83	0.8	0.75
Total Area =	0.17	0.73	0.69	0.65	0.61	0.58	0.54

	Area	C <sub>100</sub>	C <sub>50</sub>	C <sub>25</sub>	C <sub>10</sub>	C <sub>5</sub>	C <sub>2</sub>
Greenspace	1.09	0.47	0.43	0.4	0.36	0.34	0.31
Gravel	0.07	0.65	0.55	0.5	0.35	0.3	0.25
Roof	0.02	0.97	0.92	0.88	0.83	0.8	0.75
Total Area =	1.18	0.49	0.45	0.42	0.37	0.35	0.32

#### Calculated C values - Drainage Basin 3

	Area	<b>C</b> <sub>100</sub>	C <sub>50</sub>	C <sub>25</sub>	C <sub>10</sub>	C₅	C <sub>2</sub>
Greenspace	0.16	0.47	0.43	0.4	0.36	0.34	0.31
Total Area =	0.16	0.47	0.43	0.40	0.36	0.34	0.31

(C values taken from Table 400-2 of City of Bryant Drainage Manual)

Flat, 0-2%

Road

(C values taken from Table 400-2 of City of Bryant Drainage Manual)

Flat, 0-2% Gravel Roof

(C values taken from Table 400-2 of City of Bryant Drainage Manual)

Flat, 0-2%

#### **Stormwater Calcs - Butler Center** using Rational Method

#### Post-development

#### Calculated C values - Drainage Basin 1

	Area	C <sub>100</sub>	C <sub>50</sub>	C <sub>25</sub>	C <sub>10</sub>	C <sub>5</sub>	C <sub>2</sub>
Greenspace	0.13	0.46	0.42	0.39	0.35	0.32	0.29
Total Area =	0.13	0.46	0.42	0.39	0.35	0.32	0.29

(C values taken from Table 400-2 of City of Bryant Drainage Manual)

Good Condition, Average 2-7%

#### Calculated C values - Drainage Basin 2

	Area	C <sub>100</sub>	C <sub>50</sub>	C <sub>25</sub>	C <sub>10</sub>	C <sub>5</sub>	C <sub>2</sub>
Greenspace	0.05	0.46	0.42	0.39	0.35	0.32	0.29
Roof/Pavement	0.90	0.97	0.92	0.88	0.83	0.8	0.75
Total Area =	0.95	0.94	0.89	0.85	0.80	0.77	0.73

(C values taken from Table 400-2 of City of Bryant Drainage Manual)

Good Condition, Average 2-7%

Road

#### Calculated C values - Drainage Basin 3

#### $C_2$ Area C<sub>100</sub> C<sub>50</sub> C<sub>25</sub> **C**<sub>10</sub> C₅

Greenspace	0.34	0.46	0.42	0.39	0.35	0.32	0.29
Total Area =	0.34	0.46	0.42	0.39	0.35	0.32	0.29

(C values taken from Table 400-2 of City of Bryant Drainage Manual)

Good Condition, Average 2-7%

#### Stormwater Calcs - Butler Center using Rational Method

Pre-development												
Drainage Basin 1												
Ū.	Q <sub>100</sub> =	1.25 CFS	Q <sub>50</sub> =	1.08 CFS	Q <sub>25</sub> =	0.93 CFS	Q <sub>10</sub> =	0.75 CFS	Q <sub>5</sub> =	0.64 CFS	Q <sub>2</sub> =	0.52 CFS
	c =	0.73	c =	0.69	c =	0.65	c =	0.61	c =	0.58	c =	0.54
	i=	10.00 in/hr	i=	9.20 in/hr	i=	8.40 in/hr	i=	7.20 in/hr	i=	6.50 in/hr	i=	5.60 in/hr
	A=	0.17 acres	A=	0.17 acres	A=	0.17 acres	A=	0.17 acres	A=	0.17 acres	A=	0.17 acres
Drainage Basin 2												
	Q <sub>100</sub> =	5.79 CFS	Q <sub>50</sub> =	4.85 CFS	Q <sub>25</sub> =	4.12 CFS	Q <sub>10</sub> =	3.13 CFS	Q5 =	2.66 CFS	Q <sub>2</sub> =	2.08 CFS
	c =	0.49	c =	0.45	c =	0.42	c =	0.37	c =	0.35	c =	0.32
	i=	10.00 in/hr	i=	9.20 in/hr	i=	8.40 in/hr	i=	7.20 in/hr	i=	6.50 in/hr	i=	5.60 in/hr
	A=	1.18 acres	A=	1.18 acres	A=	1.18 acres	A=	1.18 acres	A=	1.18 acres	A=	1.18 acres
Drainage Basin 3												
	Q <sub>100</sub> =	0.75 CFS	Q <sub>50</sub> =	0.63 CFS	Q <sub>25</sub> =	0.54 CFS	Q <sub>10</sub> =	0.41 CFS	Q <sub>5</sub> =	0.35 CFS	Q <sub>2</sub> =	0.28 CFS
	c =	0.47	c =	0.43	c =	0.40	c =	0.36	c =	0.34	c =	0.31
	i=	10.00 in/hr	i=	9.20 in/hr	i=	8.40 in/hr	i=	7.20 in/hr	i=	6.50 in/hr	i=	5.60 in/hr
	A=	0.16 acres	A=	0.16 acres	A=	0.16 acres	A=	0.16 acres	A=	0.16 acres	A=	0.16 acres
Post-development												
Drainage Basin 1												
in and be basin 1	Q <sub>100</sub> =	0.60 CFS	Q <sub>50</sub> =	0.50 CFS	Q <sub>25</sub> =	0.43 CFS	Q <sub>10</sub> =	0.33 CFS	Q <sub>5</sub> =	0.27 CFS	Q <sub>2</sub> =	0.21 CFS
		0.46		0.42	25 C =	0.39	c =	0.35		0.32	2 c =	0.29
	i=	10.00 in/hr	i=	9.20 in/hr	i=	8.40 in/hr	i=	7.20 in/hr	i=	6.50 in/hr	i=	5.60 in/hr
	A=	0.13 acres	A=	0.13 acres	A=	0.13 acres	A=	0.13 acres	A=	0.13 acres	A=	0.13 acres
Drainage Basin 2												
5	Q <sub>100</sub> =	8.96 CFS	Q <sub>50</sub> =	7.81 CFS	Q <sub>25</sub> =	6.82 CFS	Q <sub>10</sub> =	5.50 CFS	Q <sub>5</sub> =	4.78 CFS	Q <sub>2</sub> =	3.86 CFS
	C =	0.94	c =	0.89	c =	0.85	c =	0.80	c =	0.77	c =	0.73
	i=	10.00 in/hr	i=	9.20 in/hr	i=	8.40 in/hr	i=	7.20 in/hr	i=	6.50 in/hr	i=	5.60 in/hr
	A=	0.95 acres	A=	0.95 acres	A=	0.95 acres	A=	0.95 acres	A=	0.95 acres	A=	0.95 acres
Drainage Basin 3												
5	Q <sub>100</sub> =	1.56 CFS	Q <sub>50</sub> =	1.31 CFS	Q <sub>25</sub> =	1.11 CFS	Q <sub>10</sub> =	0.86 CFS	Q <sub>5</sub> =	0.71 CFS	Q <sub>2</sub> =	0.55 CFS
	c =	0.46	c =	0.42	c =	0.39	c =	0.35	c =	0.32	c =	0.29
	i=	10.00 in/hr	i=	9.20 in/hr	i=	8.40 in/hr	i=	7.20 in/hr	i=	6.50 in/hr	i=	5.60 in/hr

#### **Detention Volume**

Pond-1			
for Q100			
	Cundev=	0.49	
	lundev=	10.00	in/hr
	Cdev=	0.94	
	Idev=	10.00	in/hr
	R=	4.52	
	A=	0.95	acres
	Tc=	5.00	minutes
		60	sec/min
Detention Volume=		1,289	cubic feet

R= (Cdev\*Idev)-(Cundev\*Iundev) Detention Volume= R\*A\*Tc\*60 Stormwater Calcs - Butler Center using Rational Method Weir & Detention Pond Sizing

Storm Event	Flow (cfs)
	2.00
Q2 - Pre Basin 2	2.08
Q10 - Pre Basin 2	3.13
Q25 - Pre Basin 2	4.12
Q50 - Pre Basin 2	4.85
Q100 - Pre Basin 2	5.79
Q10 - Post Basin 2	5.50
Q25 - Post Basin 2	6.82
Q100 - Post Basin 2	8.96

## Rectangular Weir

Q2			Q10		_	Q25		_	Q50		_	Q100		
Q (cfs)	CLH^1.5		Q (cfs)	CLH^1.5		Q (cfs)	CLH^1.5		Q (cfs)	CLH^1.5		Q (cfs)	CLH^1.5	
C	2.5		C	2.5		C	2.5		C	2.5		C	2.5	
L	0.5	6"	L	0.5	6"	L	0.5		L	0.5	6"	L	0.5	6"
Н	1.33		Н	1.75		Н	2.17		Н	2.33		Н	2.5	
Q (cfs)	1.92		Q (cfs)	2.89		Q (cfs)	4.00		Q (cfs)	4.45		Q (cfs)	4.94	

Pond Volume	
Volume Required	1289 CF
Use 36" Pipe	
Dia =	30.00
A =	4.91 SF
L (required) =	262.61 FT

## Stormwater Calcs - Butler Center Detention Culverts

PIPE NAME	DIAMETER (IN)	LENGTH (FT)	AREA (SF)	VOLUME (CF)
PIPE 141	30.00	117	4.91	574.47
PIPE 139	30.00	121	4.91	594.11
PIPE 140	30.00	46	4.91	225.86
TOTAL		284		1394.44

Stormwater Calcs - Butler Center Outlet Pipe Capacity

OUTLET CULVERT

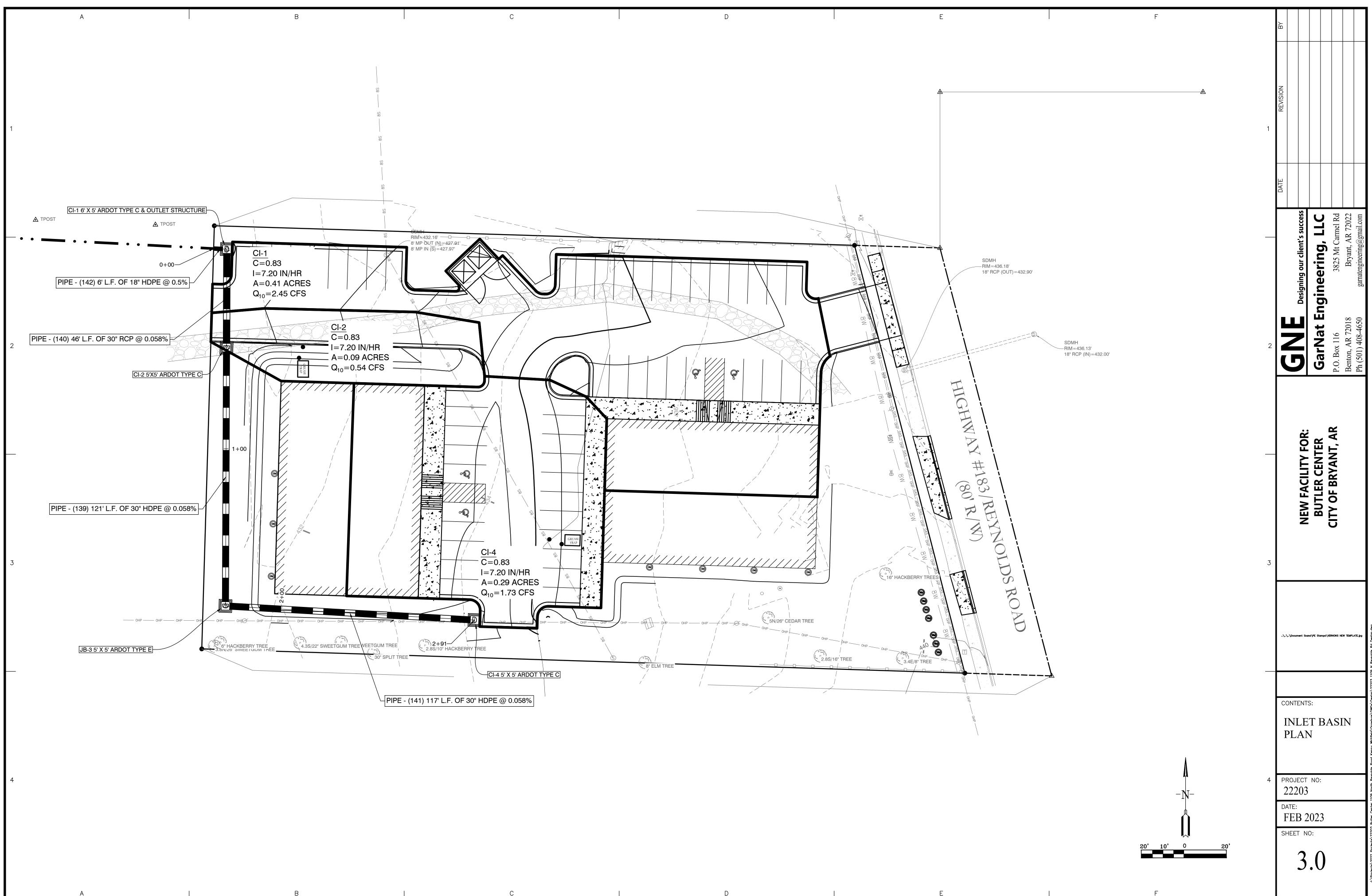
Pipe	From	То	Design Flow (cfs):	Slope (ft/ft):	Diameter (inches)	No. Pipes	Manning's	Area Full (sf)	Wetted Perimeter Full (ft)	Hydraulic Radius Full (ft)	Flow Capacity (cfs)	% Capacity
18" HDPE	East	West	5.79	0.0050	18	1	. 0.012	1.77	4.712	0.375	8.05	72%

## Stormwater Calcs - Butler Center

Ditch Capacity

## Mannings equation for ditch

n= 0.022	based on n f	or open cha	nnel earth v	with short g	rass, few w	veeds	
	Wid	th					
Depth	Bottom	Тор	area	rH	slope	Velocity	Q
(ft)	(ft)	(ft)	(ft^2)		(ft/ft)	(ft/s)	(cfs)
0.75	0.00	4.50	1.69	0.36	1.000%	3.40	5.74



## Stormwater Calcs - Butler Center Using Rational Method

Post-development Basin

## Calculated Tc values - Drainage Basin Cl-1

- Dramage Da		
Tc =	<u>56 * L^.6 * n^.6</u>	seconds
	i^.4 * S^.3	
L1 =	700	feet
n1 =	0.013	Smooth Concrete/Asphalt
S1 =	0.031	ft/ft
I <sub>assumed</sub> =	7.20	inches
$Tc_{calculated}$	271	seconds
$Tc_{calculated}$	4.52	minutes
Tc =	4.52	minutes
I =	7.20	inches
Use Tc =	5.00	minutes

## Stormwater Calcs - Butler Center using Rational Method POST-DEV C VALUES

CI-1					
	Area	C <sub>10</sub>	C <sub>25</sub>	C <sub>100</sub>	(C values taken from Table 400-2 of City of Bryant Drainage Manual)
	0.41	0.83	0.88	0.97	Asphalt/Roof
Total Area =	0.41	0.83	0.88	0.97	
CI-2					
	Area	C <sub>10</sub>	C <sub>25</sub>	<b>C</b> <sub>100</sub>	(C values taken from Table 400-2 of City of Bryant Drainage Manual)
	0.09	0.83	0.88	0.97	Asphalt/Roof
Total Area =	0.09	0.83	0.88	0.97	
CI-4					
CI-4	Area	<b>C</b> <sub>10</sub>	C <sub>25</sub>	C <sub>100</sub>	(C values taken from Table 400-2 of City of Bryant Drainage Manual)
	0.29	0.83	0.88	0.97	Asphalt/Roof
Total Area =	0.29	0.83	0.88	0.97	

## Stormwater Calcs - Butler Center using Rational Method Post Development Flowrates

CI-1				
0-1	Q <sub>10</sub> =	2.45 CFS		
	c =	0.83		
	i=	7.20 in/hr		
	A=	0.41 acres		
CI-2	Q <sub>10</sub> =	0.54 CFS		
	c =	0.83		
	i=	7.20 in/hr		
	A=	0.09 acres		
CI-4				
CI-4	Q <sub>10</sub> =	1.73 CFS		
	c =	0.83		
	i=	7.20 in/hr		
		0.29 acres		

## Stormwater Calcs - Butler Center GUTTER SPREAD 10-YR STORM

<u>CI-1</u>  $\left(\begin{array}{c} \frac{Q^* n}{k_u^* S_x^{1.67*S_L^*0.5}} \right)^{1.375}$ T= Q= Flowrate(cfs) Q 2.45 cfs n=manning's number n 0.012 k=0.56  $k_{u}$ 0.56 S<sub>x</sub>= cross slope S<sub>L</sub>= longitudinal slope  $S_x$ 0.028  $\mathbf{S}_{\mathsf{L}}$ 0.031 T= Gutter Spread <u>5.96</u> ft Т

<u>CI-2</u>

	T=	$\binom{Q^*n}{k_u^* S_x^* 1.67^* S_L^* 0.5}$ .375
Q	0.54 cfs	
n	0.012	
k <sub>u</sub>	0.56	
S <sub>x</sub>	0.03	
SL	0.017	
т	<u>3.62</u> ft	

<u>CI-4</u>

Q n k<sub>u</sub> S<sub>x</sub> S<sub>L</sub> T

Τ=	(	<u>Q* n</u> k <sub>u</sub> * S <sub>x</sub> ^1.67*S <sub>L</sub> ^0.5	<b>)</b> ^.375
1.73 cfs			
0.012			
0.56			
0.028			
0.03			
<u>5.34</u> ft			

## **Stormwater Calcs - Butler Center - CURB INLETS**

10-YEAR STORM				Weir					
				Q	Q=3.0LY^1	.5	Required	Actual	
Area #	Area	I	С	(cfs)	Q (cfs)	Y (ft)	L (ft)	L (ft)	
CI-1	0.41	7.20	0.83	2.45	2.45	0.49	2.38	5	5' box
CI-2	0.09	7.20	0.83	0.54	0.54	0.49	0.52	5	5' box
CI-4	0.29	7.20	0.83	1.73	1.73	0.49	1.68	5	5' box

3825 Mt Carmel Rd. Bryant, AR 72022

## **GarNat Engineering, LLC**

P.O. Box 116 Benton, AR 72018

March 8, 2023

Mr. Truett Smith Bryant Planning Coordinator/Planning Commission Secretary 210 SW 3<sup>rd</sup> Street Bryant, AR 72022

Re: Large Scale Development Commercial Building – Butler Center

Dear Mr. Smith:

Please allow this letter and following list of enclosures to serve as my application for approval of the referenced large scale development. It is my desire that this matter be included on the agenda for your May 2023 City of Bryant Planning Commission Meeting.

#### List of Enclosures

- 2 Full Set Plans
- Affidavit
- 8 copies of Site Plan
- Drainage Study
- Bryant Large Development Checklist
- ADA/ABA Form

If you have questions or need any additional information, please do not hesitate to contact me.

Sincerely, GarNat Engineering, LLC

Vennon J. Williams

Vernon J. Williams, P.E., President

## AFFIDAVIT

I, <u>Michael Butler, Butler Wealth Capital, LLC</u> certify by my signature below that I hereby authorize <u>Vernon Williams of GarNat Engineering, LLC</u> to act as Butler Wealth Capital, LLC's agent regarding the <u>Planning Commission Approval of the proposed development at 1109 N Reynolds Road</u>.

Michael Butler Butler Wealth Capital, LLC

03 07 2023 Date

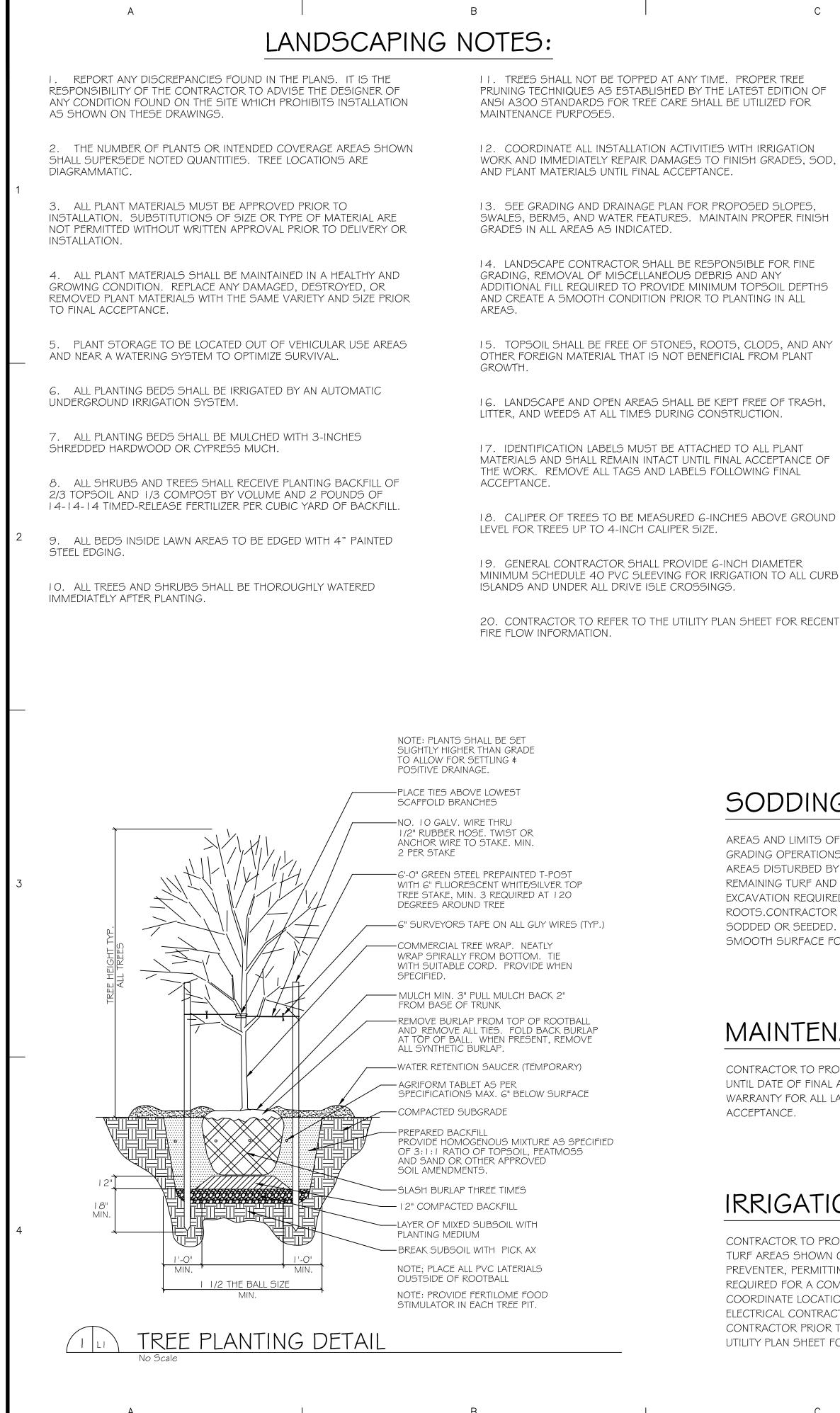
Subscribed and sworn to me a Notary Public on this 7<sup>TH</sup> day of MARCH, 2023.

**Notary Public** 

My Commission Expires:

02-05-2031

p	
	GEORGE P. WOODEN
	Notary Public-Arkansas
	Saline County
	My Commission Expires 02-05-2031
	Commission # 12714343
-	and the second



С	D		E	
		LEGEND:		
OPER TREE EST EDITION OF JTILIZED FOR		PLAN QUA	NTITIES	
			QUANTITY: C	OMMON NAME / BOTA
H IRRIGATION H GRADES, SOD,		$\bigtriangledown$	5	October Glory Red I Acer rubrum ' Octol Glory'
SED SLOPES, PROPER FINISH		$\odot$	46	Compacta Holly Ilex crentata 'Compa
BLE FOR FINE ID ANY OPSOIL DEPTHS TING IN ALL			44	Stella D'Oro Daylily Hemerocallis x Stell
CLODS, AND ANY FROM PLANT			CONTRACTOR	Bermuda Tifway 41
REE OF TRASH, CTION.			TO MEASURE	Cynodon Dactylon v Tifway 419
ALL PLANT ACCEPTANCE OF VING FINAL				

# SODDING OF DISTURBED AREAS

AREAS AND LIMITS OF SODDING ARE INDICATED BASED ON ANTICIPATED DISTURBANCE BY GRADING OPERATIONS. CONTRACTOR TO PROVIDE ADDITIONAL SODDING IN ANY OTHER AREAS DISTURBED BY WORK UNDER THIS CONTRACT. EXCAVATE AND REMOVE ANY REMAINING TURF AND SOIL TO A 4-INCH MINIMUM DEPTH WITHIN NEW SOD AREAS. HAND EXCAVATION REQUIRED WITHIN DRIP LINES OF TREE AREAS TO AVOID DAMAGE TO EXISTING ROOTS.CONTRACTOR TO INSTALL MINIMUM OF 3" OF TOPSOIL TO ALL AREAS TO BE SODDED OR SEEDED. FINE GRADE THE TOPSOIL TO ENSURE POSITIVE DRAINAGE AND A SMOOTH SURFACE FOR SOD INSTALLATION.

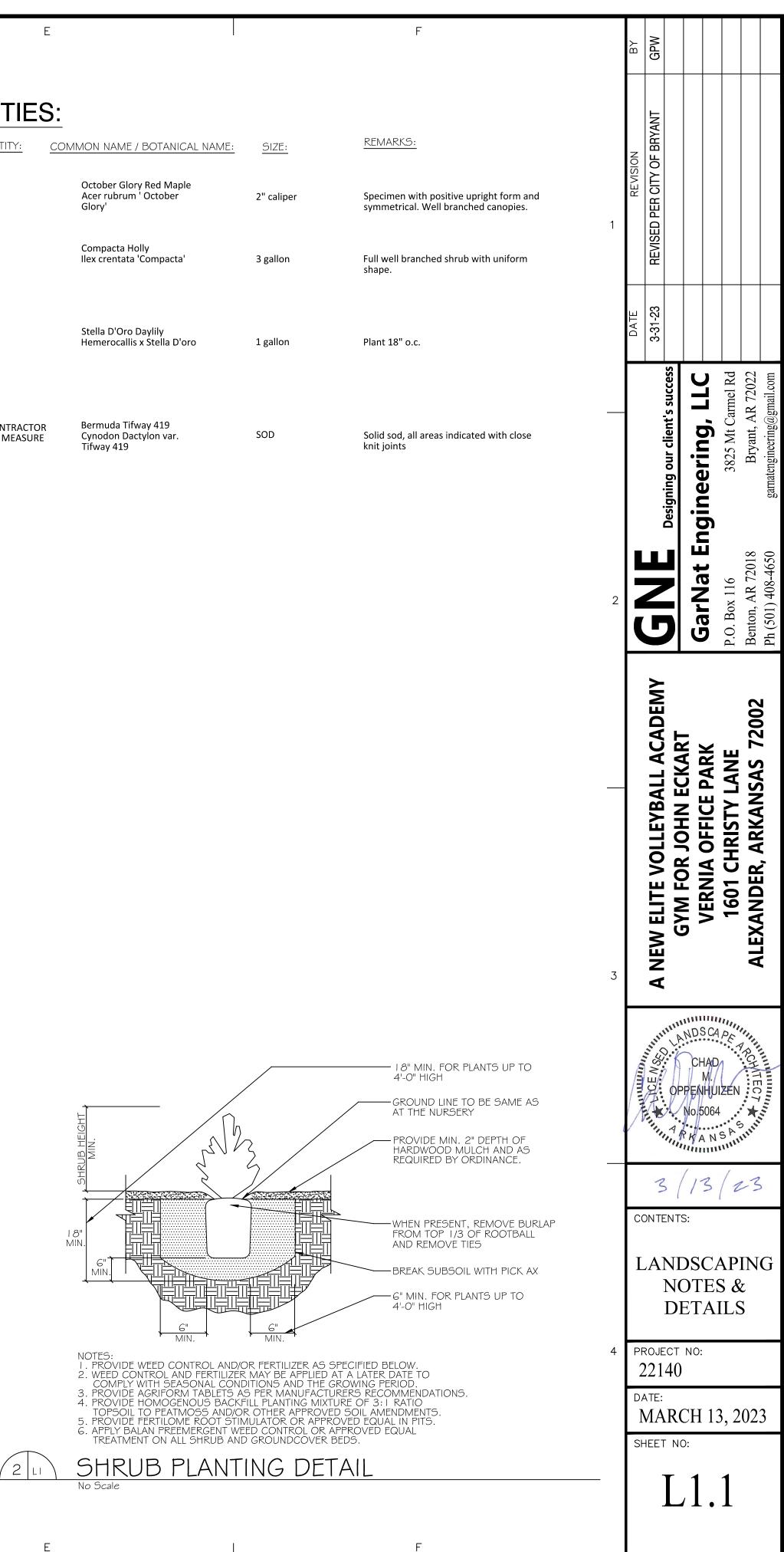
# MAINTENANCE AND WARRANTY

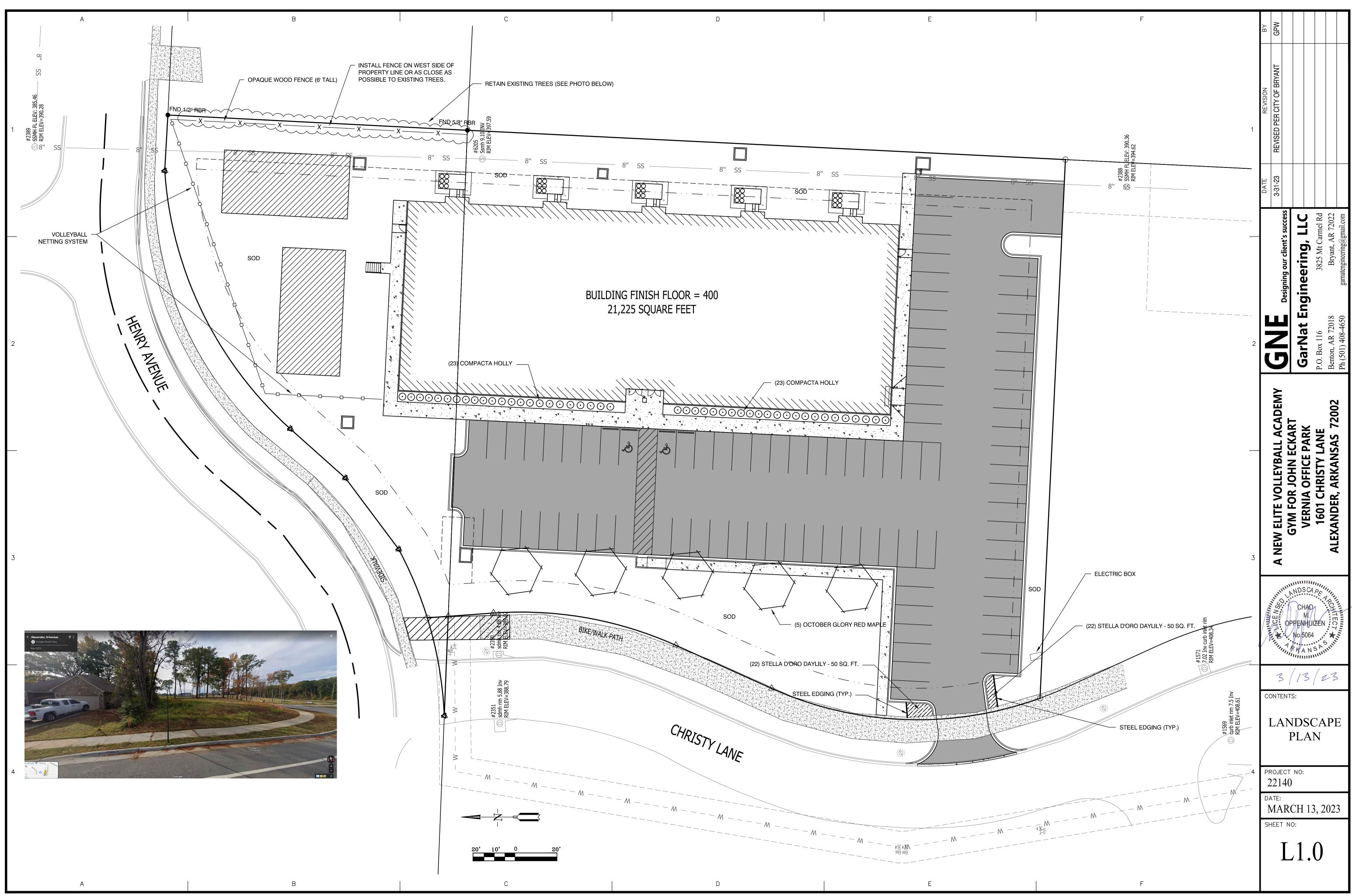
CONTRACTOR TO PROVIDE FULL MAINTENANCE OF INSTALLED LANDSCAPE AND IRRIGATION UNTIL DATE OF FINAL ACCEPTANCE. ADDITIONALLY, CONTRACTOR TO PROVIDE ONE YEAR WARRANTY FOR ALL LANDSCAPE AND IRRIGATION WORK FROM THE DATE OF FINAL

# IRRIGATION SYSTEM

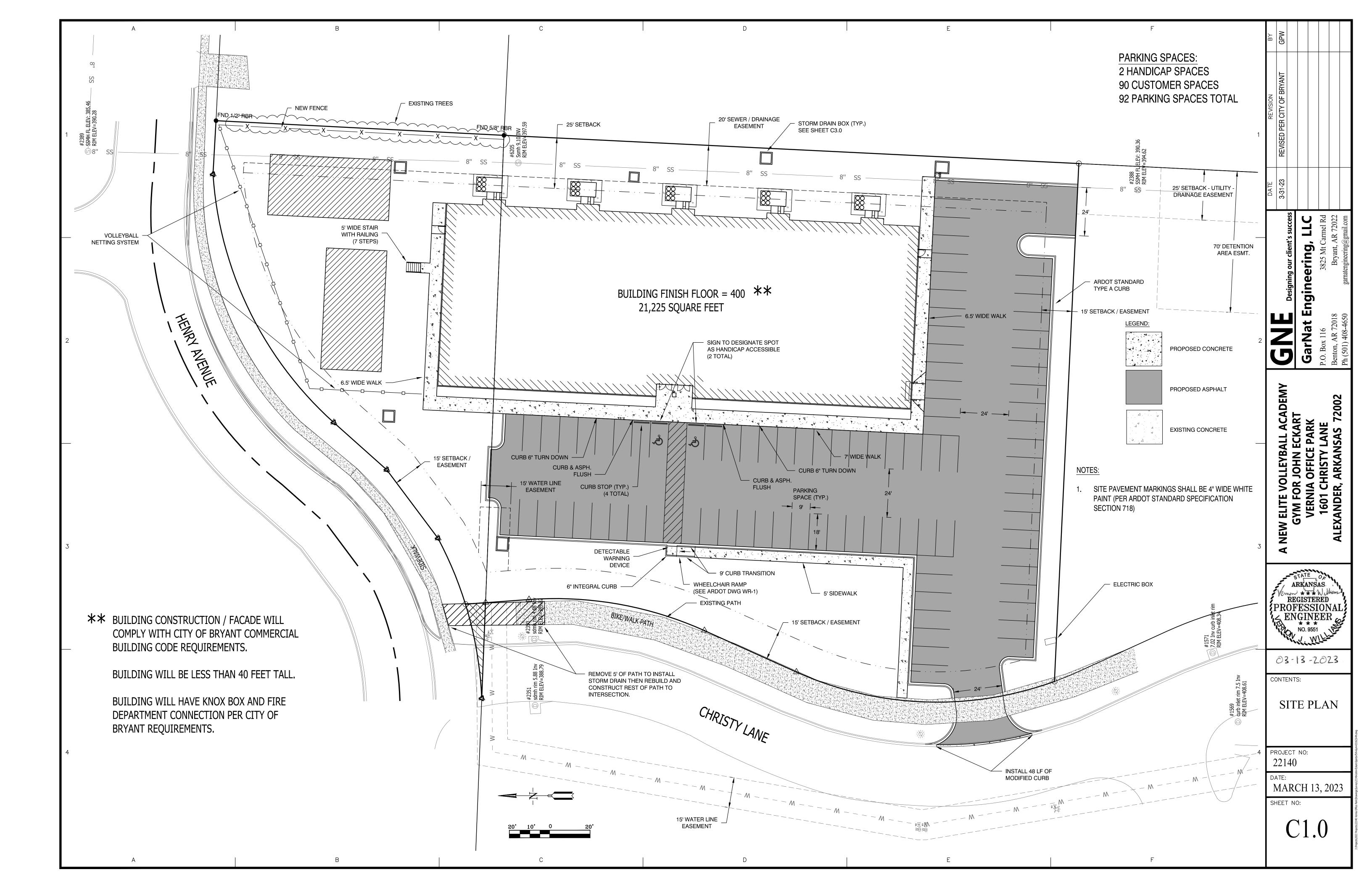
CONTRACTOR TO PROVIDE AUTOMATIC IRRIGATION SYSTEM FOR ALL NEW LANDSCAPE AND TURF AREAS SHOWN ON THE PLANS. SYSTEM WILL REQUIRE PROVIDING BACKFLOW PREVENTER, PERMITTING, POWER CONNECTION, CONTROLLER, AND ALL OTHER WORK REQUIRED FOR A COMPLETE AND FUNCTIONING SYSTEM THAT PROVIDES 100% COVERAGE. COORDINATE LOCATION OF CONTROLLER WITH OWNER, GENERAL CONTRACTOR, AND ELECTRICAL CONTRACTOR. COORDINATE LOCATION OF IRRIGATION SLEEVES WITH GENERAL CONTRACTOR PRIOR TO FULLY MOBILIZING TO SITE. CONTRACTOR TO REFER TO THE UTILITY PLAN SHEET FOR CURRENT FIRE FLOW INFORMATION.

MIN





0. Nrojects 2022 Projects / 22140 Vernia Office Park Drawings \Survey \22140-John-Eckart-Sports-EVA-Gym-0



New Facility For: Elite Voleyball NE Lot of Vernia Bryant, AR 72022

## STORM WATER MAINTENANCE PLAN

The NE Lot of Vernia owner will be responsible for the inspection and maintenance of the stormwater detention pond located on its.

Inspections are to be scheduled as directed in this document. All documentation on scheduled inspections, dates of inspections, and maintenance completed shall be retained by the NE Lot of Vernia owner for a period of three years.

## **DETENTION PIPES**

Annual Maintenance (as applicable):

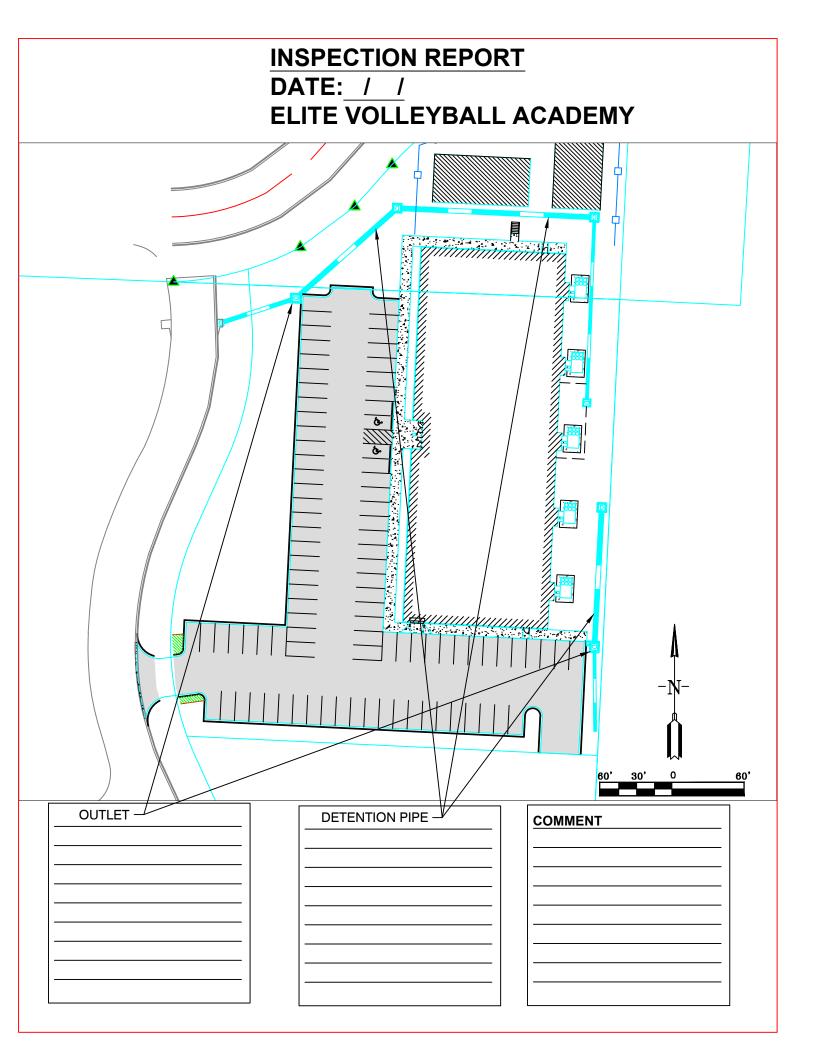
[] Check pipes for sediment in-fill, clean when necessary

[] Check outlets for clogging with trash or dead vegetation, clean when necessary

Schap

John Eckart EVA Real Estate

3/17/2023 Date



Permit No. ARR150000

# SITE WITH AUTOMATIC COVERAGE (LESS THAN 5 ACRES) CONSTRUCTION SITE NOTICE

FOR THE Arkansas Department of Environmental Quality (ADEQ) Storm Water Program NPDES GENERAL PERMIT NO. ARR150000

The following information is posted in compliance with **Part I.B.8.A** of the ADEQ General Permit Number **ARR150000** for discharges of stormwater runoff from sites with automatic coverage. Additional information regarding the ADEQ stormwater program may be found on the internet at:

www.adeq.state.ar.us/water/branch\_npdes/stormwater

Permit Number	ARR150000
Contact Name: Phone Number:	John Eckart (786) 256-0080
Project Description (Name, Location, etc.): Start Date: End Date: Total Acres:	Elite Volleyball Academy Gym: Alwander, Ap- 72002
Location of Stormwater Pollution Prevention Plan:	Mailbox on Site

For Construction Sites Authorized under **Part I.B.6.A** (Automatic Coverage) the following certification must be completed:

I \_\_\_\_\_\_ (Typed or Printed Name of Person Completing this Certification) certify under penalty of law that I have read and understand the eligibility requirements for claiming an authorization under Part I.B.2. of the ADEQ General Permit Number ARR150000. A stormwater pollution prevention plan has been developed and implemented according to the requirements contained in Part II.A.2.B & D of the permit. I am aware there are significant penalties for providing false information or for conducted unauthorized discharges, including the possibility of fine and imprisonment for knowing violations.

Signature and Title

Date

# Stormwater Pollution Prevention Plan (SWPPP) for Construction Activity for Small Construction Sites

# National Pollutant Discharge Elimination System (NPDES) General Permit # ARR150000

Prepared for: Elite Volkyball Academy Gym For John Eckart

Date:

Prepared by: GarNat Engineering, LLC

Revised date: 10/20/2016

#### Table of Contents Elite Volleyball Academy Gym Alexander, Arkansas 72002

SWPPP for Construction Activity for Small Construction Sites

Appendix A- ARR150000 Inspection Form

SWPPP Figures

Elite Volleyball Academy Gym Erosion Control Plan

AHTD Standard Drawings:

TEC-1 – Temporary Erosion Control Devices

TEC-4 – Temporary Erosion Control Devices

NPDES ARR150000

Stormwater Pollution Prevention Plan for Construction Activity ARR150000

Project Name and Location: Elite Volley ball Academy Gym, 1601 Christy Lane, Alexander Arkanses 72002 Property Parcel Number (Optional):\_\_\_\_ 8 Operator Name and Address: \_ A. Site Description a. Project description, intended use after NOI is filed: Development of a Volley ball Given

- b. Sequence of major activities which disturb soils: Earthwork, Drainage Structures, Utilities
- c. Total Area: 2º13 Ac Disturbed Area: 2º13 Ac

#### B. Responsible Parties

Be sure to assign all SWPPP related activities to an individual or position; even if the specific individual is not yet known (i.e. contractor has not been chosen).

Individual/Company	Phone Number	Service Provided for SWPPP (i.e., Inspector, SWPPP revisions,
		Stabilization Activities, BMP
		Maintenance, etc.)
John Eckart	786-256-0080	

- C. Receiving Waters
  - a. The following waterbody (or waterbodies) receives stormwater from this construction site: Unnounced tributaries of Own Crak

c. Ultimate Receiving Water:

Red River

- Ouachita River
- Arkansas River

- White River St. Francis River Mississippi River
- D. Site Map Requirements (Attach Site Map):
  - a. Pre-construction topographic view;

Stormwater Pollution Prevention Plan for Construction Activity ARR150000

- b. Direction of stormwater flow (i.e., use arrows to show which direction stormwater will flow) and approximate slopes anticipated after grading activities;
- c. Delineate on the site map areas of soil disturbance and areas that will not be disturbed under the coverage of this permit;
- d. Location of major structural and nonstructural controls identified in the plan;
- e. Location of main construction entrance and exit;
- f. Location where stabilization practices are expected to occur;
- g. Locations of off-site materials, waste, borrow area, or equipment storage area;
- h. Location of areas used for concrete wash-out;
- i. Location of all surface water bodies (including wetlands) with associated natural buffer boundary lines. Identify floodplain and floodway boundaries, if available;
- j. Locations where stormwater is discharged to a surface water and/or municipal separate storm sewer system if applicable,
- k. Locations where stormwater is discharged off-site (should be continuously updated);
- I. Areas where final stabilization has been accomplished and no further construction phase permit requirements apply;
- m. A legend that identifies any erosion and sediment control measure symbols/labels used in the site map and/or detail sheet; and
- n. Locations of any storm drain inlets on the site and in the immediate vicinity of the site.
- E. Stormwater Controls
  - a. Initial Site Stabilization, Erosion and Sediment Controls, and Best Management Practices:
    - i. Initial Site Stabilization: Prion to starting cleaning activities.
    - the BMP's shown on the Frieding Contral Plan will be installed.

ii. Erosion and Sediment Controls: Enosion and sediment controls and shown on the enorion control plan, They will be constructed per AHTD standard details

- iii. If periodic inspections or other information indicates a control has been used inappropriately or incorrectly, the operator will replace or modify the control for site situations: KYes No If No, explain: \_\_\_\_\_
- iv. Off-site accumulations of sediment will be removed at a frequency sufficient to minimize off-site impacts: XYes No

Stormwater Pollution Prevention Plan for Construction Activity ARR150000

.

Page 3

	If No, explain:	(	
v.	Sediment will be removed from sediment traps or sedimentation ponds when design capacity has been reduced by 50%: Yes No If No, explain:		
vi.	Litter, construction debris, and construction chemicals exposed to stormwater shall be prevented from becoming a pollutant source for stormwater discharges: Yes No If No, explain:		
vii.	Off-site material storage areas used solely by the permitted project are being covered by this SWPPP: Yes No (hand one one one of the such If Yes, explain additional BMPs implemented at off-site material storage area:	(siles)	
i. topsoil and se will be nece	zation Practices Description and Schedule: <u>As soon as practical, the contraction</u> <u>ed the distumbed area</u> with a perennuid vegetation, <u>e ded or preguined to extabilize the 80% contrage of</u> Are buffer areas required? <u>Yes</u> No If Yes, are buffer areas being used? <u>Yes</u> No If No, explain why not:	will spread Vegetation Penerybiol Veget	\ ۲۱
	If Yes, describe natural buffer areas:		
iii.	A record of the dates when grading activities occur, when construction activities temporarily or permanently cease on a portion of the site, and when stabilization measures are initiated shall be included with the plan Yes No If No, explain:		
iv.	Deadlines for stabilization: 1. Stabilization procedures will be initiated 14 days after construction activity temporarily ceases on a portion of the site. 2. Stabilization procedures will be initiated immediately in portions		

of the site where construction activities have permanently ceased.

Stormwater Pollution Prevention Plan for Construction Activity ARR150000

Page 4

- c. Structural Practices
  - i. Describe any structural practices to divert flows from exposed soils, store flows, or otherwise limit runoff and the discharge of pollutants from exposed areas of the site: BMPS shown on the energian contract penn will be used to limit sediment from learly provide cite

ii. Describe Velocity Dissipation Devices: \_\_\_\_

- iii. Sediment Basins:
  - Are 10 or more acres draining to a common point? Yes No Is a sediment basin included in the project? Yes No

If Yes, what is the designed capacity for the storage?

3600 cubic feet per acre = : \_\_\_\_\_

or

10 year, 24 hour storm = :\_\_\_\_\_ Other criteria were used to design basin: \_\_\_\_\_

If No, explain why no sedimenta	tion basin was include	ed and
describe required natural buffer	areas and other contr	rols
implemented instead: <u>Nat</u>	appropriate	for these
prone ct.	*	

- F. Other Controls
  - a. Solid materials, including building materials, shall be prevented from being discharged to Waters of the State: 🙀 Yes 🦳 No
  - b. Off-site vehicle tracking of sediments and the generation of dust shall be minimized through the use of:

A stabilized construction entrance and exit

Vehicle tire washing Other controls, describe: <u>\* See below</u>

- c. Temporary Sanitary Facilities: <u>A portable foiled will be provided</u>. The location is shown on the Errosion control Plan.
- The norad adjacent to the properly will be swept to remove all side vehicle lacks. Disturbed arreas will be Revised date: 10/20/2016 watered during construction.

Stormwater Pollution Prevention Plan for Construction Activity ARR150000

- d. Concrete Waste Area Provided:
  - Yes
  - No. Concrete is used on the site, but no concrete washout is provided. Explain why: \_\_\_\_\_

N/A, no concrete will be used with this project

e. Fuel Storage Areas, Hazardous Waste Storage, and Truck Wash Areas:

#### G. Non-Stormwater Discharges

- a. The following allowable non-stormwater discharges comingled with stormwater are present or anticipated at the site:
  - Fire-fighting activities;

Fire hydrant flushings;

Water used to wash vehicles (where detergents or other chemicals are not used) or control dust in accordance with Part II.A.4.H.2;

Potable water sources including uncontaminated waterline flushings; Landscape Irrigation;

Routine external building wash down which does not use detergents or other chemicals;

Pavement wash waters where spills or leaks of toxic or hazardous

materials have not occurred (unless all spilled materials have been removed) and where detergents or other chemicals are not used;

Uncontaminated air conditioning, compressor condensate (See Part I.B.12.C of the permit);,

Uncontaminated springs, excavation dewatering and groundwater (See Part I.B.13.C of the permit);

Foundation or footing drains where flows are not contaminated with process materials such as solvents (See Part I.B.13.C of the permit);

b. Describe any controls associated with non-stormwater discharges present at the

site: BMP's shown on the Errosian Control plan will also be Utilized to prevent sedimentation from leaving site during Comphrise children.

H. Applicable State or Local Programs: The SWPPP will be updated as necessary to reflect any revisions to applicable federal, state, or local requirements that affect the stormwater controls implemented at the site. Yes No

#### I. Inspections

a. Inspection frequency:

Every 7 calendar days

or

At least once every 14 calendar days and within 24 hours of the end of a storm even 0.25 inches or greater (a rain gauge must be maintained on-site) Stormwater Pollution Prevention Plan for Construction Activity ARR150000

b. Inspections:

or

Completed inspection forms will be kept with the SWPPP.

ADEQ's inspection form will be used (See Appendix B)

A form other than ADEQ's inspection form will be used and is attached (See inspection form requirements Part II.A.4.L.2)

- c. Inspection records will be retained as part of the SWPPP for at least 3 years from the date of termination.
- d. It is understood that the following sections describe waivers of site inspection requirements. All applicable documentation requirements will be followed in accordance with the referenced sections.
  - i. Winter Conditions (Part II.A.4.L.4)
  - ii. Adverse Weather Conditions (Part II.A.4.L.5)
- J. Maintenance:

The following procedures to maintain vegetation, erosion and sediment control measures and other protective measures in good, effective operating condition will be followed:  $\underline{\qquad}$ 

Any necessary repairs will be completed, when practicable, before the next storm event, but not to exceed a period of 3 business days of discovery, or as otherwise directed by state or local officials.

#### K. Employee Training:

The following is a description of the training plan for personnel (including
contractors and subcontractors) on this project: Openator will submit
proof of training to evancer Engeneon will preduide
additional training at meanined to ensure that
SWPPP is proporty implemented.

\*\*Note, Formal training classes given by Universities or other third-party organizations are not required, but recommended for qualified trainers; the permittee is responsible for the content of the training being adequate for personnel to implement the requirements of the permit.

\* Built up sediment will be removed from silt fencing when it has reached 1/3 of the height of the fence. Silt fences will be inspected for the depth of sediment, tears, foloric attachment to the fence points, and to see that the fence points are firming in the ground. Temporcarry and the fence points are firming in the ground. Temporcarry and permanent seeding will be impected for base spots, washouts, and healthy growth. Entrance will be inspected for seeiment healthy growth. Entrance will be impected for seeiment healthy growth. Stormwater Pollution Prevention Plan for Construction Activity ARR150000

Certification

"I certify under penalty of law that this document and all attachments such as Inspection Form were prepared under my direction or supervision in accordance with a system designed to ensure that qualified personnel properly gather and evaluate the information submitted. Based on my inquiry of the person or persons who manage the system, or those persons directly responsible for gathering the information, the information submitted is, to the best of my knowledge and belief, true, accurate, and complete. I am aware that there are significant penalties for submitting false information, including the possibility of fine and imprisonment for knowing violations."

Signature of Responsible or Cognizant Official:

Title:\_\_\_\_\_

Date: \_\_\_\_\_

#### **ARR150000** Inspection Form

Appendix A

Inspector Name:	Date of Inspection:		
Inspector Title:			
Date of Rainfall:	Duration of Rainfall:		
Days Since Last Rain Event: days	Rainfall Since Last Rain Event: inches		
Description of any Discharges During Inspection:			

Location of Discharges of Sediment/Other Pollutant (specify pollutant & location):

Locations in Need of Additional BMPs: \_\_\_\_\_

Information on Location of Construction Activities

Location	Activity	Activity	Activity	Stabilization	Stabilization
	Begin Date	Occuring	Ceased	Initiated Date	Complete
		Now (y/n)?	Date		Date

#### Information on BMPs in Need of Maintenance

Location	In Working Order?	Maintenance Scheduled Date	Maintenance Completed Date	Maintenance to be Performed By

Changes required to the SWPPP: \_\_\_\_\_

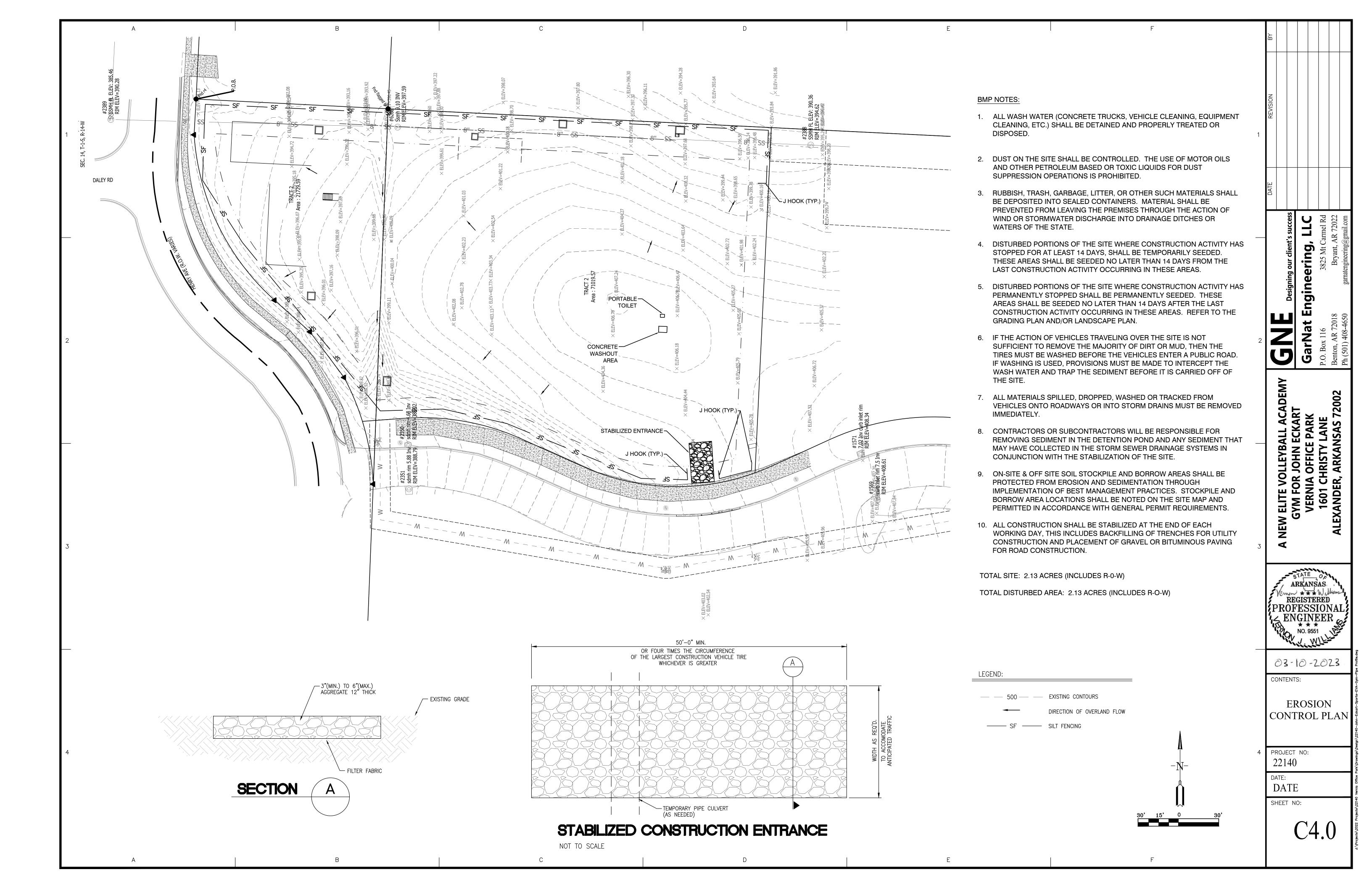
Reasons for changes: \_\_\_\_\_

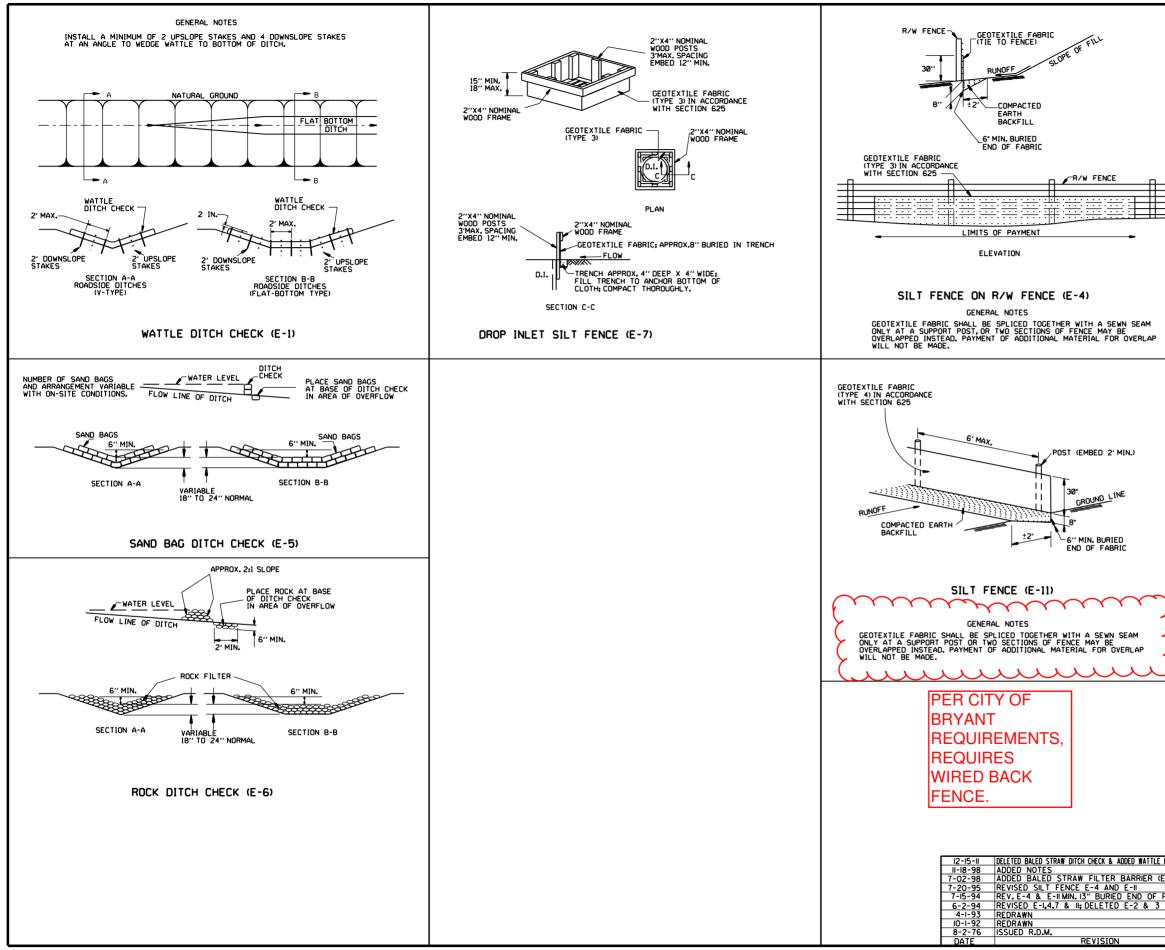
SWPPP changes completed (date): \_\_\_\_\_

"I certify under penalty of law that this document and all attachments such as Inspection Form were prepared under my direction or supervision in accordance with a system designed to ensure that qualified personnel properly gather and evaluate the information submitted. Based on my inquiry of the person or persons who manage the system, or those persons directly responsible for gathering the information, the information submitted is, to the best of my knowledge and belief, true, accurate, and complete. I am aware that there are significant penalties for submitting false information, including the possibility of fine and imprisonment for knowing violations."


Signature of Responsible or Cognizant Official: Date:

Title:





		2. NO GAPS SH	GENERAL NOTES 5 SHALL BE INSTALLED SO THAT THE BINDINGS ARE JUND THE SIDES RATHER THAN ALONG THE TOPS 5 OF THE BALES. THE BALES SHALL BE A MINIMUM 5 IN LENGTH. ALL BE LEFT BETWEEN BALES. W FILTER BARRIERS COMPLETED AND ACCEPTED ASURED BY THE BALE IN PLACE AS AUTHORIZED NEER AND WILL BE PAID FOR AT THE CONTRACT BID PER BALE FOR BALED STRAW DITCH CHECKS.
		EMBANK,	STR. TRAFFIC 24' MIN. (2 LANES) BALED STRAW STAKE (2 PER BALE)
			BALED STRAW FILTER BARRIER (E-2)
DITCH	CHECK		ARKANSAS STATE HIGHWAY COMMISSION
E-2) FABR	IC	7-20-95 6-2-94	TEMPORARY EROSION CONTROL DEVICES
		298-7-28-76 FILMED	STANDARD DRAWING TEC-1



	ARKANSAS STATE HIGHWAY COMMISSION
	TEMPORARY EROSION CONTROL DEVICES
FILMED	STANDARD DRAWING TEC-4

Permit No. ARR150000

#### AUTHORIZATION TO DISCHARGE STORMWATER UNDER THE NATIONAL POLLUTANT DISCHARGE ELIMINATION SYSTEM AND THE ARKANSAS WATER AND AIR POLLUTION CONTROL ACT

In accordance with the provisions of the Arkansas Water and Air Pollution Control Act (Ark. Code Ann. 8-4-101 et seq.), and the Clean Water Act (33 U.S.C. 1251 et seq.), an

#### Operator of Facilities with Stormwater Discharges Associated with Construction Activity

is authorized to discharge to all receiving waters except as stated in Part I.B.11 (Exclusions).

For large construction sites that are eligible for coverage under this General Permit (GP), the Arkansas Department of Energy and Environment - Division of Environmental Quality (DEQ), Office of Water Quality will provide a Notice of Coverage (NOC) with tracking permit number which starts with ARR15 and a copy of the permit to the facility. The cover letter includes the DEQ's determination that a facility is covered under the GP and may specify alternate requirements outlined in the permit.

Small construction sites that are eligible for coverage under this GP will be considered to have automatic coverage under this GP and must follow the permit requirements outlined in Condition 6 of Part I.

Effective Date: November 1, 2021

Expiration Date: October 31, 2026

alar

Digitally signed by Alan J. York DN: cn=Alan J. York, o, ou, email=alan.york@adeq.state.ar.us, c=US Date: 2021.05.04 09:13:53 -05'00'

Alan J. York Associate Director, Office of Water Quality Division of Environmental Quality 05/04/2021

Issue Date

#### PART I PERMIT REQUIREMENTS

Information in Part I is organized as follows:

Section A: Definitions with Included Commentary

Section B: Coverage Under this Permit:

- 1. Permitted Area
- 2. Eligibility
- 3. Responsibilities of the Operator
- 4. Where to Submit
- 5. Requirements for Qualifying Local Program (QLP)
- 6. Requirements for Coverage
- 7. Notice of Intent (NOI) Requirements
- 8. Posting Notice of Coverage (NOC)
- 9. Applicable Federal, State or Local Requirements
- 10. Allowable Non-Stormwater Discharges
- 11. Limitations on Coverage (Exclusions)
- 12. Short Term Activity Authorization (STAA)
- 13. Effluent Limitation Guidelines (ELG)
- 14. Natural Buffer Zones
- 15. Waivers from Permit Coverage
- 16. Notice of Termination (NOT)
- 17. Responsibilities of the Operator of a Larger Common Plan of Development for a Subdivision
- 18. Change in Operator
- 19. Late Notifications
- 20. Failure to Notify
- 21. Maintenance
- 22. Releases in Excess of Reportable Quantities
- 23. Attainment of Water Quality Standards
- 24. Requiring an Individual Permit

### SECTION A: DEFINITIONS WITH INCLUDED COMMENTARY

1. "<u>Arkansas Pollution Control and Ecology Commission</u>" shall be referred to as APC&EC throughout this permit.

2. "<u>Automatic Coverage</u>" is a term used to define the method of coverage for a small construction site.

3. "<u>Best Management Practices (BMPs)</u>" schedules of activities, prohibitions of practices, maintenance procedures, and other management practices to prevent or reduce the discharge of pollutants to waters of the State. BMPs also include treatment requirements, operating procedures, and practices to control construction site runoff, spillage or leaks, sludge or waste disposal, or drainage from raw material storage. According to the EPA BMP manual, the use of hay-bales in concentrated flow areas is not recommended as a BMP.

4. "<u>Cognizant Official</u>" is a duly authorized representative, as defined in Part II.B.9.B.

**5.** "<u>Commencement of Construction</u>" is the initial disturbance of soils (or breaking ground) associated with clearing, grading, or excavating activities or other construction-related activities (e.g., stockpiling of fill material; placement of raw materials at the site).

6. "<u>Contaminated</u>" is a substance the entry of which into the MS4, waters of the State, or Waters of the United States may cause or contribute to a violation of Arkansas water quality standards.

7. "<u>Control Measure</u>" as used in this permit, refers to any Best Management Practice or other method used to prevent or reduce the discharge of pollutants to waters of the State.

**8.** "<u>Construction Activity</u>" earth-disturbing activities, such as the clearing, grading, and excavation of land, and other construction–related activities (e.g., stockpiling of fill material; placement of raw materials at the site) that could lead to the generation of pollutants.

**9.** "<u>Construction Site</u>" is an area upon which one or more land disturbing construction activities occur that in total will disturb one acre or more of land, including areas that are part of a larger common plan of development or sale that may be less than one acre where multiple separate and distinct land disturbing construction activities may be taking place at different times on different schedules but under one plan such that the total disturbed area is one acre or more.

**10.** "Construction Support Activity" a construction-related activity that specifically supports the construction activity and involves earth disturbance of pollutant-generating activities of its own, and can include, but not limited to, activities associated with concrete or asphalt batch plants, equipment staging yards, materials storage areas, excavated material disposal areas, and burrow areas.

11. "<u>CWA</u>" is the Clean Water Act or the Federal Water Pollution Control Act.

12. "Department" is referencing the Department of Energy and Environment.

**13.** "<u>**DEQ**</u>" or "<u>**Division**</u>" is referencing the Division of Environmental Quality. The Division is the governing authority for the National Pollutant Discharge Elimination System program in the state of Arkansas.

14. "<u>Detention Basin</u>" is an area where excess stormwater is stored or held temporarily and then slowly drains when water levels in the receiving channel recede. In essence, the water in a detention basin is temporarily detained until additional room becomes available in the receiving channel.

**15.** "<u>Director</u>" is the Director of the Division of Environmental Quality, or a designated representative.

16. "Discharge" is when used without qualification means the "discharge of a pollutant".

**17.** "<u>Disturbed area</u>" is the total area of the site where any construction activity is expected to disturb the ground surface. This includes any activity that could increase the rate of erosion, including, but not limited to, clearing, grubbing, grading, excavation, demolition activities, haul roads, and areas used for staging. Also included are stockpiles of topsoil, fill material and any other stockpiles with a potential to create additional runoff.

**18.** <u>"Drainageway"</u> is an open linear depression, whether constructed or natural, that functions for the collection and drainage of surface water.

**19.** <u>"Duly Authorized Representative"</u> is a representative of the Responsible Official meeting the requirements specified in Part II.B.9.B.

- 20. "<u>Eligible</u>" refers to being qualified for authorization to discharge stormwater under this general permit.
- 21. "<u>Erosion</u>" is the process by which the land's surface is worn away by the action of wind, water, ice or gravity.
- 22. "<u>ERW</u>" Extraordinary Resource Water, in accordance with Rule 2.
- 23. "<u>ESW</u>" Ecologically Sensitive Waterbodies, in accordance with Rule 2.

24. "<u>Facility</u>" or "<u>Activity</u>" is any NPDES "point source" or any other facility or activity (including land or appurtenances thereto) that is subject to regulation under the NPDES program.

#### 25. "Final Stabilization":

- A. All soil disturbing activities at the site have been completed and either of the two following criteria are met:
  - 1) A uniform (e.g., evenly distributed, without large bare areas) perennial vegetative cover with a density of 80% or more of the native background vegetative cover for the area has been established on all unpaved areas and areas not covered by permanent structures, or
  - 2) Equivalent permanent stabilization measures (such as the use of riprap, gabions, or geotextiles) have been employed.
- B. When background native vegetation will cover less than 100% of the ground (e.g., arid areas, beaches), the 80% coverage criteria is adjusted as follows: if the native vegetation covers 50% of the ground, 80% of 50% ( $0.80 \times 0.50 = 0.40$ ) would require 40% total cover for final stabilization. On a beach with no natural vegetation, no stabilization is required.
- C. For individual lots in residential construction, final stabilization means that either:
  - 1) The homebuilder has completed final stabilization as specified above, or

- 2) The homebuilder has established temporary stabilization including perimeter controls for an individual lot prior to occupation of the home by the homeowner and informing the homeowner of the need for, and benefits of, final stabilization.
- D. For construction projects on land used for agricultural purposes (e.g., pipelines across crop or range land, staging areas for highway construction, etc.), final stabilization may be accomplished by returning the disturbed land to its preconstruction agricultural use. Areas disturbed that were not previously used for agricultural activities, such as buffer strips immediately adjacent to "waters of the State", and areas which are not being returned to their pre-construction agricultural use shall meet the final stabilization criteria in A, B, or C above.

26. "<u>Grading Activities</u>" as used in this permit are those actions that disturb the surface layer of the ground to change the contouring, surface drainage pattern, or any other slope characteristics of the land without significantly adding or removing onsite rock, soil, and other materials. This can include demolition, excavation, and filling.

27. "Impaired Water" is a waterbody listed in the current, approved Arkansas 303(d) list.

28. "Infrastructure" refers to streets, drainage, curbs, utilities, etc.

**29.** "<u>Landscaping</u>" is improving the natural beauty of a piece of land (i.e. entrance of subdivision) through plantings or altering the contours of the ground.

**30.** "<u>Large Construction Site</u>" is a construction site in which construction activity including clearing, grading and excavation. Construction activity also includes the disturbance of less than five acres of total land area that is a part of a larger common plan of development or sale if the larger common plan will ultimately disturb five acres or greater. (Please see Part I.B.15 for partial waivers.)

**31.** "Larger Common Plan of Development or Sale" is a contiguous (sharing a boundary or edge; adjacent; touching) area where multiple and distinct construction activities may be taking place at different times on different schedules under one plan. Such a plan might consist of many small projects (e.g. a common plan of development for a residential subdivision might lay out the streets, house lots, and areas for parks, schools and commercial development that the developer plans to build or sell to others for development). All these areas would remain part of the common plan of development or sale. The following items can be used as guidance for deciding what might or might not be considered a "Common Plan of Development or Sale." The "plan" in a common plan of development or sale is broadly defined as any announcement or piece of documentation (including a sign, public notice or hearing, sales pitch, advertisement, drawing, permit application, zoning request, computer design, etc.) or physical demarcation (including boundary signs, lot stakes, surveyor markings, etc.) indicating construction activities may occur on a specific plot. The applicant shall still meet the definition of operator in order to be required to get permit coverage, regardless of the acreage that is personally disturbed.

If a smaller project (i.e., less than 1 acre) is part of a larger common plan of development or sale (e.g., you are building a residential home on a  $\frac{1}{2}$  acre lot in a 40 acre subdivision or are putting in a fast food restaurant on a  $\frac{3}{4}$  acre pad that is part of a 20 acre retail center), permit coverage is required.

**32.** <u>"Losing Stream Segment"</u> a stream segment which, beginning at the point of existing or proposed discharge and extending two (2) miles downstream, contribute thirty percent (30%) or more of its flow at a 7Q10 flow or one (1) cfs, whichever is greater, through natural processes such as permeable subsoil or cavernous bedrock into an aquifer.

**33.** <u>"Natural Buffer"</u> for purposes of this permit, an area of undisturbed natural cover surrounding waters of the State. Natural cover includes vegetation, exposed rock, or barren ground that exists prior to commencement of construction activities

at the site.

- 34. "<u>NOC</u>" Notice of Coverage.
- 35. "<u>NOI</u>" Notice of Intent to be covered by this permit.
- 36. "<u>NOT</u>" Notice of Termination.
- 37. "<u>NSW</u>" Natural and Scenic Waterways, in accordance with Rule 2.

**38.** "<u>Operator"/"Permittee</u>" for the purpose of this permit and in the context of stormwater associated with construction activity, means any person(s), an individual, association, partnership, corporation, municipality, state or federal agency, associated with a construction project that has financial and operational control over construction plans and specifications, including the ability to make modifications to those plans and specifications; additionally, the Division may require any person(s), an individual, association, partnership, corporation, municipality, state or federal agency, associated with a construction project that has day-to-day operational control of those activities at a project that are necessary to ensure compliance with the permit conditions can be named as a co-permittee.

In addition, for purposes of this permit and determining who is an operator, "owner" refers to the party that owns the structure being built. Ownership of the land where construction is occurring does not necessarily imply the property owner is an operator (e.g., a landowner whose property is being disturbed by construction of a gas pipeline or a landowner who allows a mining company to remove dirt, shale, clay, sand, gravel, etc. from a portion of his property). Likewise, if the erection of a structure has been contracted for, but possession of the title or lease to the land or structure is not to occur until after construction, the would-be owner may not be considered an operator (e.g., having a house built by a residential homebuilder).

**39.** "<u>Outfall</u>" a point source where stormwater leaves the construction site.

**40.** "<u>**Owner**</u>" refers to the owner or operator of any "facility or activity" subject to regulation under the NPDES program. In addition, for purposes of this permit and determining who is an operator, "owner" refers to the party that owns the structure being built. Ownership of the land where construction is occurring does not necessarily imply the property owner is an operator (e.g., a landowner whose property is being disturbed by construction of a gas pipeline). Likewise, if the erection of a structure has been contracted for, but possession of the title or lease to the land or structure is not to occur until after construction, the would-be owner may not be considered an operator (e.g. having a house built by a residential homebuilder).

41. "<u>Physically Interconnected</u>" means that one municipal separate storm sewer system is connected to a second municipal separate storm sewer system in such a way that it allows for direct discharges into the second system.

**42.** "<u>Point Source</u>" is any discernible, confined, and discrete conveyance, including but not limited to, any pipe, ditch, channel, tunnel, conduit, well, discrete fissure, container, rolling stock, concentrated animal feeding operation, landfill leachate collection system, vessel or other floating craft from which pollutants are or may be discharged. This term does not include return flows from irrigated agriculture or agricultural stormwater runoff.

**43.** "<u>Qualified Local Program</u>" is a municipal program for stormwater discharges associated with construction sites that has been formally approved by DEQ.

44. "<u>Qualified personnel</u>" a person knowledgeable in the principles and practice of erosion and sediment controls who possesses the skills to assess conditions at the construction site that could impact stormwater quality and to assess the effectiveness of any sediment and erosion control measures selected to control the quality of stormwater discharges from the

construction activity.

**45.** "<u>**Regulated Small Municipal Separate Storm Sewer System**</u>" are all municipal separate storm sewer systems that are either:

- A. Located within the boundaries of an "urbanized area" with a population of 50,000 or more as determined by the latest Decennial Census by the Bureau of Census; or
- B. Owned or operated by a municipality other than those described in paragraph A and that serve a jurisdiction with a population of at least 10,000 and a population density of at least 1,000 people per square mile; or
- C. Owned or operated by a municipality other than those described in paragraphs A and B and that contributes substantially to the pollutant loadings of a "physically interconnected" municipal separate storm sewer system.

46. "<u>Responsible Official</u>" is the authorized representative, as defined in Part II.B.9.A.

**47.** "<u>Retention Basin</u>" a basin that is designed to hold the stormwater from a rain event and allow the water to infiltrate through the bottom of the basin. A retention basin also stores stormwater, but the storage of the stormwater would be on a more permanent basis. In fact, water often remains in a retention basin indefinitely, with the exception of the volume lost to evaporation and the volume absorbed into the soils. This differs greatly from a detention basin, which typically drains after the peak of the storm flow has passed, sometimes while it is still raining.

48. "<u>Runoff Coefficient</u>" is the fraction of total rainfall that will appear at the conveyance as runoff.

**49.** "<u>Sediment</u>" is material that settles to the bottom of a liquid.

**50.** "<u>Sediment Basin</u>" is a basin that is designed to maintain a 10 year-24 hour storm event for a minimum of 24-hours in order to allow sediment to settle out of the water.

**51.** "<u>Small Construction Site</u>" is a construction site in which construction activities including clearing, grading, and excavating that result in land disturbance of equal to or greater than one acre and less than five acres. Small construction activity also includes the disturbance of less than one acre of total land area that is part of a larger common plan of development or sale if the larger common plan will ultimately disturb equal to or greater than one and less than five acres. Small construction activity does not include routine maintenance that is performed to maintain the original line and grade, hydraulic capacity, or original purpose of the facility.

52. "<u>Stormwater</u>" is stormwater runoff from rainfall, snow melt runoff, and surface runoff and drainage.

**53.** "<u>Stormwater Discharge Associated with Construction Activity</u>" refers to the discharge of runoff from any conveyance which is used for collecting and conveying stormwater and which is directly related to construction activity.

**54.** "<u>Stormwater Pollution Prevention Plan (SWPPP or SWP3)</u>" is a plan that includes site map(s), an identification of construction/contractor, activities that could cause pollutants in the stormwater, and a description of measures or practices to control these pollutants.

**55.** "<u>**Temporary Sediment Controls**</u>" are controls that are installed to control sediment runoff from the site during construction activity. These could be silt fencing, rock check dams, etc.

56. "<u>Total Maximum Daily Load</u>" or "<u>TMDL</u>" is the sum of the individual wasteload allocations (WLAs) for point sources and load allocations (LAs) for non-point sources and natural background. If the receiving water has only one point

source discharger, the TMDL is the sum of that point source WLA plus the LAs for any non-point sources of pollution and natural background sources, tributaries, or adjacent segments. TMDLs can be expressed in terms of mass per time, toxicity, or other appropriate measure.

**57.** "<u>Uncontaminated</u>" means that the water will not exceed the water quality standards as set forth in APC&EC Rule 2; also not containing a harmful quantity of any substance.

**58.** "<u>Urbanized Area</u>" means the areas of urban population density delineated by the Bureau of the Census for statistical purposes and generally consisting of the land area comprising one or more central place(s) and the adjacent densely settled surrounding area that together have a residential population of at least 50,000 and an overall population density of at least 1,000 people per square mile as determined by the latest Decennial Census by the Bureau of Census.

**59.** "<u>Waters of the State</u>" waters of the State means all streams, lakes, marshes, ponds, watercourses, waterways, wells, springs, irrigation systems, drainage systems, and all other bodies or accumulations of water, surface and underground, natural or artificial, public or private, which are contained within, flow through, or border upon this state or any portion of the state.

#### SECTION B: COVERAGE UNDER THIS PERMIT

#### Introduction

This Construction General Permit (CGP) authorizes stormwater discharges from large and small construction activities that result in a total land disturbance of equal to or greater than one acre or less than one acre of total land area that is part of a larger common plan of development or sale if the larger common plan will ultimately disturb equal to or greater than one acre. This permit also authorizes stormwater discharges from any other construction activity designated by DEQ where DEQ makes that designation based on the potential for contribution to an excursion of a water quality standard or for significant contribution of pollutants to waters of the State. This permit replaces the permit issued in 2016. The goal of this permit is to minimize the discharge of stormwater pollutants from construction activity into waters of the State. The operator shall read and understand the conditions of the permit. А copy of the CGP is available on the DEO web site at https://www.adeg.state.ar.us/water/permits/npdes/stormwater/. A hard copy may be obtained by contacting the DEO's General Permits Section at (501) 682-0623.

- 1. <u>Permitted Area</u>. If a large or small construction activity is located within the State of Arkansas, the operator may be eligible to obtain coverage under this permit.
- 2. <u>Eligibility</u>. Permit eligibility is limited to discharges from "large" and "small" construction activity, or as otherwise designated by DEQ. This general permit contains eligibility restrictions, as well as permit conditions and requirements. Operators shall meet the requirements of Part I.B.6.A or Part I.B.6.B to be eligible for coverage under this permit. In such cases, operators shall continue to satisfy those eligibility provisions to maintain permit authorization. If operators do not meet the requirements that are a pre-condition to eligibility, then resulting discharges constitute unpermitted discharges. By contrast, if operators are eligible for coverage under this permit and do not comply with the requirements of the general permit, they may be in violation of the general permit for otherwise eligible discharges.
  - A. This general permit authorizes discharges from construction activities as defined in 40 C.F.R. §122.26(a), 40 C.F.R. §122.26(b)(14)(x), 40 C.F.R. §122.26(b)(15)(i)-(ii) and 40 C.F.R. §450.
  - B. This permit also authorizes stormwater discharges from support activities (e.g., concrete or asphalt batch plants, concrete truck washout, fueling, equipment staging yards, materials storage areas, excavated material disposal areas, stockpiles of top soil, borrow areas) provided:
    - 1) The support activity is directly related to a specific construction site that is required to have NPDES permit coverage for discharges of stormwater associated with the construction activity;
    - 2) The support activity is not a commercial operation, nor does it serve multiple unrelated construction projects; and does not continue to operate beyond the completion of the construction activity at the project it supports;
    - 3) Pollutant discharges from support activity areas are minimized in compliance with conditions of this permit; and
    - 4) Discharges from the support activity areas shall be identified in a Stormwater Pollution Prevention Plan (SWPPP) stating appropriate controls and measures for the areas off the construction site.
  - C. Other activities may be considered for this permit at the discretion of the Director as defined in 40 C.F.R. §122.26(b)(15)(ii).

- **3.** <u>Responsibilities of the Operator</u>. Permittees with operational control are responsible for compliance with all applicable terms and conditions of this permit as it relates to their activities on the construction site including construction support activities off site, including protection of endangered species and implementation of BMPs and other controls required by the SWPPP. Receipt of this general permit does not relieve any operator of the responsibility to comply with any other applicable federal, state or local statute, ordinance or regulation.
- 4. <u>Where to Submit</u>. The operator shall submit a complete and signed Notice of Intent (NOI) and SWPPP to DEQ through ePortal, unless the operator receives a waiver from DEQ, which can be found on the following website:

#### https://eportal.adeq.state.ar.us/

A. The operator shall submit the application fee to DEQ through ePortal (when available), submit an email requesting an invoice to be created to pay online, or mail in invoice from ePortal with a check (listing the invoice number on the check) to the follow address:

Division of Environmental Quality ATTN: Fiscal 5301 Northshore Drive North Little Rock, AR 72118-5317

NOTE: Notice of Coverage (NOC) will **NOT** be issued until payment has been received by DEQ.

- B. Waivers from electronic reporting may be granted based on one of the following conditions:
  - 1) If the operational headquarters is physically located in a geographic area (i.e. Zip code or census tract) that is identified as under-served for broadcast internet access in the most recent report from the Federal Communications Commission;
  - 2) If available computer access or computer capability is limited; or
  - 3) If the operator is a religious community that choose not to use certain modern technologies pursuant to 40 C.F.R. §127.15(c)(1).
- C. In order to apply for a waiver from the electronic reporting, the operator must submit the required information outlined in 40 C.F.R. §127.15(b)(2).
- D. If DEQ grants a waiver approval to use a paper NOI, and operator elects to use it, the operator **must** use the approved form developed by DEQ.
- 5. <u>Requirements for Qualifying Local Program (QLP)</u>. DEQ reviews and approves the QLPs to ensure that they meet or supersede both state and federal requirements outlined in this permit and 40 C.F.R. §122.44(s). DEQ will review the QLP at least every 5 years for recertification. If DEQ approves a QLP, then the QLP requirements shall at the minimum meet the DEQ's requirements. This includes all templates and forms. This permit may be modified to add new QLPs or modify existing QLPs at DEQ's discretion. All public notice and other applicable costs incurred by the modification of the permit for the addition or modification of a QLP will be paid by the QLP.

If a small construction site is within the jurisdiction of a QLP, the operator of the small construction site is authorized to discharge stormwater associated with construction activity under QLP permit requirements only.

At the time of issuance of this permit, only the City of Hot Springs is meeting the DEQ minimum requirements.

#### 6. <u>Requirements for Coverage</u>.

- A. <u>Small Construction Sites</u>. An operator of a small construction site will be considered to have automatic coverage under this general permit and may discharge without submitting a NOI, SWPPP or fee if the following conditions are met:
  - 1) A completed Notice of Coverage (NOC) must be posted at the site prior to commencing construction and remain posted until final stabilization is completed;
  - 2) A Stormwater Pollution Prevention Plan must be prepared in accordance with good engineering practice as described in Rule 6.203(B), completed prior to posting the NOC, implemented upon commencement of construction activities, and the latest copy must be maintained at the construction site;
  - 3) All permit conditions set forth in this general permit must be followed; and
  - 4) The operator is responsible for ensuring that the site is in compliance with any changes or updates of this general permit, by either contacting DEQ or reviewing the DEQ website:

https://www.adeq.state.ar.us/water/permits/npdes/stormwater/

- B. <u>Large Construction Sites</u>. An operator of a large construction site discharging under this general permit shall submit the following items at least ten (10) business days prior to the commencement of construction activities:
  - 1) A complete NOI in accordance with the requirements of Part I.B.7 of this permit.
  - 2) A complete SWPPP in accordance with the requirements of Part II.A of this permit.
  - 3) An initial permit fee shall accompany the NOI under the provisions of APC&EC Rule 9. Subsequent annual fees will be billed by DEQ until the operator has requested a termination of coverage by submitting a Notice of Termination (NOT). Failure to remit the required initial permit fee shall be grounds for the Director to deny coverage under this general permit. Failure to remit the required annual fees shall be grounds for the Director to revoke coverage under this permit.
- C. <u>Modification of Permit Coverage to Include Additional Acreage</u>. Any request to increase the <u>total</u> acreage of a construction site shall be accompanied by a \$200 permit modification fee and an updated SWPPP. Any request to only increase the <u>disturbed</u> acreage without changing the total acreage shall be accompanied by an updated SWPPP. A \$200 permit modification fee is not required with an increase in disturbed acreage. The operator shall submit a complete and signed Additional Acreage Request Form to DEQ through ePortal, which can be found on the following website:

https://eportal.adeq.state.ar.us/

#### 7. Notice of Intent (NOI) Requirements.

A. <u>NOI Form</u>. Large construction site operators who intend to seek coverage for a stormwater discharge under this general permit shall submit a complete and accurate DEQ NOI form through the ePortal system (at <u>https://eportal.adeq.state.ar.us/</u>) at least ten (10) business days prior to the date coverage under this permit is desired, unless granted a waiver in accordance with Part I.B.4.D. The NOI form completed **must** be the current version obtained from ePortal.

If the NOI is deemed incomplete, DEQ will notify the applicant with regard to the deficiencies by a letter, email, or phone within ten (10) business days of the receipt of the NOI. If the operator does not receive a notification of deficiencies from DEQ's receipt of the NOI, the NOI is deemed complete. If the applicant does not provide DEQ with the requested deficiencies within the deadline set by DEQ, then DEQ will return the NOI, fee and SWPPP back to the

applicant.

- B. <u>Contents of the NOI</u>. The NOI form contains, at a minimum, the following information:
  - 1) Operator (Permittee) information (name, mailing address, telephone, and E-mail address)
  - 2) Whether the operator is a federal, state, private, public, corporation, or other entity
  - 3) Invoice mailing information (name, address, and telephone and fax numbers)
  - 4) Project Construction site information (name, county, address, contact person, directions to the site, latitude and longitude for the entrance of the site or the endpoints for linear project (in degrees, minutes, and seconds), estimated construction start date and completion date through site final stabilization, the total project acreage and the acreage to be disturbed by the operator submitting the NOI, type of the project (subdivision, school, etc), whether the project is part of a larger common plan of development or sale.)
  - 5) Discharge information (name of the receiving stream, ultimate receiving stream, name of municipal storm sewer system)
  - 6) List of current permits
  - 7) The Certification statement and signature of a qualified signatory person in accordance with 40 CFR 122.22, as adopted by reference in APC&EC Rule 6
  - 8) The certification of the facility corporation
  - 9) Other information (location of the SWPPP)
  - 10) And the SIC Code.
- C. <u>Notice of Coverage (NOC)</u>. Unless notified by the Director to the contrary, operators who submit a complete NOI and SWPPP in accordance with the requirements of this permit are authorized to discharge stormwater from the construction sites under the terms and conditions of this permit ten (10) business days after the date the NOI is deemed complete (which may not be the original submission date if revisions or additions were necessary) by DEQ. If the NOC has not been received by the permittee ten (10) business days after the date the NOI is deemed complete by DEQ, the NOI may be posted until the NOC is received. Upon review of the NOI and other available information, the Director may deny coverage under this permit and require submittal of an application for an individual NPDES permit.

#### 8. Posting Notice of Coverage (NOC).

A. <u>Automatic Coverage Sites</u>. The NOC for small sites, as defined in Part I.A.51, shall be obtained from the DEQ's Stormwater website:

https://www.adeq.state.ar.us/water/permits/npdes/stormwater/ .

The NOC must be posted at the site prior to commencing construction. In addition, a copy of the latest signed and certified SWPPP must be available at the construction site in accordance with Part II.A.2.B and D prior to commencing construction.

- B. <u>Large Sites: NOC Posting for Large Construction Sites</u>. The posting for large construction sites shall be obtained from DEQ only after the permittee has submitted the required NOI, permit fee and complete SWPPP to DEQ for the coverage.
- C. *Linear Projects*. If the construction project is a linear construction project (e.g., pipeline, highway, etc.), the notice shall be placed in a publicly accessible location near where construction is actively underway and moved as necessary.

Please note, this permit does not provide the public with any right to trespass on a construction site for any reason, including inspection of a site; nor does this permit require that the permittee allow members of the public access to a construction site.

**9.** <u>Applicable Federal, State or Local Requirements</u>. The operator shall ensure that the stormwater controls implemented at the site are consistent with all applicable federal, state, or local requirements. Additionally, an operator who is operating under approved local erosion and sediment plans, grading plans, local stormwater permits, or stormwater management plans shall submit signed copies of the NOI to the local agency (or authority) upon the local agency's request.

#### 10. Allowable Non-Stormwater Discharges.

- A. The following non-stormwater discharges as part of the construction activity may be authorized by this permit through appropriate controls. Non-stormwater discharges shall be addressed in the stormwater pollution prevention plan and measures to minimize or eliminate non-stormwater discharge should be taken if reasonably possible.
  - 1) Fire-fighting activities;
  - 2) Fire hydrant flushings;
  - 3) Water used to wash vehicles and equipment (where detergents, soaps, solvents or other chemicals are not used) or to control dust in accordance with Part II.A.4.J.2;
  - 4) Potable water sources including uncontaminated waterline flushings;
  - 5) Uncontaminated landscape irrigation;
  - 6) Uncontaminated routine external building wash down which does not use detergents, soaps, solvents or other chemicals;
  - Uncontaminated pavement wash waters where spills or leaks of toxic or hazardous materials have not occurred (unless all spilled materials have been removed) and where detergents, soaps. solvents or other chemicals are not used);
  - 8) Uncontaminated air conditioning compressor condensate (See Part I.B.13.C of this permit);
  - 9) Uncontaminated springs, excavation dewatering and uncontaminated groundwater (See Part I.B.13.C of this permit);
  - 10) Foundation or footing drains where flows are not contaminated with process materials such as solvents or contaminated groundwater (See Part I.B.13.C of this permit).
- 11. <u>Limitations on Coverage (Exclusions)</u>. The following stormwater discharges associated with construction activity are <u>not</u> covered by this permit:
  - A. <u>Post Construction Discharge</u>. Stormwater discharges associated with construction activities that originate from the site, as well as construction support activities located off site, after construction activities have been completed, the site has undergone final stabilization, and the permit has been terminated.
  - B. <u>*Discharges Mixed with Non-Stormwater*</u>. Stormwater discharges that are mixed with sources of non-stormwater other than those identified in Part I.B.10.
  - C. <u>Discharges Covered by another Permit</u>. Stormwater discharges associated with construction activity that are covered under an individual or an alternative general permit may be authorized by this permit after an existing permit expires, provided the expired permit did not establish numeric effluent limitations for such discharges.
  - D. Discharges into Receiving Waters with an Approved TMDL. Discharges from a site into receiving waters for which there is established total maximum daily load (TMDL) allocation an (https://www.adeq.state.ar.us/water/planning/integrated/tmdl/) are not eligible for coverage under this permit unless the permittee develops and certifies a SWPPP that is consistent with the assumptions and requirements in the EPA approved TMDL. To be eligible for coverage under this general permit, operators shall incorporate into their SWPPP all conditions applicable to their discharges necessary for consistency with the assumptions and requirements of the TMDL within the timeframes established in the TMDL. If a specific numeric allocation has been established that

applies to the project's discharges, the operator shall incorporate that allocation into its SWPPP and implement necessary steps to meet that allocation. If a numeric limit has been assigned to the facility, quarterly monitoring shall be submitted to DEQ demonstrating compliance with the assigned Waste Load Allocation established in the TMDL. Please note that DEQ will be reviewing this information. If it is determined that the project will discharge into a receiving stream with a TMDL, then DEQ may require additional BMPs.

- E. Discharges into Impaired Receiving Waters (303(d) List). If stormwater discharges from a construction site enters the impaired under of receiving water listed as Section 303(d) the Clean Water Act (https://www.adeq.state.ar.us/water/planning/integrated/), the permittee shall incorporate into the SWPPP the additional BMPs needed to sufficiently protect water quality. Please note that DEO will be reviewing this information. If it is determined that the project will discharge to an impaired water body, then DEQ may require additional BMPs.
- F. Discharges into an Extraordinary Resource Water (ERW), Natural and Scenic Waterway (NSW), or Ecologically Sensitive Waterbody (ESW). Discharges from a construction site located within the watershed of any water body or waterway designated as an Outstanding Resource Water as defined in the APC&EC Rule 2.203, including ERWs, NSWs, or ESWs are not eligible for coverage under this permit unless the permittee develops and certifies a SWPPP that includes additional BMPs needed to prevent to the maximum extent possible exposure to precipitation and to stormwater of pollutants that could potentially impact water quality. For the purposes of this permit, the watershed of an Outstanding Resource Water will be identified by the United States Geological Survey's twelve (12) digit Hydrological Unit Code (HUC). Please note that DEQ will be reviewing this information. If the site will discharge to an ERW, NSW, or ESW, then DEQ may determine that additional requirements are necessary.
- G. <u>Discharges into an area of the state which includes potential losing stream and/or sensitive aquatic species native to</u> <u>these areas.</u> Discharges from a construction site located within the watershed of any potential losing stream and/or sensitive aquatic species native to the area are not eligible for coverage under this permit unless the permittee develops and certifies a SWPPP that includes additional BMPs needed to prevent to the maximum extent possible exposure to precipitation and to stormwater of pollutants that could potentially impact water quality. In accordance with Part I.B.3, it is the responsibility of the permittee to prevent activity which may take or otherwise risk harm to endangered species. Please note that DEQ will be reviewing this information. If the site will discharge to an area of the state which includes potential losing stream and/or sensitive aquatic species native to these areas, then DEQ may determine that additional requirements are necessary.
- 12. <u>Short Term Activity Authorization (STAA)</u>. Any work being conducted in waters of the State will require a STAA from DEQ in accordance with Rule 2.305. An STAA is necessary for any in-stream activity that has the potential to exceed the water quality standards, including, but not limited to: gravel removal, bridge or crossing repair/maintenance, bank stabilization, debris removal, culvert replacement, flood control projects, and stream relocation. Any work being conducted in Waters of the United States may require a Section 404 permit from the U.S. Army Corps of Engineers. This permit does not authorize any activity under an STAA, Individual 401 Certification, or Section 404 permit. The necessary forms to apply for coverage under an STAA or Individual 401 Certification can be found on the following website:

https://www.adeq.state.ar.us/water/planning/instream/

The SWPPP shall be updated to include a copy of the STAA letter (and Individual 401 Certification if needed) upon receipt. Re-submittal of the SWPPP is not required unless specifically requested by DEQ.

- 13. Effluent Limitation Guidelines (ELG). All permittees shall comply with the following effluent limits:
  - A. <u>Erosion and Sediment Controls</u>. Design, install, and maintain effective erosion controls and sediment controls to minimize the discharge of pollutants. At a minimum, such controls shall be designed, installed and maintained to:

- 1) Control stormwater volume and velocity to minimize soil erosion in order to minimize pollutant discharges;
- 2) Control stormwater discharges, including both peak flowrates and total stormwater volume, to minimize channel and streambank erosion and scour in the immediate vicinity of discharge points;
- 3) Minimize the amount of soil exposed during construction activity;
- 4) Minimize the disturbance of steep slopes;
- 5) Minimize sediment discharges from the site. The design, installation and maintenance of erosion and sediment controls shall address factors such as the amount, frequency, intensity and duration of precipitation, the nature of resulting stormwater runoff, and soil characteristics, including the range of soil particle sizes expected to be present on the site;
- 6) Provide and maintain natural buffers around waters of the State, direct stormwater to vegetated areas and maximize stormwater infiltration to reduce pollutant discharges, unless infeasible;
- 7) Minimize soil compaction. Minimizing soil compaction is not required where the intended function of a specific area of the site dictates that it be compacted; and
- 8) Unless infeasible, preserve topsoil. Preserving topsoil is not required where the intended function of a specific area of the site dictates that the topsoil be disturbed or removed.
- B. <u>Soil Stabilization</u>. Stabilization of disturbed areas must, at a minimum, be initiated immediately (unless weather conditions do not allow immediate initiation) whenever any clearing, grading, excavating or other earth disturbing activities have permanently ceased on any portion of the site, or temporarily ceased on any portion of the site and will not resume for a period exceeding fourteen (14) calendar days. In arid, semiarid, and drought-stricken areas where initiating vegetative stabilization measures immediately is infeasible, alternative stabilization measures must be employed as specified by the permitting authority. Stabilization must be completed within fourteen (14) calendar days. In limited circumstances, stabilization may not be required if the intended function of a specific area of the site necessitates that it remain disturbed.
- C. <u>Dewatering</u>. Discharges from dewatering activities, including discharges from dewatering of trenches and excavations, are prohibited unless managed by appropriate controls. There shall be no turbid discharges to waters of the State resulting from dewatering activities. If trench or ground waters contain sediment, it shall pass through a sediment settling pond or other equally effective sediment control device, prior to being discharged from the construction site. Alternatively, sediment may be removed by settling in place or by dewatering into a sump pit, filter bag, or comparable practice. Ground water dewatering which does not contain sediment or other pollutants is not required to be treated prior to discharge. However, care shall be taken when discharging ground water to ensure that it does not become pollutant-laden by traversing over disturbed soils or other pollutant sources.
- D. <u>Pollution Prevention Measures</u>. Design, install, implement, and maintain effective pollution prevention measures to minimize the discharge of pollutants. At a minimum, such measures shall be designed, installed, implemented and maintained to:
  - 1) Minimize the discharge of pollutants from equipment and vehicle washing, wheel wash water, and other wash waters. Wash waters shall be treated in a sediment basin or BMP control that provides equivalent or better treatment prior to discharge;
  - 2) Minimize the exposure of building materials, building products, construction wastes, trash, landscape materials, fertilizers, pesticides, herbicides, detergents, sanitary waste and other materials present on the site to precipitation and to stormwater. Minimization of exposure is not required in cases where the exposure to precipitation and to stormwater will not result in a discharge of pollutants, or where exposure of a specific material or product poses little risk of stormwater contamination (such as final products and materials intended for outdoor use); and
  - 3) Minimize the discharge of pollutants from spills and leaks and implement chemical spill and leak prevention and response procedures.

- E. *Prohibited discharges.* The following discharges are prohibited:
  - 1) Wastewater from washout of concrete, unless managed by an appropriate control;
  - 2) Wastewater from washout and cleanout of stucco, paint, form release oils, curing compounds and other construction materials;
  - 3) Fuels, oils, or other pollutants used in vehicle and equipment operation and maintenance; and
  - 4) Soaps, solvents, or detergents used in vehicle, equipment washing, or external building washdown.
  - 5) Toxic or hazardous substances from a spill or release.
- F. <u>Surface Outlets</u>. When discharging from basins and impoundments, utilize outlet structures that withdraw water from the surface, unless infeasible.
- 14. <u>Natural Buffer Zones</u>. A natural buffer zone as stated below shall be maintained at all times and direct stormwater to vegetated areas and maximize stormwater infiltration to reduce pollutant discharges, unless infeasible. Exceptions from this requirement for areas such as water crossings, limited water access, and restoration of the buffer are allowed if the permittee fully documents in the SWPPP the circumstances and reasons for the buffer zone encroachment. Additionally, this requirement is not intended to interfere with any other ordinance, rule or regulation, statute or other provision of law.
  - A. For construction projects where construction activities or construction support activities occur, the SWPPP shall provide at least twenty-five (25) feet of natural buffer zone, as measured horizontally from the top of the bank to the disturbed area, from any waters of the State.
  - B. DEQ will require at least fifty (50) feet of natural buffer zone, as measured horizontally from the top of the bank to the disturbed area, from established TMDL water bodies, streams listed on the 303(d) list, an Extraordinary Resource Water (ERW), Ecologically Sensitive Waterbody (ESW), Natural and Scenic Waterway (NSW), or any other uses at the discretion of the Director.
  - C. Linear projects will be evaluated individually by DEQ to determine natural buffer zone setbacks.
- 15. <u>Waivers from Permit Coverage</u>. The Director may waive the otherwise applicable requirements of this general permit for stormwater discharges from construction activities under the terms and conditions described in this section.
  - A. <u>Waiver Applicability and Coverage</u>. Based upon 40 C.F.R. §122.26.b.15.i.A, operators of small construction activities may apply for and receive a waiver from the requirements to obtain this permit.
  - B. <u>No Stormwater Leaving the Site</u>. If all of the stormwater from the construction activity is captured on-site under any size storm event and allowed to evaporate, soak into the ground on-site, or is used for irrigation, a permit is not needed.
  - C. <u>TMDL Waivers</u>. This waiver is available for sites with automatic coverage if the DEQ has established or approved a TMDL that addresses the pollutant(s) of concern and has determined that controls on stormwater discharges from small construction activity are not needed to protect water quality. The pollutant(s) of concern include sediment (such as total suspended solids, turbidity or siltation) and any other pollutant that has been identified as a cause of impairment of any water body that will receive a discharge from the construction activity. The operator must certify to the Director that construction activity will take place, and storm water discharges will occur within the drainage area addressed by the TMDL or equivalent analysis. Information on approved TMDLs is available on DEQ's website:

https://www.adeq.state.ar.us/water/planning/integrated/tmdl/.

16. <u>Notice of Termination (NOT)</u>. When all construction activities that disturbed soil are complete, the site has reached final stabilization (100% stabilization with 80% density or greater, or as defined in Part I.A.25.B for sites where background native vegetation will cover less than 100% of the ground), all stormwater discharges from construction activities authorized by this permit are eliminated and all temporary sediment controls are removed and properly disposed, the operator of the facility may submit a complete Notice of Termination (NOT) to the Director. Along with the NOT, pictures that represent the entire site shall be submitted for review. Final stabilization is not required if the land is returned to its pre-construction agriculture use. Operators of small construction sites are not required to submit NOTs for their construction sites. However, final stabilization is required on all sites. If a NOT is not submitted when the project is completed, the operator will be responsible for annual fees.

#### 17. <u>Responsibilities of the Operator of a Larger Common Plan of Development or Sale.</u>

- A. The operator is ultimately responsible for the runoff from the perimeter of the entire development. Regardless of the reason for the runoff, the operator is responsible for ensuring sufficient overall controls of the development.
- B. The operator shall not terminate the permit coverage until the following conditions have been met:
  - 1) After all construction activities including landscaping and lot development has been completed; and
  - 2) All lots are sold and developed.

The following exceptions to this requirement may apply:

- a. Less than 100% sold and developed at the discretion of the Director, or
- b. Separation of the larger common plan if twenty-four (24) months have passed with no construction activity, or
- c. All lots are developed and there are no temporary common controls for subdivision outfalls, i.e. sediment basins, large sediment traps, check dams, etc.
- 3) If lots are sold and then re-sold to a third party, permit coverage shall be obtained by each of the operators while they have ownership of the lots. The second owner is responsible for obtaining the same certification from the third owner (i.e. the certification shall pass from owner to owner).
- C. The operator shall not terminate permit coverage until the operators of all of the individual lots within the larger common plan of development or sale are notified of their permitting requirements under this general permit. In this case, the signed certification statements from each operator of individual lots shall be maintained in the stormwater pollution prevention plan for the larger common plan of development or sale. A copy of the signed certifications shall be submitted to DEQ with the NOT. The certification shall be as follows:

Signature \_\_\_\_\_

D. The following examples are provided as clarification:

- If a small portion of the original common plan of development remains undeveloped and there has been a period of time (i.e., more than 24 months) where there are no ongoing construction activities (i.e., all areas are either undisturbed or have been finally stabilized), operators may re-evaluate the original project based on the acreage remaining from the original "larger common plan of development or sale." If less than five (5) but more than one (1) acre remains to build out the original "common plan", coverage under the large permit may not be required. However, operators will need to comply with the terms and conditions for Small Construction Sites in the Construction General Permit. If less than one acre remains of the original common plan, the individual project may be treated as a part of a less than one acre development and no permit would be required.
- 2) If operators have a long-range master plan of development or sale where some portions of the master plan are conceptual rather than a specific plan of future development and the future construction activities would, if they occur at all, happen over an extended period of time (i.e., more than 24 months), operators may consider the "conceptual" phases of development to be separate "common plans" provided the periods of construction for the physically interconnected phases will not overlap.
- 3) Where discrete construction projects within a larger common plan of development or sale are located ¼ mile or more apart and the area between the projects is not being disturbed, each individual project can be treated as a separate plan of development or sale provided any interconnecting road, pipeline or utility project that is part of the same "common plan" is not concurrently being disturbed. For example, if an interconnecting access road or pipeline were under construction at the same time, they would generally be considered as a part of a single "common plan" for permitting purposes.
- 4) If the operator sells all the lots in the subdivision to one or more multi-lot homebuilder(s), provisions shall be made to obtain stormwater permit coverage by one of the following options:
  - a. The permit may be transferred from the first "operator" to the new/second "operator".
  - A new, separate permit coverage may be obtained by the second "operator".
     NOTE: If a new permit coverage is to be obtained, then it shall be obtained before the first/original permit is terminated.
- 5) If the operator retains ownership of any lots in the subdivision, the operator shall maintain permit coverage for those lots under the original permit coverage. The operator shall modify the SWPPP by stating which lots are owned and marking the lots on the site map. If there are one (1) or two (2) lots remaining and the total acreage is less than five (5) acres, the original permit coverage could be terminated and those lots could be covered as a small site.
- **18.** <u>Change in Operator</u>. For stormwater discharges from large construction sites where the operator changes, including instances where an operator is added after the initial NOI has been submitted, the new operator shall ensure that a permit transfer form is received by DEQ at least two (2) weeks prior to the new operator beginning work at the site.
- **19.** <u>Late Notifications</u>. A discharger is not precluded from submitting an NOI in accordance with the requirements of this part after the dates provided in Part I.B.7 of this permit. In such instances, the Director may bring an enforcement action for failure to submit an NOI in a timely manner or for any unauthorized discharges of stormwater associated with construction activity that have occurred on or after the dates specified in this permit.
- **20.** <u>Failure to Notify</u>. The operator of a construction site who fails to notify the Director of their intent to be covered under this permit, and who potentially discharges pollutants (sediment, debris, etc.) to waters of the State without an NPDES permit, is in violation of the Arkansas Water and Air Pollution Control Act.
- 21. <u>Maintenance</u>. Determination of the acreage of disturbance does not typically include disturbance for routine maintenance activities on existing roads where the original line and grade, hydraulic capacity, or original purpose of the road is not being altered, nor does it include the paving of existing roads. Maintenance activities (returning to original conditions) are not

regulated under this permit unless one or more acres of underlying or surrounding soil are cleared, graded, or excavated as part of the operation.

#### 22. Releases in Excess of Reportable Quantities.

- A. The discharge of hazardous substances or oil in the stormwater discharge(s) from a facility shall be prevented or minimized in accordance with the applicable stormwater pollution prevention plan for the facility. This permit does not relieve the operator of the reporting requirements of 40 C.F.R. §110, §117 and §302. Where a release containing a hazardous substance or oil in an amount equal to or in excess of a reporting quantity established under either 40 C.F.R. §110, 40 C.F.R. §117, or 40 C.F.R. §302, occurs during a twenty-four (24) hour period, the following action shall be taken:
  - 1) Any person in charge of the facility is required to notify the National Response Center (NRC) (800-424-8802) in accordance with the requirements of 40 C.F.R. §110, 40 C.F.R. §117, or 40 C.F.R. §302 as soon as he/she has knowledge of the discharge;
  - 2) The operator shall submit within five (5) calendar days of knowledge of the release a written description of the release (including the type and estimate of the amount of material released), the date that such release occurred, and the circumstances leading to the release, and steps to be taken in accordance with Part II.B.17 of this permit to the DEQ.
  - 3) The SWPPP described in Part II.A of this permit shall be modified within fourteen (14) calendar days of knowledge of the release to:
    - a. Provide a description of the release and the circumstances leading to the release; and
    - b. The date of the release;
  - 4) Additionally, the SWPPP shall be reviewed to identify measures to prevent the reoccurrence of such releases and to respond to such releases, and the plan shall be modified where appropriate.
- B. <u>Spills</u>. This permit does not authorize the discharge of hazardous substances or oil resulting from an on-site spill.

#### 23. Attainment of Water Quality Standards.

The operator shall select, install, implement, and maintain control measures at the construction site and construction support activities off site that minimize the discharge of pollutants for which a stream is impaired at the discretion of the Director as necessary to protect water quality. In general, except in situations explained below, the stormwater controls developed, implemented, and updated to be considered stringent enough to ensure that discharges do not cause, have the reasonable potential to cause, or contribute to an excursion above any applicable water quality standard.

At any time after authorization, DEQ may determine that the stormwater discharges may cause, have reasonable potential to cause, or contribute to an excursion above any applicable water quality standard. If such a determination is made, DEQ will require the permittee to:

- A. Develop a supplemental BMP action plan describing SWPPP modifications to address adequately the identified water quality concerns and submit valid and verifiable data and information that are representative of ambient conditions and indicate that the receiving water is attaining water quality standards; or
- B. Cease discharges of pollutants from construction activity and submit an individual permit application.

All written responses required under this part shall include a signed certification consistent with Part II.B.9.

#### 24. <u>Requiring an Individual Permit</u>

The Director may require any person eligible for coverage under the general permit to apply for and obtain an individual permit. In addition, any interested person(s) may submit an application for an individual permit. The Director may consider the issuance of individual permits according to the criteria in 40 C.F.R. §122.28(b)(3).

Coverage of the facility under this general permit is may be terminated by DEQ if the operator fails to submit or respond to the permitting process or requests for information in a timely manner.

Any operator covered under this general permit may request to be excluded from the coverage of this permit by applying for an APC&EC Rule 6 individual permit. The operator shall submit an application for an individual permit with the reasons supporting the application to DEQ. If a final, individual NPDES permit is issued to an operator otherwise subject to this general permit, the operator is required to submit a NOT. Coverage under this general permit will then be terminated no earlier than the effective date of the individual NPDES permit. Otherwise, the applicability of this general permit to the facility remains in full force and effect.

#### PART II STANDARD CONDITIONS

Information in **Part II** is organized as follows:

- Section A: Stormwater Pollution Prevention Plans (SWPPP):
  - 1. Deadlines for Plan Preparation and Compliance
  - 2. Signature, SWPPP, Inspection Reports, and Notice of Coverage (NOC)
  - 3. Keeping SWPPP Current
  - 4. Contents of the Stormwater Pollution Prevention Plan
  - 5. Plan Certification

#### Section B: Standard Permit Conditions:

- 1. Retention of Records
- 2. Duty to Comply
- 3. Penalties for Violations of Permit Conditions
- 4. Continuance of the General Permit
- 5. Need to Halt or Reduce Activity Not a Defense
- 6. Duty to Mitigate
- 7. Duty to Provide Information
- 8. Other Information
- 9. Signatory Requirements
- 10. Certification
- 11. Penalties for Falsification of Reports
- 12. Penalties for Tampering
- 13. Oil and Hazardous Substance Liability
- 14. Property Rights
- 15. Severability
- 16. Transfers
- 17. Proper Operation and Maintenance
- 18. Inspection and Entry
- 19. Permit Actions
- 20. Re-Opener Clause
- 21. Local Requirements
- 22. Applicable Federal, State Requirements

#### SECTION A: STORMWATER POLLUTION PREVENTION PLANS (SWPPP)

The operator shall prepare a SWPPP before permit coverage. The SWPPP shall follow the order outlined in Part II.A.4 & 5 basic format below. This DEO is available through DEO's website https://www.adeq.state.ar.us/water/permits/npdes/stormwater/. Other formats may be used at the discretion of the Director if the format has been approved by DEO prior to use. The operator shall implement the SWPPP as written from initial commencement of construction activity until final stabilization is complete, with changes being made as deemed necessary by the permittee, local, state or federal officials. The plan shall be prepared in accordance with good engineering practices, by qualified personnel and shall:

- Identify potential sources of pollution which may reasonably be expected to affect the quality of stormwater discharges from the construction site and construction support activities off site;
- Identify, describe and ensure the implementation of BMPs, with emphasis on initial site stabilization, which are to be used to reduce pollutants in stormwater discharges from the construction site and construction support activities off site;
- Be site specific to what is taking place on a particular construction site;
- Ensure compliance with the terms and conditions of this permit; and
- Identify the responsible party for on-site SWPPP implementation.

#### 1. Deadlines for Plan Preparation and Compliance.

#### A. Automatic Coverage Sites.

The plan shall be completed prior to obtaining permit coverage and commencement of construction activities and updated as appropriate. Submittal of the NOI, permit fee and SWPPP is not required. All conditions set forth in Part II.A must be followed, and the NOC must be posted at the site prior to commencing construction activities. In addition, a copy of the SWPPP must be available at the construction site in accordance with Part II.A.2.B and D prior to commencing construction.

#### B. Large Construction Sites.

The plan shall be completed and submitted for review, along with an NOI and initial permit fee ten (10) business days prior to the commencement of construction activities. Submittals of updates to the plan during the construction process are required in accordance with Part I.B.6.C or if requested by the Director.

#### C. Existing Permittees.

Existing permittees that were permitted prior to the issuance of this renewal permit are required to update their plan as appropriate to come into compliance with the requirements contained in Part II.A.4 by the effective date of this permit.

#### 2. Signature, SWPPP, Inspection Reports and Notice of Coverage (NOC).

- A. The SWPPP and inspection reports shall be signed by the operator (or cognizant official) in accordance with Part II.B.9 and be retained at the construction site during normal business hours (8:00 A.M. 5:00 P.M.). The inspections frequency shall be conducted in accordance with Part II.A.4.N.1.
- B. The operator shall make SWPPP and inspection reports available, upon request, to the Director, the EPA, or a State or local agency reviewing sediment and erosion plans, grading plans, or stormwater management plans, or, in the case of a stormwater discharge associated with construction activity which discharges through a municipal separate storm sewer system with an NPDES permit, to the municipal operator of the system.

- C. The Director, or authorized representative, may notify the operator at any time that the plan does not meet one or more of the minimum requirements of this Part. Within seven (7) business days of such notification from the Director (or as otherwise provided by the Director) or authorized representative, the operator shall make the required changes to the plan and submit to the Director a written certification that the requested changes have been made. DEQ may request resubmittal of the SWPPP to confirm that all deficiencies have been adequately addressed. DEQ may also take appropriate enforcement action for the period of time the operator was operating under SWPPP that did not meet the minimum requirements of this permit.
- D. The operator shall post the NOC near the main entrance of the construction site and visible to the public. The NOC shall indicate the location of the SWPPP. If the SWPPP location is changed from the initial location, the NOC shall be updated to reflect the correct location of the SWPPP.
- 3. <u>Keeping SWPPP Current</u>. The operator shall amend the SWPPP within seven (7) business days or whenever there is a change in design, construction, operation, or maintenance at the construction site which has or could have a significant effect on the potential for the discharge of pollutants to the waters of the State that has not been previously addressed in the SWPPP. The SWPPP shall also be modified if a determination has been made through inspections, monitoring (if required), *or* investigation by the operator, local, state, or federal officials that the discharges are causing or contributing to water quality violation or the plan proves to be ineffective in eliminating or significantly minimizing pollutants from sources identified in stormwater discharges from the construction site.
- 4. <u>Contents of the SWPPP</u>. The SWPPP shall include the following items:
  - A. *Site Description.* SWPPP shall provide a description of the following:
    - 1) A description of the nature of the construction activity and its intended use after the NOI is filed (i.e., residential subdivision, shopping mall, etc.);
    - 2) A description of the intended sequence of major activities which disturb soils for major portions of the site (e.g. grubbing, excavation, grading, infrastructure installation, etc.);
    - 3) Estimates of the total area of the site including off-site borrow and fill areas and the total area of the site that is expected to be disturbed by excavation, grading or other activities; and
    - 4) An estimate of the runoff coefficient of the site for pre- and post-construction activities and existing data describing the soil or the quality of any discharge from the site.
  - B. <u>Responsible Parties</u>. The SWPPP shall identify (as soon as this information is known) all parties (i.e., General Contractors, Landscapers, Project Designers, and Inspectors) responsible for particular construction activities and services they provide to the operator to comply with the requirements of the SWPPP for the project site and construction support activities off site, and areas over which each party has control. If these parties change over the life of the permit, or new parties are added, the SWPPP shall be updated to reflect these changes.
  - C. <u>*Receiving Waters*</u>. The SWPPP shall include a clear description of the nearest receiving water(s), or if the discharge is to a MS4, the name of the operator of the municipal system, and the ultimate receiving water(s).
  - D. <u>Documentation of Permit Eligibility Related to the 303(d) list and Total Maximum Daily Loads (TMDL)</u>. The SWPPP shall include information on whether or not the stormwater discharges from the site enter a waterbody that is on the most recent 303(d) list or with an approved TMDL. If the stormwater discharge does enter a waterbody that is on the most recent 303(d) list or with an approved TMDL, then the SWPPP shall address the following items:
    - Identification of the pollutants that the 303(d) list or TMDL addresses, specifically whether the 303(d) list or TMDL addresses sediment or a parameter that addresses sediment (such as total suspended solids, turbidity, or siltation);
    - 2) Identification of whether the operator's discharge is identified, either specifically or generally, on the 303(d) list or

any associated assumptions and allocations identified in the TMDL for the discharge; and

3) Measures taken by the operator to ensure that its discharge of pollutants from the site is consistent with the assumptions and allocations of the TMDL.

If DEQ determines during the review process that the proposed project will be discharging to a receiving water that is on the most recent 303(d) list or with an approved TMDL, then DEQ may notify the applicant to include additional Best Management Practices in the SWPPP.

- E. <u>Documentation of Permit Eligibility Related to Discharges into an ERW, NSW, or ESW</u>. The SWPPP shall include information whether or not the construction site located within a watershed of an ERW, ESW, or NSW. If the construction site is located within a watershed of an ERW, ESW, or NSW, then the SWPPP should consider using additional BMPs for these areas. The practices shall be considered during the progression of site activities and updates to the construction site SWPPP for continued protection of underground water resources.
- F. <u>Documentation of Permit Eligibility related to potential losing stream and/or sensitive aquatic species native to these</u> <u>areas.</u> The SWPPP shall include information whether or not the construction site located within a watershed of a potential losing stream, and/or sensitive aquatic species native to these areas. If the construction site is located within a watershed of a potential losing stream and/or sensitive aquatic species native to these areas, then the SWPPP shall consider using BMPs for losing stream areas. The practices should be considered during the progression of site activities and updates to the facility SWPPP for continued protection of underground water resources.
- G. Attainment of Water Quality Standards After Authorization.
  - The permittee shall select, install, implement, and maintain BMPs at the construction site and at the construction support activities off site that minimize pollutants in the discharge as necessary to meet applicable water quality standards. In general, except in situations explained below, the SWPPP shall be developed, implemented, and updated to be considered as stringent as necessary to ensure that the discharges do not cause, have the reasonable potential to cause, or contribute to an excursion above any applicable water quality standard.
  - 2) At any time after authorization, DEQ may determine that the stormwater discharges may cause, have reasonable potential to cause, or contribute to an excursion above any applicable water quality standard. If such a determination is made, DEQ will require the permittee to:
    - a. Develop a supplemental BMP action plan describing SWPPP modifications to adequately address the identified water quality concerns and submit valid and verifiable data and information that are representative of ambient conditions and indicate that the receiving water is attaining water quality standards; or
    - b. Cease discharges of pollutants from construction activity and submit an individual permit application.
  - 3) All written responses required under this part shall include a signed certification (Part II.B.9).
- H. <u>Site Map</u>. The SWPPP shall contain a legible site map (or multiple maps, if necessary) complete to scale, showing the entire site, that identifies, at a minimum, the following:
  - 1) Pre-construction topographic view;
  - 2) Direction of stormwater flow (i.e., use arrows to show which direction stormwater will flow) and approximate slopes anticipated after grading activities;
  - 3) Delineate on the site map areas of soil disturbance and areas that will not be disturbed with regards to the construction activities and construction support activities off site under the coverage of this permit;
  - 4) Location of major structural and nonstructural controls identified in the plan;
  - 5) Location of main construction entrance and exit;

- 6) Location where stabilization practices are expected to occur;
- 7) Locations of all construction support activities off-site (i.e. materials, waste, borrow area, or equipment storage areas);
- 8) Location of areas used for concrete wash-out;
- 9) Location of all waters of the State with associated natural buffer boundary lines. Identify floodplain and floodway boundaries, if available;
- 10) Locations where stormwater is discharged to waters of the State or a municipal separate storm sewer system if applicable,
- 11) Locations where stormwater is discharged off-site (shall be continuously updated);
- 12) Areas where final stabilization has been accomplished and no further construction phase permit requirements apply;
- 13) A legend that clearly specifies any erosion and sediment control measure symbols/labels used in the site map and/or detail sheet; and
- 14) Locations of any storm drain inlets on the site and in the immediate vicinity of the site.
- I. <u>Stormwater Controls</u>. Each plan shall include a description of appropriate controls and measures that will be installed and implemented at the construction site. The plan shall clearly describe each construction activity identified in the project description control measures associated with the construction activity and the schedule during the construction process that the measures will be implemented. Perimeter controls for the site shall be installed after the clearing and grubbing necessary for installation of the measure, but before the clearing and grubbing for the remaining portions of the site. Perimeter controls shall be actively maintained until final stabilization of those portions of the site upward of the perimeter control. Temporary controls shall be removed and properly disposed of after final stabilization. The description and implementation of controls shall address the following minimum components:
  - 1) <u>Initial Site Stabilization, Erosion, and Sediment Controls and Best Management Practices</u>. Design, install, implement, and maintain effective erosion and sediment controls to minimize the discharge of pollutants. At a minimum the following controls and BMPs shall be designed, installed, implemented, and maintained. Therefore, the SWPPP shall address, at a minimum, the following:
    - a. For larger common plans of development or sale, only streets, drainage, utility areas, areas needed for initial construction of streets (e.g., borrow pits, parking areas, etc.) and areas needed for stormwater structures may be disturbed initially. Upon stabilization of the initial areas, additional areas may be disturbed.
    - b. The construction-phase erosion (such as site stabilization) and sediment controls (such as check dams) shall be designed to retain sediment on-site to the extent practicable.
    - c. All control measures shall be properly selected, installed, and maintained in accordance with the manufacturer's specifications, good engineering, and construction practices. If periodic inspections or other information indicates a control has been used inappropriately or incorrectly, the permittee shall replace or modify the control for site situations.
    - d. If sediment escapes the construction site, off site accumulations of sediment shall be removed before the next business day to minimize off-site impacts (e.g., to prevent fugitive sediment in a street could be washed into storm sewers by the next rain or pose a safety hazard to users of public streets). This permit does not give the authority to trespass onto other property; therefore this condition should be carried out along with the permission of neighboring land owners to remove sediment.
    - e. Sediment shall be removed from sediment traps (if used, please specify what type) or sedimentation ponds when design capacity has been reduced by 50%.
    - f. Litter, construction debris, and construction chemicals exposed to precipitation and to stormwater shall be prevented from becoming a pollutant source for stormwater discharges (e.g., screening outfalls picked up daily).
    - g. Construction support activities off site (i.e. material storage areas, overburden and stockpiles of dirt, borrow areas, etc.) used solely by the permitted project are considered a part of the project and shall be addressed in the SWPPP.

- 2) <u>Stabilization practices</u>. The SWPPP shall include, at a minimum, the following information:
  - a. Description and Schedule: A description of initial, interim, and permanent stabilization practices, including site-specific scheduling of the implementation of the practices. Site plans shall ensure that existing vegetation is preserved where attainable and that disturbed areas are stabilized. Stabilization practices may include, but not limited to: mulching, temporary seeding, permanent seeding, geotextiles, sod stabilization, natural buffer strips, protection of trees, and preservation of mature vegetation and other appropriate measures.
  - b. Description of natural buffer areas: DEQ requires that a natural buffer zone be established between the top of stream bank and the disturbed area. The SWPPP shall contain a description of how the site will maintain natural buffer zones. For construction projects where clearing and grading activities will occur, SWPPP shall provide at least twenty-five (25) feet of natural buffer zone from any named or unnamed streams, creeks, rivers, lakes or other water bodies. The plan shall also provide at least fifty (50) feet of natural buffer zone from established TMDL waterbodies, waterbodies listed on the 303(d) list, an ERW, ESW, NSW, or other uses at the discretion of the Director. If the site will be disturbed within the recommended buffer zone, then the buffer zone area shall be stabilized as soon as possible. Exceptions from this requirement for areas such as water crossings, limited water access, and reasons for the buffer zone encroachment. Additionally, this requirement is not intended to interfere with any other ordinance, rule or regulation, statute or other provision of law. Please note that above-grade clearing that does not disturb the soil in the buffer zone area does not have to comply with buffer zone requirements.
  - c. Records of Stabilization: A record of the dates when grading activities occur, when construction activities temporarily or permanently cease on a portion of the site, and when stabilization measures are initiated shall be included in the plan.
  - d. Deadlines for Stabilization After Construction Activity Temporarily Ceases: Stabilization measures shall be initiated as soon as practicable in portions of the site where construction activities have temporarily ceased, but in no case more than fourteen (14) calendar days after the construction activity in that portion of the site has temporarily ceased, except:
    - (1) Where the initiation of stabilization measures by the fourteenth (14<sup>th</sup>) calendar day after construction activity temporarily ceases is precluded by snow cover, stabilization measures shall be initiated as soon as practicable.
    - (2) In arid, semiarid, and drought-stricken areas where initiating vegetative stabilization measures immediately is infeasible, alternative stabilization measures shall be employed as specified by the permitting authority.
  - e. Deadline for Stabilization After Construction Activity Permanently Ceases: Stabilization measures shall be initiated immediately in portions of the site where construction activities have permanently ceased, except:
    - (1) Where the initiation of stabilization measures immediately after construction activity permanently ceases is precluded by snow cover, stabilization measures shall be initiated as soon as practicable.
    - (2) In arid, semiarid, and drought-stricken areas where initiating vegetative stabilization measures immediately is infeasible, alternative stabilization measures shall be employed as specified by the permitting authority.
- 3) <u>Structural Practices</u>. A description of structural practices to divert flows from exposed soils, store flows, or otherwise limit runoff and the discharge of pollutants from exposed areas of the site to the degree attainable. Structural practices should be placed on upland soils to the degree attainable. The installation of these devices may

be subject to Section 404 of the Clean Water Act. Such practices may include but are not limited to:

- silt fences (installed and maintained);
- earthen dikes to prevent run-on;
- drainage swales to prevent run-on;
- check dams;
- subsurface drains;
- pipe slope drains;
- storm drain inlet protection;
- rock outlet protection;
- sediment traps;
- reinforced soil retaining systems;
- gabions;
- temporary or permanent sediment basins.

A combination of erosion and sediment control measures is encouraged to achieve maximum pollutant removal. Adequate spillway cross-sectional area and re-enforcement shall be provided for check dams, sediment traps, and sediment basins.

- a. Sediment Basins:
  - (1) For common drainage locations that serve an area with ten (10) or more acres (including run-on from other areas) draining to a common point, a temporary or permanent sediment basin that provides storage based on either the smaller of 3600 cubic feet per acre, or a size based on the runoff volume of a 10 year, 24 hour storm, shall be provided where attainable (so as not to adversely impact water quality) until final stabilization of the site. In determining whether installing a sediment basin is attainable, the operator may consider factors such as site soils, slope, available area on site, etc. Proper hydraulic design of the outlet is critical to achieving the desired performance of the basin. The outlet should be designed to drain the basin within twenty-four (24) to seventy-two (72) hours. (A rule of thumb is one square foot per acre for a spillway design.) The 24-hour limit is specified to provide adequate settling time; the seventy-two (72) hour limit is specified to mitigate vector control concerns. If a pipe outlet design is chosen for the outfall, then an emergency spillway is required. If "non-attainability" is claimed, then an explanation of nonattainability shall be included in the SWPPP. Where a sediment basin is not attainable, smaller sediment basins or sediment traps shall be used. Where a sediment basin is un-attainable, natural buffer strips or other suitable controls which are effective are required for all side slopes and down slope boundaries of the construction area. The plans for removal or final usage of the sediment basin shall be included with the description of the basin in the SWPPP.
  - (2) For drainage locations serving an area less than ten (10) acres, sediment traps, silt fences, or equivalent sediment controls are required for all side slope and down slope boundaries of the construction area unless a sediment basin providing storage based on either the smaller of 3600 cubic feet per acre, or a size based on the run off volume of a 10 year, 24 hour storm is provided. The outlet should be designed to drain the basin within twenty-four (24) to seventy-two (72) hours. (A rule of thumb is one square foot per acre for a spillway design.) The 24-hour limit is specified to provide adequate settling time; the seventy-two (72) hour limit is specified to mitigate vector control concerns. If a pipe outlet design is chosen for the outfall, then an emergency spillway is required. However, in order to protect the waters of the State, the Director, at their discretion, may require a sediment basin for any drainage areas draining to a common point.
- b. Velocity Dissipation Devices:

Velocity dissipation devices shall be placed at discharge locations, within concentrated flow areas serving two

or more acres, and along the length of any outfall channel to provide a non-erosive flow velocity from the structure to a water course so that the natural physical and biological characteristics and functions are maintained and protected (i.e., no significant changes in the hydrological regime of the receiving water). Please note that the use of hay-bales is not recommended in areas of concentrated flow.

### J. Other Controls.

- 1) No solid materials identified in Part I.B.13.D shall be discharged to waters of the State or offsite.
- 2) Off-site vehicle tracking of sediments and the generation of dust shall be minimized through the use of a stabilized construction entrance and exit or vehicle tire washing.
- 3) For lots that are less than one (1) acre in size an alternative method may be used in addition to a stabilized construction entrance. An example of an alternative method could be daily street sweeping. This could allow for the shortening of the construction entrance.
- 4) The plan shall ensure and demonstrate compliance with applicable State or local waste disposal, temporary and permanent sanitary sewer or septic system regulations.
- 5) No liquid concrete waste shall be discharged to waters of the State. Appropriate controls to prevent the discharge of concrete washout waters shall be implemented if concrete washout will occur on-site.
- 6) No contaminants from fuel storage areas, hazardous waste storage and truck wash areas shall be discharged to waters of the State or offsite. Methods for protecting these areas shall be identified and implemented. These areas shall not be located near a waterbody, if there is a water body on or near the project.
- K. <u>Non-stormwater discharges</u>. Sources of non-stormwater listed in Part I.B.10 of this permit that are combined with stormwater discharges associated with construction activity shall be identified in the plan. This list shall be site specific non-stormwater discharges.
- L. <u>Post-Construction Stormwater Management</u>. The operator is required to provide a description of measures that will be installed during the construction process to control pollutants in stormwater discharges that will occur after construction operations have been completed. Structural measures shall be placed on upland soils to the degree attainable. The installation of these devices may be subject to Section 404 (Corps of Engineers) of the Clean Water Act. This permit only addresses the installation of stormwater management measures, and not the ultimate operation and maintenance of such structures after the construction activities have been completed and the site has undergone final stabilization. However, post-construction stormwater BMPs that discharge pollutants from a point source once construction is completed may need authorization under a separate DEQ NPDES permit. Such practices may include but are not limited to:
  - infiltration of runoff onsite;
  - flow attenuation by use of open vegetated swales and natural depressions;
  - stormwater retention structures;
  - stormwater detention structures (including wet ponds);
  - sequential systems, which combine several practices.

A goal of at least eighty percent 80 % removal of total suspended solids from these flows which exceed predevelopment levels should be used in designing and installing stormwater management controls (where practicable). Where this goal is not met, the operator shall provide justification for rejecting each practice listed above based on site conditions.

- M. <u>Applicable State or Local Programs</u>. The SWPPP shall be updated as necessary to reflect any revisions to applicable federal, state, or local requirements that affect the stormwater controls implemented at the site.
- N. <u>Inspections</u>. Inspections shall be conducted by qualified personnel (provided by the operator). Inspections shall include all areas of the site disturbed by construction activity and construction support activities located off site that are exposed to precipitation and to stormwater. Inspectors shall look for evidence of, or the potential for, pollutants entering

the stormwater conveyance system. All stormwater control measures shall be observed to ensure proper installation, operation, and maintenance. Discharge locations shall be inspected to determine whether all stormwater control measures are effective in preventing significant impacts to waters of the State or offsite, where accessible. Where discharge locations are inaccessible, nearby downstream locations shall be inspected to the extent that such inspections are practicable. Locations where vehicles enter or exit the site shall be inspected for evidence of off-site sediment tracking. Inspections may not be required if the remaining lot(s) within a larger common plan of development or sale disturb less than one acre of land In addition, inspections may not be required on a completed section of a linear project if final stabilization has been completed for that section. Stabilized areas of the project shall be indicated in the SWPPP and show what date they were stabilized. The operator shall ensure that no sediment will leave the lot(s) that are stabilized. These lots shall be identified within the SWPPP and show what date they were stabilized. If the operator is unable to ensure this, then inspections shall continue.

- 1) <u>Inspection Frequency</u>. Inspections shall be conducted in accordance with one of the following schedules listed below. The schedule **must be specified** in the SWPPP.
  - a. At least once every seven (7) calendar days, or
  - b. At least once every fourteen (14) calendar days and within twenty-four (24) hours of the end of a storm event of 0.25 inches or greater (a rain gauge must be maintained on-site).
- 2) <u>Inspection Form</u>. The DEQ inspection form should be used for all inspections. The inspection form shall include all stormwater controls that are being used on site as well as at construction support activities off site. The form is available on DEQ's website <u>www.adeq.state.ar.us</u>. If a different form is used, it shall at a minimum contain the following information:
  - a. Inspector name and title;
  - b. Date of Inspection;
  - c. Amount of rainfall and days since last rain event (only applicable to Part II.A.4.N.1.b);
  - d. Approximate beginning and duration of the storm event;
  - e. Description of any discharges during inspection;
  - f. Locations of discharges of sediment/other pollutants;
  - g. Locations of BMPs in need of maintenance or where maintenance was performed;
  - h. If the BMPs are in working order and if maintenance is required (including when scheduled and completed);
  - i. Locations that are in need of additional controls;
  - j. Location and dates when major construction activities begin, occur or cease;
  - k. Signature of qualified signatory official, in accordance with Part II.B.9.

Additional information may be added to the inspection report at the permittee's discretion.

- 3) <u>Inspection Records</u>. Each report shall be retained as part of the SWPPP for at least three (3) years from the date the site is finally stabilized. Each report shall be signed and have a certification statement in accordance with Parts II.B.9 and 10 of this permit.
- 4) <u>Winter Conditions</u>. Inspections will not be required at construction sites nor the construction support activities located off site where snow cover exists over the entire site for an extended period, and melting conditions do not exist. If there is any runoff from the site at any time during snow cover, melting conditions are considered to be existent at the site and this inspection waiver does not apply. Regular inspections, as required by this permit, are required at all other times as specified in this permit. If winter conditions prevent compliance with the permit, documentation of the beginning and ending date of winter conditions shall be included in the SWPPP.
- 5) <u>Adverse Weather Conditions</u>. Adverse conditions are those that are dangerous or create inaccessibility for personnel, such as local flooding, high winds, or electrical storms, or situations that otherwise make inspections

impractical, such as extended frozen conditions. When adverse weather conditions prevent the inspection of the site, an inspection shall be completed as soon as is safe and feasible. If adverse weather conditions prevent compliance with the permit, documentation of the beginning and ending date of adverse weather conditions shall be included in the SWPPP.

- O. <u>Maintenance</u>. A description of procedures to maintain vegetation, erosion and sediment control measures and other protective measures in good, effective operating condition shall be outlined in the plan. Any repairs that are needed based on an inspection shall be completed, when practicable, before the next storm event, but not to exceed a period of three (3) business days of discovery, or as otherwise directed by state or local officials. However, if conditions do not permit large equipment to be used, a longer time frame is allowed if the condition is thoroughly documented on the inspection form. Maintenance for manufactured controls shall be done at a minimum of the manufacturer's specifications. Maintenance for non-manufactured controls, i.e. check dams and sediment traps, shall be done when 50% of treatment capacity remains.
- P. <u>Employee Training</u>. The permittee/operator is responsible for training personnel, who are responsible for implementing activities identified in the SWPPP, on the components and requirements of the SWPPP and the requirements of the general permit. This includes contractors and subcontractors. Training shall be given by a knowledgeable and qualified trainer. The SWPPP shall identify periodic dates for such training for all personnel and records of training shall be maintained with the SWPPP. Training records that are maintained electronically (i.e. database, etc.) do not need to be maintained with the SWPPP, but shall be accessible upon request. Formal training classes given by Universities or other third-party organizations are not required but recommended for qualified trainers; the permittee is responsible for the content of the training being adequate for personnel to implement the requirements of the permit.
- 5. <u>Plan Certification</u>. The SWPPP Certification shall be signed by either the operator or the cognizant official identified on the NOI. All documents required by the permit and other information requested by the Director shall be signed by operator or by a <u>duly authorized</u> representative of the operator (Please see Part II.B.10 below for certification).

## SECTION B: STANDARD PERMIT CONDITIONS

### 1. <u>Retention of Records</u>.

- A. The operator shall retain records of all Stormwater Pollution Prevention Plans, all inspection reports required by this permit, and records of all data used to complete the NOI to be covered by this permit for a period of at least three (3) years from the date the NOT letter is signed by DEQ. This period may be extended by request of the Director at any time.
- B. The operator shall retain a signed copy of the SWPPP and inspection reports required by this permit at the construction site from the date of project initiation to the date of final stabilization.
- 2. <u>Duty to Comply</u>. The operator shall comply with all conditions of this permit. Any permit noncompliance constitutes a violation of the federal Clean Water Act and the Arkansas Water and Air Pollution Control Act and is grounds for: enforcement action; permit termination, revocation and re-issuance, or modification; or denial of a permit renewal application.
- 3. <u>Penalties for Violations of Permit Conditions</u>. The Arkansas Water and Air Pollution Control Act (Ark. Code Ann. 8-4-101 et seq.) provides that any person who violates any provisions of a permit issued under the Act shall be guilty of a misdemeanor and upon conviction thereof shall be subject to imprisonment for not more than one (1) year, or a criminal penalty of not more than twenty five thousand dollars (\$25,000) or by both such fine and imprisonment for each day of such violation. Any person who violates any provision of a permit issued under the Act may also be subject to civil penalty in such amount as the court shall find appropriate, not to exceed ten thousand dollars (\$10,000) for each day of such violation. The fact that any such violation may constitute a misdemeanor shall not be a bar to the maintenance of such civil action. Any person that purposely, knowingly, or recklessly causes pollution of the water of the state in a manner not otherwise permitted by law and thereby places another person in imminent danger of death or serious bodily injury shall be guilty of a felony and shall be subject to imprisonment, a fine not more than two hundred fifty thousand dollars (\$250,000), or both such fine and imprisonment.
- 4. <u>Continuance of the General Permit</u>. Permittees wishing to continue coverage under this general permit shall submit a Renewal NOI (see Part I.B.4 for where to submit documentation) up to 180 days prior to the expiration date, but no later than thirty (30) days prior to the expiration date. No additional fee is required to be submitted along with the Renewal NOI.

An expired general permit continues in force and effect until a new general permit is issued. If this permit is not re-issued or replaced prior to the expiration date, it will be administratively continued in accordance with Ark. Code Ann. § 8-4-203(m) and remain in force and effect. If a permittee was granted permit coverage prior to the expiration date, the permittee will remain covered by the continued permit until the earliest of:

- A. The effective date of the re-issuance or replacement of this permit and a timely submittal of a renewal NOI by the operator; or
- B. The operator's submittal and DEQ approval of a NOT; or
- C. Issuance and effectiveness of an individual permit for the project's discharges and completion of item B of this section (see Part I.B.24); or
- D. A formal permit decision by DEQ to not re-issue this general permit, at which time operators must seek coverage under an alternative permit (see Part I.B.24).

Small site operators are responsible for ensuring that the site is in compliance with any changes or updates of this general permit by reviewing DEQ's website at:

https://www.adeq.state.ar.us/water/permits/npdes/stormwater/

- 5. <u>Need to Halt or Reduce Activity Not a Defense</u>. It shall not be a defense for an operator in an enforcement action that it would have been necessary to halt or reduce the permitted activity in order to maintain compliance with the conditions of this permit.
- 6. <u>Duty to Mitigate</u>. The operator shall take all reasonable steps to minimize or prevent any discharge or sludge use or disposal in violation of this permit which has reasonable likelihood of adversely affecting human health or the environment.
- 7. <u>Duty to Provide Information</u>. The operator shall furnish to the Director, an authorized representative of the Director, the EPA, a State or local agency reviewing sediment and erosion plans, grading plans, or stormwater management plans, or in the case of a stormwater discharge associated with industrial activity which discharges through a MS4 with an NPDES permit, to the municipal operator of the system, within a reasonable time, any information which is requested to determine compliance with this permit.
- 8. <u>Other Information</u>. When the operator becomes aware that he or she failed to submit any relevant facts or submitted incorrect information in the NOI or in any other report to the Director, he or she shall promptly submit such facts or information.
- 9. <u>Signatory Requirements</u>. All NOIs, reports, or information submitted to the Director shall be signed and certified by the operator.
  - A. All NOI shall be signed as follows:
    - 1) <u>For a corporation</u>: by a responsible corporate officer. For purposes of this section, a responsible corporate officer means:
      - a. A president, treasurer, or vice-president of the corporation in charge of a principal business function, or any other person who performs similar policy or decision-making functions for the corporation; or
      - b. The manager of one or more manufacturing, production, or operating facilities, provided, the manager is authorized to make management decisions which govern the operation of the regulated facility including having the explicit or implicit duty of making major capital investment recommendations, and initiating and directing other comprehensive measures to ensure long term environmental compliance with environmental laws and regulations; the manager can ensure that the necessary systems are established or actions taken to gather complete and accurate information for permit application requirements; and where authority to sign documents has been assigned or delegated to the manager in accordance with corporate procedures.
    - 2) For a partnership or sole proprietorship: by a general partner or the proprietor, respectively;
    - 3) <u>For a municipality, State, Federal or other public agency</u>: by either a principal executive or ranking elected official. For purposes of this section, a principal executive officer of a Federal agency includes:
      - a. The chief executive officer of the agency; or
      - b. A senior executive officer having responsibility for the overall operations of a principal geographic unit of the agency.
  - B. All reports required by the permit and other information requested by the Director shall be signed by a person described

above or by a <u>duly authorized</u> representative of that person. A person is a duly authorized representative only if:

- 1) The authorization is made in writing by a person described above and submitted to the Director;
- 2) The authorization specifies either an individual or a person having responsibility for the overall operation of the regulated facility or activity, such as the position of plant manager, operator of a well or a well field, superintendent, or position of equivalent responsibility, or position of equivalent responsibility for environmental matters for the company (A duly authorized representative may thus be either a named individual or any individual occupying a named position); and
- 3) <u>Changes to authorization</u>. If an authorization under this Part is no longer accurate because a different individual or position has responsibility for the overall operation of the facility, a new authorization satisfying the above requirements shall be submitted to the Director prior to or together with any reports, information, or applications to be signed by an authorized representative.
- 10. <u>Certification</u>. Any person signing a document under this section shall make the following certification:

"I certify under penalty of law that this document and all attachments such as Inspection Form were prepared under my direction or supervision in accordance with a system designed to ensure that qualified personnel properly gather and evaluate the information submitted. Based on my inquiry of the person or persons who manage the system, or those persons directly responsible for gathering the information, the information submitted is, to the best of my knowledge and belief, true, accurate, and complete. I am aware that there are significant penalties for submitting false information, including the possibility of fine and imprisonment for knowing violations."

Note: For this permit only, "this document" refers to the Stormwater Pollution Prevention Plan, "attachments" refers to the site map and inspection forms, and "system" is referencing the project site.

- 11. <u>Penalties for Falsification of Reports</u>. The Arkansas Water and Air Pollution Control Act provides that any person who knowingly makes any false statement, representation, or certification in any application, record, report, plan or other document filed or required to be maintained under this permit shall be subject to civil penalties specified in Part II.B.3 of this permit and/or criminal penalties under the authority of the Arkansas Water and Air Pollution Control Act (Ark. Code Ann. 8-4-101 et seq.).
- 12. <u>Penalties for Tampering</u>. The Arkansas Water and Air Pollution Control act provides that any person who falsifies, tampers with, or knowingly renders inaccurate any monitoring device or method required to be maintained under the Act shall be guilty of a misdemeanor and upon conviction thereof shall be subject to imprisonment for not more than one (1) year or a fine of not more than twenty five thousand dollars (\$25,000) or by both such fine and imprisonment.
- 13. <u>Oil and Hazardous Substance Liability</u>. Nothing in this permit shall be construed to preclude the institution of any legal action or relieve the operator from any responsibilities, liabilities, or penalties to which the operator is or may be subject under Section 311 of the Clean Water Act or Section 106 of the Comprehensive Environmental Response, Compensation, and Liability Act (CERCLA).
- 14. <u>Property Rights</u>. The issuance of this permit does not convey any property rights of any sort or any exclusive privileges, nor does it authorize any injury to private property, any invasion of personal rights, or any infringement of Federal, State, or local laws or regulations.
- **15.** <u>Severability</u>. The provisions of this permit are severable. If any provisions of this permit or the application of any provision of this permit to any circumstance is held invalid, the application of such provisions to other circumstances and the remainder of this permit shall not be affected thereby.

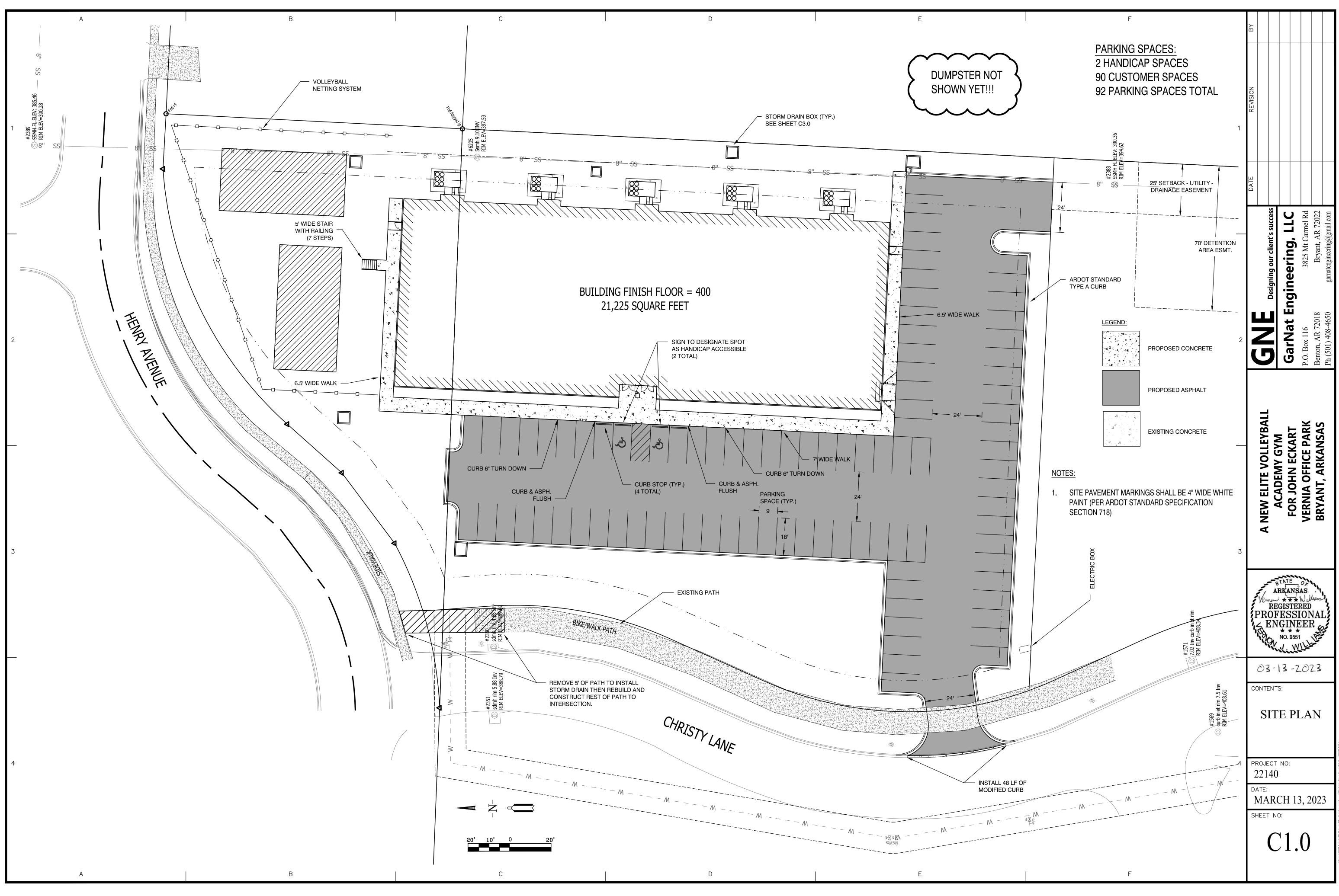
- 16. <u>Transfers</u>. This permit is not transferable to any person except after notice to the Director. A transfer form shall be submitted to DEQ as required by this permit.
- 17. <u>Proper Operation and Maintenance</u>. The operator shall at all times:
  - A. Properly operate and maintain all systems of treatment and control (and related appurtenances) which are installed or used by the operator to achieve compliance with the conditions of this permit. This provision requires the operation of backup or auxiliary facilities or similar systems which are installed by an operator only when the operation is necessary to achieve compliance with the conditions of the permit.
  - B. Provide an adequate operating staff which is duly qualified to carry out operation, inspection, maintenance, and testing functions required to ensure compliance with the conditions of this permit.
- **18.** <u>Inspection and Entry</u>. The operator shall allow the Director, the EPA, or an authorized representative, or, in the case of a construction site which discharges to a municipal separate storm sewer, an authorized representative of the municipal operator of the separate sewer system receiving the discharge, upon the presentation of credentials and other documents as may be required by law, to:
  - A. Enter upon the operator's premises where a regulated facility or activity is located or conducted, or where records shall be kept under the conditions of this permit;
  - B. Have access to and copy, at reasonable times, any records that shall be kept under the conditions of this permit;
  - C. Inspect at reasonable times any facilities or equipment, including monitoring and control equipment and practices or operations regulated or required by the permit;
  - D. Sample or monitor at reasonable times, for the purposes of assuring permit compliance or as otherwise authorized by the CWA, any substances or parameters at any location on the permitted property.
- **19.** <u>**Permit Actions.**</u> This permit may be modified, revoked and reissued, or terminated for any cause including, but not limited to, the following;
  - A. Violation of any terms or conditions of this permit;
  - B. Obtaining this permit by misrepresentation or failure to fully disclose all relevant facts;
  - C. A change in any conditions that requires either a temporary or permanent reduction or elimination of the authorized discharge;
  - D. A determination that the permitted activity endangers human health or the environment and can only be regulated to acceptable levels by permit modification or termination; or
  - E. Failure of the operator to comply with the provisions of DEQ Rule 9 (Fee Rule). Failure to promptly remit all required fees shall be grounds for the Director to initiate action to terminate this permit under the provisions of 40 C.F.R. §122.64 and §124.5(d), as adopted by reference in DEQ Rule 6, and the provisions of DEQ Rule 8.

### 20. <u>Re-Opener Clause</u>.

- A. If there is evidence indicating potential or realized impacts on water quality due to any stormwater discharge associated with industrial activity covered by this permit, the operator of such discharge may be required to obtain an individual permit or an alternative general permit in accordance with Part I.B.24 of this permit, or the permit may be modified to include different limitations and/or requirements.
- B. Permit modification or revocation will be conducted in accordance with the provisions of 40 C.F.R. §122.62, §122.63, §122.64 and §124.5, as adopted by reference in DEQ Rule 6.
- 21. <u>Local Requirements</u>. All dischargers shall comply with the lawful requirements of municipalities, counties, drainage districts, and other local agencies regarding any discharges of stormwater to storm drain systems or other water sources under their jurisdiction, including applicable requirements in municipal stormwater management programs developed to

comply with the DEQ permits. Dischargers shall comply with local stormwater management requirements, policies, or guidelines including erosion and sediment control.

22. <u>Applicable Federal, State, or local Requirements</u>. Permittees are responsible for compliance with all applicable terms and conditions of this permit. Receipt of this permit does not relieve any operator of the responsibility to comply with any other applicable federal, state or local statute, ordinance policy, or regulation. Nothing in this permit shall be construed to preclude the institution of any legal action or enforcement actions or relieve the permittee from any responsibilities, liabilities, or penalties established pursuant to any applicable local state, or federal law or regulation.



3825 Mt Carmel Rd. Bryant, AR 72022

# **GarNat Engineering, LLC**

P.O. Box 116 Benton, AR 72018

March 8, 2023

Mr. Truett Smith Bryant Planning Coordinator/Planning Commission Secretary 210 SW 3<sup>rd</sup> Street Bryant, AR 72022

Re: Large Scale Development Commercial Building – A New Elite Voleyball

Dear Mr. Smith:

Please accept this letter and following list of enclosures to serve as my application for approval of the referenced large scale development. It is my desire that this matter be included on the agenda for your May 2023 City of Bryant Planning Commission Meeting.

#### List of Enclosures

- 2 Full Set Plans
- Affidavit
- 8 copies of Site Plan
- Drainage Study
- Bryant Large Development Checklist
- ADA/ABA Form


If you have questions or need any additional information, please do not hesitate to contact me.

Sincerely, GarNat Engineering, LLC

Vernon home

Vernon J. Williams, P.E., President





OWNER OF RECORD: SOURCE OF TITLE: 2022-28534, 2023-00543 KALRU 766 INC 14301 ARCH STREET LR, AR.

NAME OF SUBDIVIDER: KALRU 186 INC 14301 ARCH STREET LR, AR.

CURRENT ZONING: CI

WE, THE UNDERSIGNED, OWNERS OF THE REAL ESTATE SHOWN AND DESCRIBED HEREIN DO HEREBY CERTIFY THAT WE HAVE LAID OFF, PLATTED AND SUBDIVIDED, AND DO HEREBY LAY OFF, PLAT AND SUBDIVIDE SAID REAL ESTATE IN ACCORDANCE WITH THE PLAT. CERTIFICATE OF OWNER

DATE OF EXECUTION KALRU 766 INC

CERTIFICATE OF SURVEYING ACCURACY:

I, KERRY D. LANE, HEREBY CERTIFY THAT THIS PROPOSED PLAT CORRECTLY PRESENTS A SURVEY COMPLETED BY ME, OR UNDER MY SUPERVISION ON MARCH 16, 2023; THAT THE BOUNDARY LINE SHOWN HEREON CORRESPOND WITH THE DESCRIPTION IN THE DEEDS CITED IN THE ABOVE SOURCE OF TITLE; AND THAT ALL MONUMENTS WHICH WERE FOUND OR PLACED ON THE PROPERTY ARE CORRECTLY DESCRIBED AND LOCATED.

DATE 3-29-2023 the or ARKANSAS PROFESSIONAL SURVEYOR NO. 1141,

BĽ:

CERTIFICATE OF FINAL PLAT APPROVAL:

PURSUANT TO THE CITY OF BRYANT SUBDIVISION RULES AND REGULATIONS, THIS DOCUMENT WAS GIVEN APPROVAL BY THE BRYANT PLANNING COMMISSION AT A METTING HELD\_\_\_\_\_\_ 20\_\_\_\_\_. ALL OF THE DOCUMENT IS HEREBY ACCEPTED, AND THIS CERTIFICATE EXECUTED UNDER THE AUTHORITY OF SAID RULES AND REGULATIONS.

DATE OF EXECUTION

BRYANT PLANNING COMMISSION

CERTIFICATE OF RECORDING

IN PLAT BOOK

THIS DOCUMENT, NUMBER. PAGE\_ FILED FOR RECORD

20

CLERK

SURVEY DESCRIPTION. THAT PORTION OF THE NORTHEAST QUARTER OF THE SOUTHEAST QUARTER, SECTION 20, T-I-5, R-I4-W, SALINE COUNTY, ARKANSAS, MORE PARTICULARLY DESCRIBED AS FOLLOWS: COMMENCING AT THE NORTHEAST CORNER OF SAID NEI/4 OF SEI/4, RUN THENCE SOUTH 02°34'54" WEST, A DISTANCE OF 175.94 FEET TO THE POINT OF BEGINNING; THENCE SOUTH 02°34'54" WEST, ALONG THE EAST LINE THEREOF A DISTANCE OF 210.82 FEET; THENCE NORTH 88°32'52" WEST, A DISTANCE OF 417.42 FEET; THENCE NORTH 02°34' 55" EAST, A DISTANCE OF 210.82 FEET; THENCE SOUTH 88°32'52" EAST, A DISTANCE SOUTH 02°34'54 WEST, A DISTANCE OF 417.42 FEET; THENCE NORTH 02°34' 55" EAST, A DISTANCE OF 210.82 FEET; THENCE SOUTH 88°32'52" EAST, A DISTANCE OF 417.42 FEET TO THE POINT OF BEGINNING, CONTAINING 2.02 ACRES, MORE OR LESS.

UNLESS SPECIFICALLY STATED OR SHOWN, THIS BOUNDARY SURVEY IS MADE SUBJECT TO AND DOES NOT DELINEATE; BUILDING SETBACK LINES, ZONING REGULATIONS, RESTRICTIONS, OR OTHER ITENS WHICH MAY AFFECT DEVELOPMENT. NO STATEMENT IS MADE CONCERNING SUBSURFACE CONDITIONS, OR THE EXISTANCE OF UNDERGOUND OR OVERHEAD CONTAINERS OR FACILITIES, UNLESS SPECIFICALLY SHOWN, WHICH MAY AFFECT THE USE OR DEVELOPMENT OF THE TRACT. TRACT MAY BE SUBJECT TO EASEMENTS, RESTRICTIVE COVENANTS, SUBDIVISION RESTRICTIONS, AND PLANING AND ZONING REGULATIONS OF RECORD, IF ANY, AND IS SUBJECT TO SUCH FACTS WHICH A CURRENT TITLE SEARCH MAY DISCLOSE. I HEREBY CERTIFY THAT THE ABOVE PLAT REPRESENTS A BOUNDARY SURVEY PERFORMED BY ME OR UNDER MY SUPERVISION ON THIS DAY.